ORDINARY MEETING OF STRATEGY AND POLICY COMMITTEE AGENDA

Time: 9:30am

Date: Thursday, 22 October 2020

Venue: Ngake (16.09)

Level 16, Tahiwi 113 The Terrace Wellington

MEMBERSHIP

Mayor Foster

Councillor Calvert (Deputy Chair)

Councillor Condie

Councillor Day (Chair)

Councillor Fitzsimons

Councillor Foon

Deputy Mayor Free

Councillor Matthews

Councillor O'Neill

Councillor Pannett

Councillor Paul

Councillor Rush

Councillor Sparrow

Councillor Woolf

Councillor Young

NON-VOTING MEMBERS

Te Rūnanga o Toa Rangatira Incorporated

Port Nicholson Block Settlement Trust

Have your say!

You can make a short presentation to the Councillors at this meeting. Please let us know by noon the working day before the meeting. You can do this either by phoning 04-803-8334, emailing public.participation@wcc.govt.nz or writing to Democracy Services, Wellington City Council, PO Box 2199, Wellington, giving your name, phone number, and the issue you would like to talk about. All Council and committee meetings are livestreamed on our YouTube page. This includes any public participation at the meeting.

Absolutely Positively Wellington City Council
Me Heke Ki Pōneke

AREA OF FOCUS

The role of the Strategy and Policy Committee is to set the broad vision and direction of the city, determine specific outcomes that need to be met to deliver on that vision, and set in place the strategies and policies, bylaws and regulations, and work programmes to achieve those goals.

In determining and shaping the strategies, policies, regulations, and work programme of the Council, the Committee takes a holistic approach to ensure there is strong alignment between the objectives and work programmes of the seven strategic areas covered in the Long-Term Plan (Governance, Environment, Economic Development, Cultural Wellbeing, Social and Recreation, Urban Development and Transport) with particular focus on the priority areas of Council.

The Strategy and Policy Committee works closely with the Annual Plan/Long-Term Plan Committee to achieve its objective.

To read the full delegations of this Committee, please visit wellington.govt.nz/meetings.

Quorum: 8 members



TABLE OF CONTENTS22 OCTOBER 2020

Bus	iness	S	Page No.	
1.	Mee	ting Conduct	5	
	1.1	Karakia	5	
	1.2	Apologies	5	
	1.3	Conflict of Interest Declarations	5	
	1.4	Confirmation of Minutes	5	
	1.5	Items not on the Agenda	5	
	1.6	Public Participation	6	
2.	Peti	tions	7	
	2.1	E-petition: Reduce Motorcycle Theft	7	
3.	Gen	eral Business	13	
	3.1	Sewage Sludge Minimisation	13	
	3.2	Draft Cemeteries Management Plan 2020	29	
4.	Pub	lic Excluded	171	
	4.1	Proposed Land Acquisition	171	

1. Meeting Conduct

1.1 Karakia

The Chairperson will open the meeting with a karakia.

Whakataka te hau ki te uru, Cease oh winds of the west

Whakataka te hau ki te tonga. and of the south

Kia mākinakina ki uta,

Kia mātaratara ki tai.

E hī ake ana te atākura.

Let the bracing breezes flow, over the land and the sea.

Let the red-tipped dawn come

He tio, he huka, he hauhū. with a sharpened edge, a touch of frost,

Tihei Mauri Ora! a promise of a glorious day

At the appropriate time, the following karakia will be read to close the meeting.

Unuhia, unuhia ki te uru tapu nui Draw on, draw on

Kia wātea, kia māmā, te ngākau, te tinana, Draw on the supreme sacredness **te wairua**To clear, to free the heart, the body

I te ara takatū and the spirit of mankind

Koia rā e Rongo, whakairia ake ki runga Oh Rongo, above (symbol of peace)

Kia wātea, kia wātea Let this all be done in unity Āe rā, kua wātea!

1.2 Apologies

The Chairperson invites notice from members of apologies, including apologies for lateness and early departure from the meeting, where leave of absence has not previously been granted.

1.3 Conflict of Interest Declarations

Members are reminded of the need to be vigilant to stand aside from decision making when a conflict arises between their role as a member and any private or other external interest they might have.

1.4 Confirmation of Minutes

The minutes of the meeting held on 21 October 2020 will be put to the Strategy and Policy Committee for confirmation.

1.5 Items not on the Agenda

The Chairperson will give notice of items not on the agenda as follows.

Matters Requiring Urgent Attention as Determined by Resolution of the Strategy and Policy Committee.

The Chairperson shall state to the meeting:

1. The reason why the item is not on the agenda; and

Absolutely Positively Wellington City Council Me Heke Ki Pöneke

2. The reason why discussion of the item cannot be delayed until a subsequent meeting.

The item may be allowed onto the agenda by resolution of the Strategy and Policy Committee.

Minor Matters relating to the General Business of the Strategy and Policy Committee.

The Chairperson shall state to the meeting that the item will be discussed, but no resolution, decision, or recommendation may be made in respect of the item except to refer it to a subsequent meeting of the Strategy and Policy Committee for further discussion.

1.6 Public Participation

A maximum of 60 minutes is set aside for public participation at the commencement of any meeting of the Council or committee that is open to the public. Under Standing Order 31.2 a written, oral or electronic application to address the meeting setting forth the subject, is required to be lodged with the Chief Executive by 12.00 noon of the working day prior to the meeting concerned, and subsequently approved by the Chairperson.

Requests for public participation can be sent by email to public.participation@wcc.govt.nz, by post to Democracy Services, Wellington City Council, PO Box 2199, Wellington, or by phone at 04 803 8334, giving the requester's name, phone number and the issue to be raised.

Absolutely Positively Wellington City Council Me Heke Ki Pöneke

2. Petitions

E-PETITION: REDUCE MOTORCYCLE THEFT

Summary

Primary Petitioner:

Nick Johnstone

Total Signatures:

55

Presented by:

Nick Johnstone

Recommendation

That the Strategy and Policy Committee:

1. Receive the information and thank the petitioner.

Background

- 1. Wellington City Council operates a system of e-petitions whereby people can conveniently and electronically petition the Council on matters related to Council business.
- 2. Nick Johnstone opened an e-petition on the Wellington City Council website on 7 September 2020.
- 3. The e-petition details are as follows:
- 4. Kia ora koutou, I would like the Council to consider options for improving the security of motorbikes parked in the Wellington CBD. One practical option is to install anchor points for locks in high risk parks, which could be done cost effectively by the Council's contractors.
- 5. The background information provided for the e-petition was:
- 6. Motorcycle theft is a serious and common issue in Wellington. It's common to see several motorcycles reported stolen on rider groups each week, usually taken in broad daylight from the CBD. Motorcycles are a low-emissions commuting option that have been shown to reduce congestion. I believe that investing in motorcycle infrastructure is a great way to Get Wellington Moving.
- 7. The e-petition closed on 7 October 2020 with 55 authenticated signatures. The list of authenticated signatures is presented as Attachment 1.

Item 2.1 Page 7

Absolutely Positively **Wellington** City Council Me Heke Ki Pōneke

Officers' response

- 8. Motorcycling matters were raised in the recent consultations on the new parking policy. Primary concerns were seeking more spaces for motorcycle parking and requesting it remain free. Security issues were raised in a handful of submissions.
- 9. Officers do not have any data on the scale or location of this problem. This information will be sought from the Police.
- 10. If the data confirms that there is a significant problem, it would be appropriate to trial low cost solutions at hotspots.
- 11. Depending on the outcome of any trial, it may be appropriate to implement improved security measures when significant changes to parking management are implemented in areas identified as being of concern.

Attachments

Attachment 1. Authenticated Signatures - Reduce Motorcycle Theft J Page 10

Author	Joe Hewitt, Team Leader Transport Strategy
Authoriser	Anna Blomquist, Acting Transport Planning Manager
	Liam Hodgetts, Chief Planning Officer

Page 8 Item 2.1

Absolutely Positively **Wellington** City Council Me Heke Ki Pōneke

SUPPORTING INFORMATION

Engagement and Consultation

No consultation has been undertaken prior to preparing this report.

Treaty of Waitangi considerations

There are no Treaty considerations.

Financial implications

There are currently no significant financial implications. Officers will consider costs and benefits of solutions if data obtained from the Police demonstrates significant problems.

Policy and legislative implications

There are none.

Risks / legal Considerations

There are none.

Climate Change impact and considerations

There are no significant considerations.

Communications Plan

We will thank the petitioner and request data from the Police.

Health and Safety Impact considered

There are none.

Item 2.1 Page 9

Signatory Details

Name	Suburb	City
Jane O'Brien	Wellington	Wellington
Stephen Shepherd	Porírua	Porirua
Zaira Della Pietra	Karori	Wellington
Jamie Williams	Brooklyn	Wellington
Lin Deng	Tawa	Wellington
Rua Peterson	Stokes valley	Lower Hutt, Wellington
Graeme Bergh	Whitby	Porirua
Kevin Pearce	Trentham	Upper Hutt
Shay Fuimaono	Crofton Downs	Wellington
Freya Morris-Cole	Wadestown	Wellington
Lynne Merrick	Merrilands	New Plymouth
Jason Godsmark	Kelburn	Wellington
Mark Thompson	Raumati Beach	Paraparaumu
Campbell Hawkes	Te Aro	Wellington
Laks Arunachalam	Avalon	LowerHutt
Catherine Merrick	Johnsonville	Wellington
Heyden Hallsworth	Miramar	Wellington
Larissa Hoogendoorn	Vogeltown	Wellington
Elaine Cook	wellington	wellington
Alex Cordovez	brooklyn	Wellington
James Hailstone	Hataitai	Wellington
Andrew Aspen	Boulcott	Lower Hutt
Nathanael Pohl	Tawa	Wellington
James Allen	Brooklyn	Wellington
Barnaby Arnott	Karori	Wellington
Yolandi Sutton	Paraparaumu	Wellington
Joseph Kalafatelis	Ohariu	Wellington
Thomas Witham	Te aro	Wellington
Nicolas Beaufays	Te aro	Wellington
Chris Esler	tawa	wellington
Michael Pitman	Wellington	Wellington
Karl Pryce	Stokes Valley	Lower Hutt
Dan Barton	Karori	Wellington
Andrew Witham	Kingston	Wellington
Lockie Hobbs	Stokes Valley	Lower Hutt
Clare Thomas		Levin
George Goodliffe	Wellington Central	Wellington
Robin Halse	Karaka Bays	Wellington
James Marston	Haitaita	Wellington
Thomas Perry	Khandallah	Wellington
Steve Montgomery	Melrose	Wellington
John Carter	Miramar	Wellington
Ryan Scullion	Wellington	Wellington
James Riley	Northland	Wellington

Dane Croasdale	Heretaunga	Upper Hutt
Keith Williams	Elderslea	Upper Hutt
Kathleen Griffin	Te Aro	Wellington
Luca Prinselaar	Oratia	Auckland
Chris Johnstone	Ngaio	Wellington
Callum Osborne	Wellington Central	Wellington Central
Grant McMillan	Broadmeadows	Wellington
Joseph Bailey	Breaker Bay	Wellington
Geoff Shaw	Miramar	Wellington
Jacobo Picardo	Newtown	WLG
Alex Macpherson	Silverstream	Upper Hutt
Nick Kan	Wellington	Wellington
Tane Morgan	Hataitai	Wellington
Daniel Burt	Brooklyn	Wellington
Murray riding	Brooklyn	Wellington
Aaron Baxendine	Island bay	Wellington
Axel LEUFKENS	Newtown	Wellington
Jason Hodges	Ngaio	Wellington
Sarah Loveless	Ngaio	Wellington
Nick Johnstone	Ngaio	Wellington

Item 2.1 Attachment 1

Absolutely Positively **Wellington** City Council Me Heke Ki Pōneke

3. General Business

SEWAGE SLUDGE MINIMISATION

Purpose

1. This report provides the Committee with Wellington Water Limited's (WWL) advice on its preferred option for managing Wellington City's wastewater biosolids (sludge). This initiative sets out to reduce sludge volumes to reduce the risks associated with its management and disposal.

Recommendation/s

That the Strategy and Policy Committee:

- Receive the information.
- 2. Note that the preferred option is estimated at \$185m, which is a substantial increase from the placeholder in the 2018 LTP of \$30m.
- 3. Note that officers will present these costs alongside other investment options during the Long Term Plan process to enable Councillors to make strategic choices.
- 4. Note that officers intend to commission an independent review of WWL's advice.
- 5. Note that officers will provide further advice on engagement and consultation.
- 6. Note the relationship to the future of the Southern Landfill.

Background

- 2. Wellington City Council owns the City's public water assets. Wellington Water Limited (WWL) is funded to manage and operate the assets on the Council's behalf, and to provide expert advice to Council on water investment and management.
- 3. In the 2018 Long Term Plan, Council agreed to fund WWL \$30m to construct infrastructure to reduce sludge volumes and delink sludge from the Southern Landfill, in order to allow better waste minimisation.
- 4. WWL has undertaken more detailed analysis, and has landed on a preferred option that will meet the City's aspirations, but at a considerable cost.

Discussion

- 5. Sludge minimisation is essential if the City is to meet its waste minimisation and zero carbon aspirations. It is intrinsically linked to the future of the Southern Landfill, which must remain operational in order to dispose of sludge.
- 6. WWL's advice delivers a two stage sludge management solution that:
 - Reduces the volume of sludge disposed of at the landfill;
 - Enables sludge disposal to be de-coupled from the landfill in the future;

Item 3.1 Page 13



- Significantly reduces the carbon emissions from sludge processing and disposal;
- Minimises odour generation; and
- Increases the resilience of the overall sludge management process.
- 7. The cost estimate is \$185m plus operating costs. This is a higher level of investment for the Council, and in accordance with that level, officers propose to commission an independent review of the option selection process and estimates.
- 8. As part of the consenting and LTP processes, engagement and consultation with Mana Whenua will be undertaken.
- 9. The preferred option does not eliminate sludge, however it does stabilise and greatly reduce the volume (by up to 80%). This reduction would enable residual sludge waste to be efficiently transported to disposal facilities other than the Southern landfill.

Options

- 10. WWL identified and assessed 16 options. Eight of these were based at Carey's Gully (the Southern Landfill) and eight at Moa Point. A review team with representatives from WWL, the Council, Mana Whenua, local, international and technical experts assessed these options against agreed selection criteria that reflected the Council's aspirations.
- 11. The preferred option is a is a thermal hydrolysis and digestion plant with a thermal dryer located at Moa Point.

Next Actions

12. Officers propose to present this proposal and costs alongside other investment priorities for Councillors to consider during the Long Term Plan process.

Attachments

Û 🎇

Attachment 1. Wellington Water Limited - Board Paper - Sludge Minimisation

Page 16

Author	Mike Mendonca, Head of Resilience
Authoriser	Tom Williams Chief Infrastructure Officer

Page 14 Item 3.1

Absolutely Positively Wellington City Council
Me Heke Ki Pōneke

SUPPORTING INFORMATION

Engagement and Consultation

This project will be the subject of extensive formal engagement and consultation.

Treaty of Waitangi considerations

WWL has engaged with Mana Whenua, and will need to continue as the initiative progresses

Financial implications

The report outlines the financial implications, which are extensive and will be considered through the 2021 Long Term Plan.

Policy and legislative implications

Risks / legal

This is a high profile, complex and expensive project that requires an elevated level of monitoring and governance from WWL, and assurance to the Council.

Climate Change impact and considerations

WWL estimates that this project will reduce carbon emissions by 63%.

Communications Plan

WWL will need to develop an extensive communications plan.

Health and Safety Impact considered

There are significant and complex risks involved with construction, and sludge management. WWL is responsible for managing these risks and for providing assurance to the Council that it has the requisite policies and processes in place.

Item 3.1 Page 15

Board Paper

Paper number:

Board Meeting: Circulated by email 14 October 2020

Agenda no:

Prepared: Stephen Wright, Manager Major Projects, Network Development and Delivery

Approved: Tonia Haskell, Group Manager, Network Development and Delivery

Recommended: Colin Crampton, CEO

WCC Sludge Minimisation Management

Purpose

1. To set out Wellington Water's preferred option for managing Wellington City Council's (the Council) wastewater biosolids (sludge).

Summary

- 2. Sludge produced from Moa Point Wastewater Treatment Plant is currently pumped to Carey's Gully, where it is mixed with solid waste for disposal in the Southern Landfill. The volume of sludge that can be disposed of is limited by a mix ratio for overall landfill sustainability of no less than 4:1 solid waste to sludge. The mix ratio is a condition of the current landfill consent.
- 3. The Council's Waste Minimisation Strategy is forecast to reduce the volumes of solid waste at the same time as sludge volumes are increasing with population growth. In addition the consent to dispose of waste at the Southern Landfill is due for renewal in 2023 and there will be significant pressure to improve the current process for disposal of sludge due to mix ratio's and odour.

- 4. The Council has requested a sludge management solution that reduces the volume of sludge disposed of at the landfill; enables sludge disposal to be de-coupled from the landfill in the future; reduces the carbon emissions from sludge processing and disposal; minimises odour generation; and increases the resilience of the overall sludge management process; while aligning with mana whenua values. A solution is required, to support the re-consenting of landfill operations.
- 5. A short-listing process identified 16 viable options: eight at Carey's Gully and eight at Moa Point as detailed in Attachment A. A review team including representatives from Council, mana whenua, and local and international technical experts has assessed all of these options against a selection criteria to establish a preferred option.
- 6. The preferred option is a thermal hydrolysis (lysis) and digestion plant with a thermal dryer located at Moa Point. This option reduces the sludge volumes by 82% and carbon emissions by 63%, produces a non-odorous, stabilized (inert) product which is acceptable to mana whenua, and reduces the complexity and risk associated with the transport of sludge for disposal.
- 7. The plant can be delivered in two stages to align with the expected timeframe for the reduction in total waste to the Landfill being pursued by the Council under its Waste Minimisation Strategy. The first stage, lysis-digestion, will reduce the volume of sludge by 46% and would proceed immediately. Stage 2, the thermal dryer, could then be added as the Council progresses its waste minimisation activities. Current forecasts suggest it will be required between 2035-2040 depending on the overall waste minimisation results and Council's final Te Atakura/First to Zero carbon emissions reduction strategy. The impact of the investment on sludge volumes over time is shown in the chart provided as Attachment B.
- 8. The preferred option has been developed further to confirm it can be implemented. The process uses tried and tested technology and is consistent with the offerings of international vendors. The cost estimate has also been assessed against market prices and peer reviewed. It is a Level 2 estimate including contingencies but no allowance for inflation. It is an estimate used for preferred option selection.

9. The benefits and cost of the two stages are:

Stage	Process	Reduction in Sludge	Reduction in Carbon	Cost (\$M) Level 2 Cost Estimate^
1	Lysis-Digestion	46%	50%	\$150M
2	Thermal Dryer	82%*	63%*	\$35M

Notes

Recommendation

- 10. It is recommended that the Board,
 - a) Notes Wellington City Council have sought advice on a sludge minimisation facility due to the significant constraints at the landfill;
 - b) Notes an extensive optioneering process has been undertaken and a preferred option identified; and
 - c) Notes this is being discussed with the Council with the aim of including the preferred option in the 2021/31 Long Term Plan.

Attachments

- 11. There are three attachments:
 - Attachment A: Sludge treatment options
 - Attachment B: Change in sludge volumes versus time for various interventions
 - Attachment C: Site layout for preferred option

^{*} Total change from existing treatment

[^] Wellington Water Concept Design Level 2 Cost Estimate including contingency and funding at 2020 prices with no inflation allowance

The Problem

- 12. Sludge is a byproduct of the waste water treatment process. In an untreated state it contains microbiological contaminants that need to be disposed of in a well-managed way. Due to its high moisture content it is not an easy material to dispose of and if not treated appropriately creates odour.
- 13. Around 398,000 tonnes of sludge is currently produced at the Moa Point and Western Waste Water Treatment Plants (WWTP) each year. The majority (about 94%) of this sludge is processed at Moa Point, from where it is disposed of by pumping through the Mt Albert wastewater tunnel, to the Landfill site where it is dewatered to 14,000 tonnes and, together with the sludge from the Western plant¹, is mixed with solid waste for landfill disposal. Earlier this year, the failure of the twin sludge pipelines which pass through the Mt Albert Tunnel resulted in trucks carrying sludge through city streets for several months while the pipelines were repaired.
- 14. The consent conditions for sludge disposal at the Landfill require it to be mixed with solid, general waste at a ratio of no less than 4:1 general waste to sludge. The volume of sludge being produced is currently close to or will soon exceed the consented ratio and will become worse as the city's population increases as detailed in Attachment B. There are currently no viable alternative disposal or beneficial end-use options for this untreated sludge. The application of sludge (biosolids) to land must meet stringent environmental consent conditions that are linked to a set of nationally-agreed guidelines. The disposal of the sludge to landfill creates methane emissions which contribute to climate change and create a liability for Council under the Emissions Trading Scheme.
- 15. Existing sludge disposal methods work against the Council's waste minimisation and carbon emissions reduction strategies, and is a significant risk to ongoing resource consents for the operation of the Landfill. Re-consenting of the Landfill is due in 2023 and there will be significant pressure on Council to improve the current process for disposal of sludge to address existing issues with odour and volume.

_

¹ Sludge from the Western WWTP is transported to the Landfill by truck.

Me Heke Ki Pôneke

Option Selection

- 16. Project development commenced in October 2019 with the agreement of a brief with Council. The objective of the project set out in the brief is to identify a solution that:
 - a) reduces the volume of sludge disposed of the Landfill;
 - b) enables sludge disposal to be de-coupled from the Landfill in the future;
 - c) reduces the carbon emissions from sludge processing and disposal;
 - d) minimises odour generation;
 - e) increases the resilience of the overall sludge management process; and
 - f) aligns with mana whenua values.
- 17. These objectives were then used to develop a preferred option selection criteria for the potential options that meet the expectations for options analysis that are recognised as good practice under the Resource Management Act. These criteria included assessments of 'function' (sludge minimisation and potential for beneficial end use), mana whenua values, operational complexity, environment impacts (including carbon emissions reduction, community and ecological impacts) and whole of life costs.
- 18. Following a short listing process to discount fatal flaws, sixteen options, eight at Moa Point and eight at Carey's Gully, were considered in more detail. These were:
 - 1) Thermal Dryer
 - 2) Mesophilic Anaerobic Digestion (MAD) + Thermal Dryer
 - 3) Lysis-Digestion + Thermal Dryer
 - 4) Digestion-Lysis-Digestion + Thermal Dryer
 - 5) Thermal Dryer + Gasification
 - 6) Incineration

- 7) Wet Air Oxidation
- 8) Auto-thermal Aerobic Digestion + Thermal Dryer
- 9) Mesophilic Anaerobic Digestion + Composting
- 19. Each short-listed option was reviewed by a team including representatives from Council, Wellington Water, mana whenua, Veolia (the contracted wastewater treatment services provider) and various local and international technical experts against the preferred option selection criteria. A summary of the benefits and dis-benefits of each option is set out in Attachment A: Sludge treatment options.
- 20. The options to locate the facility at Moa Point have been made possible because Wellington International Airport Limited have land available and the improvements in odour reduction technology have advanced to the point where they will not be a nuisance to locals. These options scored higher because they don't require sludge to be pumped to the landfill. The existing pipeline passing through the Mt Albert Tunnel can be decommissioned.
- 21. The Mesophilic Anaerobic Digestion, Gasification and Wet Air Oxidation option scored poorly because the technology wasn't tried and tested in New Zealand and introduced the risks of having to train local resources. Incineration scored poorly because its produces harmful gases and thermal drying because it increases existing greenhouse gas outputs by 33%.

Preferred Option

22. The preferred option is the construction of a lysis-digestion and thermal drying plant located at Moa Point. This option will reduce the sludge volume by 82% compared to the existing baseline, produce a stabilised waste which is acceptable to mana whenua (and has the potential for future beneficial end-use) and reduce carbon emissions by 63%. Development of the concept demonstrated that the option of digestion-lysis-digestion could be reduced to lysis-digestion because of the volumes of sludge did not warrant the pre-digestion stage.

Me Heke Ki Pôneke

- 23. The preferred option consistently scored in the top three ranked options against the various assessment criteria, uses a well proven technology solution, and is able to be staged over time to spend capital cost at the time it is needed. Locating the new plant at Moa Point reduces the overall complexity of the sludge management process, as the pressurised sludge pumping process is no longer required.
- 24. The process of lysis-digestion is thermal hydrolysis, the breaking down of large molecules by heat, followed by the digestion, reducing the total mass of sludge into a stable product which is easier to dewater or dry. The process mimics natural decomposition process of waste with a product which is inoffensive, having the appearance and characteristics of a rich potting soil. The process will produce a bio-gas, suitable for use as fuel for the thermal dryer. The waste product is also non-odorous, removing this as a potential constraint to the landfill re-consenting process.
- 25. The option was developed further to confirm:
 - a) the proposal could be constructed on land which would not affect Wellington airport operations;
 - b) the process outputs were achievable and could be demonstrated to work at other, similar plants; and
 - c) the cost estimate was accurate. The cost estimate was verified using expertise from local and international vendors (Veolia and Cambi) and local contractors, includes the cost of land purchase at Moa Point and has been peer reviewed by two cost consultants.
- 26. This option can be undertaken in two stages, firstly the lysis and digestion, followed by the thermal dryer as general waste volumes reduce or to support the achievement of the Council's Te Atakura/First to Zero carbon emissions reduction strategy. Attachment B depicts the forecasted sludge volumes over time.
- 27. The details of the work undertaken are detailed in the Wellington Sludge Minimisation Facility Concept Design Report September 2020.

Cost

- 28. In 2018 Wellington Water proposed that a 'place holder' project be included with Council's 30 year infrastructure strategy, outside the 2018/28 Long Term Plan. This was done to allow more time to develop the problem statement, develop assessment criteria, undertake a full option selection process and prepare a detailed stage 2 estimate in accordance with our cost estimation manual. Once this was done the preferred solution would have been detailed within the 2021/31 Long Term Plan. However, late in the planning process the project was bought forward into year 3 of the 2018/28 Long Term Plan because updated forecasts predicted sludge issues at the landfill were much more pressing and the Council wanted to address this timing. Regrettably, none of the caveats associated with the project were bought forward with this change suggesting a higher degree of accuracy which was not the case. The project solution used in 2018 was the thermal dryer (\$30M) which is now ranked 9th in the final option selection process (updated estimate \$86-134M).
- 29. The cost estimate for the preferred option is \$185M. This estimate has been developed using the Wellington Water Cost Estimation Manual for level 2 Concept Design, and includes contingency and funding risk. It has been developed using process and cost inputs from international vendors to meet a concept design. The cost estimate has been peer reviewed by two external cost consultants and includes a contingency based on an agreed risk profile and funding risk value. The costs are based on 2020 values with no allowance for inflation.
- 30. The level 2 cost estimate for the preferred option is \$185M. The costs, sludge reduction and carbon emissions of this option are detailed below:

Stage	Process	Level 2 Cost Estimate^	Solids Production	Carbon Emission (tonnes/year	Opex~
		(\$M)	(tonnes/year)	CO ₂)	(\$M/year)
	Current	n/a	14,500	4,441	\$5.0M
1	Lysis-Digestion	\$150M	7,800	2,221	\$4.4M
2	Thermal Dryer	\$35M	2,600*	1,637*	\$3.6M

Notes

^{*} Total production from Stage 1 and 2

[^] Wellington Water Concept Design Level 2 Cost Estimate including contingency and funding risk at 2020 prices with no inflation allowance

[~] Opex costs exclude depreciation

Absolutely Positively Wellington City Council Me Heke Ki Pöneke

Next Steps

- 31. Work with Council officers and councillors, to agree or confirm the preferred option.
- 32. Include the proposal in the Council's 2021/31 LTP for immediate start. The thermal dryer can then be procured and commissioned at a later date to suit progress with Council's waste and carbon emissions objectives.

Me Heke Ki Pôneke

Attachment A: Sludge Treatment Options

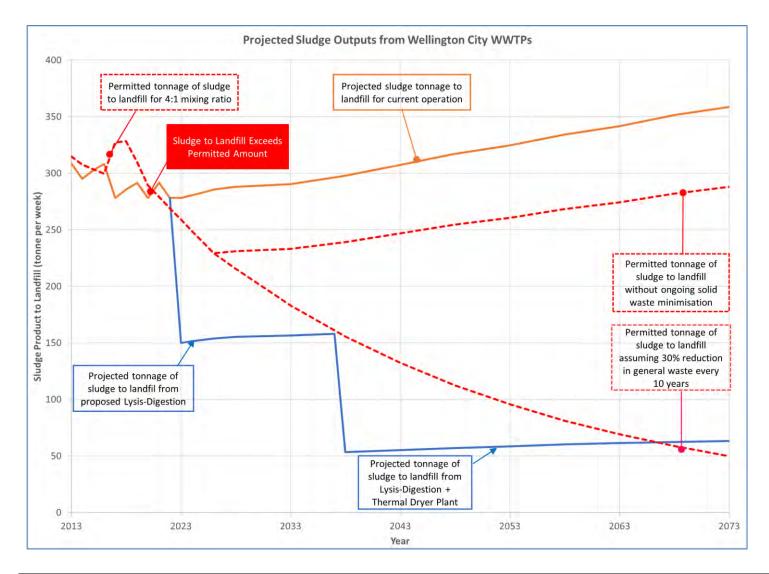
Option	Benefit	Dis-Benefit	Capex Range (Used for Short Listing)
1. Thermal Dryer only	 Produces low volume, non-odorous product Lower CAPEX requirement 	 Further decomposition of sludge in landfill (odour and volume increase) High carbon footprint 	\$86 – 134M
2. MAD + Thermal Dryer	 Produces low volume, non-odorous product Mimics natural decomposition process of waste Produces biogas (beneficial fuel re-use) 	 Significant CAPEX Not established in NZ yet Large footprint required 	\$208 – 296M
3. Lysis-Digestion + Thermal Dryer	 Produces low volume, non-odorous stabilised product Mimics natural decomposition process of waste Produces biogas (beneficial fuel re-use) 	 Significant CAPEX Large footprint required (Less than Option 4) 	\$140– 199M (Defined as \$185M after further development)
4. Digestion-Lysis- Digestion + Thermal Dryer	 Produces low volume, non-odorous stabilised product Mimics natural decomposition process of waste Produces biogas (beneficial fuel re-use) 	Significant CAPEXLarger footprint required	\$183 – 268M

Absolutely Positively **Wellington** City Council

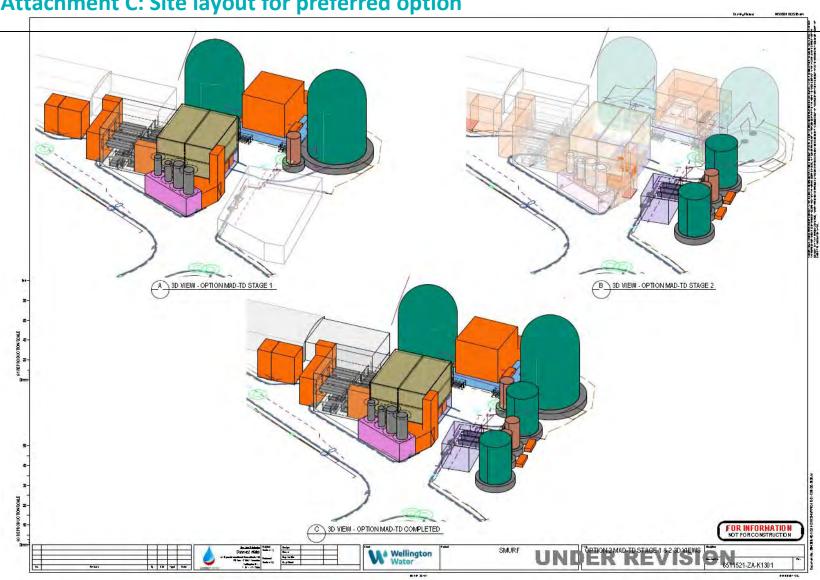
Me Heke Ki Põneke

5. Thermal Digestion + Gasification	 Produces low volume, non-odorous stabilised product Produces biogas (beneficial fuel re-use) 	 Significant CAPEX Not established in NZ yet High complexity with design / operation 	\$145 – 206M
6. Incineration	 Produces lowest volume, non-odorous ash product Potential re-use opportunity for ash product 	 Emits small amounts harmful NOx into the environment Negative perception from previous Tahuna project (consentability likely to be an issue and not favoured by iwi) 	\$111 – 164M
7. Wet Air Oxidation	 "Greenest" technology Potential construction re-use opportunity for product 	 Significant CAPEX High complexity with design / operation Not established in NZ yet 	\$234 – 363M
8. Autothermal Aerobic Digestion + Thermal Dryer	 Produces low volume, non-odorous stabilised product Mimics natural decomposition process of waste 	 Significant CAPEX High energy input requirement Large footprint required 	\$189 – 272M
9. MAD + Composting	 Composting is well established across NZ Mimics natural decomposition process of waste 	 Significant odour control issues Substantial volume increase with the bulking compounds Very large footprint required 	No estimate as proposal has fatal flaws

Attachment B: Change in sludge volumes versus time for various interventions



Attachment C: Site layout for preferred option



Absolutely Positively Wellington City Council Me Heke Ki Poneke

DRAFT CEMETERIES MANAGEMENT PLAN 2020

Purpose

1. To seek the agreement of the Strategy and Policy Committee to consult on the proposed draft *Cemeteries Management Plan, Mākara, Karori and Tawa Cemeteries* (the Draft Plan).

Summary

- 2. In March this year the Strategy and Policy Committee approved the scope and process for reviewing the existing Cemeteries Management Plan 2003. The 2003 plan content has now been comprehensively reviewed. Informal early engagement with a range of key stakeholders has been completed and has informed the proposed Draft Cemeteries Management Plan (Draft Plan). Attachment 1 outlines the summary of engagement to date and describes the main themes and issues raised.
- 3. The Draft Plan (refer to Attachment 2) captures feedback received to date around the issues and opportunities with cemeteries management and service delivery, in the contexts of both general cemetery trends and the Wellington City cemeteries. The scope was to cover the Karori and Mākara Cemeteries but has been extended to include the historic Tawa Cemetery to ensure its heritage is managed consistently.
- 4. Section 6 of the Draft Plan outlines an implementation plan including actions, timing and funding. The preparation of the Draft Plan has confirmed the need to purchase and develop new land for cemetery purposes, to meet the future needs of the city. Land purchase, planning and development of new cemetery land is necessary, and officers will include this in the information currently being produced as part of the Long Term Plan preparation.
- 5. As Karori Cemetery reaches capacity and is no longer open for burials, the emphasis for its management will continue to change. The policies in the Draft Plan set out how this transition will be managed in a way that will protect the significant heritage and open space values, while continuing to deliver some ongoing cemetery services. The crematorium, chapels and main office will remain operational at Karori Cemetery.
- 6. The Draft Plan describes a proposed Vision for managing the three cemeteries and delivering cemetery services and sets out a policy framework that will guide decision making, management and investment for the next ten years.
- 7. A consultation period of five weeks is proposed from November 6th until December 11th, 2020 to seek feedback on the Draft Plan. A programme of activities will be delivered during the proposed submission period to raise awareness and encourage submissions (refer to Attachment 3). There will be an opportunity for submitters to present oral submissions to Councillors early next year. Submissions will be reviewed by officers, with a final plan prepared for Committee approval in May 2021.
- 8. The Opau Urupā is owned and managed by Taranaki Whānui, however the Council is able to provide expertise, advice and practical assistance in planning, management and maintenance of a cemetery and delivery of cemetery services and record keeping. Partnership will be progressed between the Council and Taranaki Whānui for the Opau Urupā as outlined in the community and partnerships section of the Draft Plan.

Item 3.2 Page 29

Absolutely Positively **Wellington** City Council

Me Heke Ki Pōneke

Recommendation/s

That the Strategy and Policy Committee:

- 1. Receive the information.
- 2. Approve the draft *Cemeteries Management Plan, Mākara, Karori and Tawa Cemeteries* (Attachment 2), and agree it will be released for public consultation pursuant to section 82 of the Local Government Act 2002.
- 3. Delegate to the Chief Executive Officer and portfolio leader the authority to approve minor wording, formatting and content changes as agreed by the Committee.
- 4. Note that consultation will be open for a period of five weeks. On completion of this period, submissions will be heard by the Strategy and Policy Committee. Officers will then prepare a final *Cemeteries Management Plan, Mākara, Karori and Tawa Cemeteries* for the Strategy and Policy Committee to consider in May 2021.

Background

- 9. Cemetery and cremation services are essential Council functions and the Council has a responsibility to provide adequately for current and future demand.
- 10. The Council provides, manages and maintains land and infrastructure for cemetery purposes. The built infrastructure includes roads and paths, depot buildings, public toilets, seating and other amenity structures, and, at Karori Cemetery, a crematorium, two chapels and an office. The green infrastructure includes trees, lawns and amenity planting.
- 11. The Council also provides services to whānau and the bereaved, funeral directors and members of the public by handling bookings and enquiries, carrying out burials and cremations, keeping records and providing information. Record keeping is a legislative requirement and there is a risk associated with possible loss of some paper-only records. Growing interest in genealogy is seeing increasing demand to access cemetery records.
- 12. Cemeteries are important places of commemoration. They are also valued public open spaces with amenity, heritage, recreation and ecological values. A balance is needed between managing the open space values and delivering cemetery management functions.
- 13. The Council's two operational cemeteries are both at critical points. Karori Cemetery has effectively reached its capacity and its future management needs to be planned. Mākara Cemetery will be reaching its capacity for various types of interment from 2038 and some denominational areas will reach capacity sooner. Land needs to be acquired and developed to provide for future cemetery needs.
- 14. Tawa Cemetery is closed and managed as a historic reserve. It is already covered under the Suburban Reserves Management Plan but, as there is little detail in that plan, it is proposed that its heritage should be managed under this Plan to ensure a consistent approach.
- 15. The Draft Plan sets out a direction to guide the Council in meeting its statutory responsibilities under the Burials and Cremations Act and the Local Government Act and in meeting broader strategic objectives such as managing the open space, heritage and community values associated with the cemeteries.

Page 30 Item 3.2

Absolutely Positively Wellington City Council
Me Heke Ki Pöneke

- 16. The formal consultation process on the Draft Plan will enable the community to consider and comment on proposed changes to the existing cemeteries and services, new policies and initiatives identified in the plan and how the work will be prioritised over the next ten years. A wide range of groups and individuals who have an interest in the cemeteries and how they are managed will have the opportunity to provide feedback. Some are interested in specific issues and initiatives; others are interested in the overall picture of cemetery management and service delivery.
- 17. The final plan will guide Council's planning, management, maintenance and delivery of cemetery services and clarify and prioritise management and development of the cemeteries over the next ten years and into the future.

Discussion

18. The Draft Plan has been substantially restructured, compared to the existing 2003 plan, which is now out of date and is a lot more detailed than required for the broad policy direction of the management plan. The Draft Plan outlines in Part 2 a vision and key values associated with the cemeteries, as the reference point for the policies and future decision-making over the next ten years and beyond. The Vision is:

Wellington's cemeteries are recognised places of guardianship and remembrance where we support our bereaved, treasure our heritage and experience peace and tranquillity.

The cemeteries' values are summarised as *spiritual*, *emotional*, *heritage*, *landscape* and *community*.

- 19. In this context, the Draft Plan sets out general policies (in Part 3) for all three of the cemeteries covering:
 - Land administration and provision
 - Customer service
 - Heritage
 - Visitor experience
 - Community and partnerships
 - Resilience.
- 20. Specific policies are then outlined (in Part 4) to ensure the issues and opportunities that are particular to each cemetery are addressed in more detail.
- 21. As the cemeteries are used by a wide range of people for increasingly diverse activities, rules on public use have been added (in Part 5). This is consistent with other Council reserves management plans and will make sure there is clear, consistent and transparent advice and decision-making over time.
- 22. Finally, there is an implementation planning section (Part 6), which brings together the actions that have been identified throughout the plan. The appendices section that follows (Part 7) provides some additional background information including a summary of the history of each cemetery.
- 23. The main changes, issues and themes of the Draft Plan are summarised below: the general policies first and then a brief summary for each cemetery.

Item 3.2 Page 31

Absolutely Positively Wellington City Council Me Heke Ki Pöneke

Land administration and provision

24. This section of the Draft Plan is largely drafted to capture the statutory requirement for the Council to provide adequate space for cemetery purposes and to ensure that investment in land and development is timely and will meet the needs of the community into the future. A key focus will be the purchase of new land to expand the cemetery at Mākara and preparation of a masterplan to guide development and investment over time, in both the existing and any new area.

Customer service

- 25. This section focuses on cemetery services to whānau and the bereaved and funeral sector (rather than land management or recreational uses). Much of the customer service policy and explanatory text is about ensuring legislative requirements are met alongside a continued focus on maintaining high standards of customer support and information. Respect for the dead and for the bereaved is a fundamental principle that underpins customer service in the cemeteries.
- 26. Other principles in the policies are about respecting diversity, providing information and being clear about burial and cremation rights and options. Key provisions are:
 - · continuing to provide areas for denominational and cultural groups
 - where possible, providing for the diversity of beliefs, customs and personal wishes that people may wish to practice when farewelling and commemorating their dead
 - supporting those who wish to organise their own burials and funerals (an area of growing demand)
- 27. An ongoing issue in provision of cemetery space nationwide is the common practice of selling rights of interment *in perpetuity*. Perpetual rights have implications for ongoing management.
 - (i) More land will need to be found and managed for cemetery use in future as existing cemeteries reach capacity and the local authority must continue to maintain access to and reasonable upkeep of the cemetery land in perpetuity.
 - (ii) Over time, families gradually cease to maintain the graves and memorials, even though the responsibility for upkeep rests with the plot owner (or family). With time, community concern develops about the condition of old graves and, with that, an expectation that the Council will take over gravesite maintenance.
- 28. The Draft Plan states that perpetual purchase will continue but also proposes a new option, on a trial basis, whereby a plot can be purchased on the understanding that it can be re-used after a specified period of time. Community engagement to date on this issue (refer to Attachment 1) suggests there could be some people in the community who would like this option. Others find the idea offensive. Re-use of graves has the potential to contribute to more sustainable land use within cemeteries, with less space required over time. Re-use also has the potential to reduce the future liability of maintaining graves after family connections and interest fade away. The proposed trial will involve work first around defining the terms and conditions of re-used plots.
- 29. A new policy also provides for offering new methods of disposing of human remains if there is demand and it is feasible. This policy reflects world-wide research into new technologies and trends towards more environmentally sustainable alternatives as

Page 32 Item 3.2

Absolutely Positively Wellington City Council Me Heke Ki Pöneke

- people consider how they would like their body to be dealt with after death. For example, there has been an increase in the uptake of natural burials at Mākara.
- 30. Remembrance policies are intended to provide clear and consistent guidelines that enable a reasonable balance to be struck between enabling people and groups to remember their dead in ways they wish to and being respectful of other graves and visitors.
- 31. Gravesite decoration is a form of remembrance that is a cemetery management issue around the country. Many of the decorations are made of non-biodegradable materials, which come loose, blow around and create rubbish and plastic pollution. The proposed policies explain the circumstances when decorations will be cleared away. Plastic materials are not banned, as that could disadvantage low-income families, but use of biodegradable alternatives will be encouraged.
- 32. The question of decorations is a particular issue in the lawn cemetery areas, where some people do not understand that the only part of the plot that can be used to commemorate the deceased person is the headstone area. The remaining part is covered in grass, which the Council maintains. The grassed plots together form the accessways between the rows of headstones and must be kept clear of decorations and garden planting so that practical access for further interments, installation of monuments and mowing maintenance is not obstructed. Dealing with decorations and unauthorised planting adds to costs and staff time required to carefully manage individual and community expectations.
- 33. Another issue relates to people being unaware that the plot owner and/or the family is responsible for the maintenance of graves. The Draft Plan sets out clearly what maintenance the plot owner or descendants are responsible for and what maintenance the Council is responsible for. There are also related policies about providing clear information about this as well as guidance on how to look after graves. A common problem in cemeteries around the country is that families cease to maintain graves and often cannot be traced.
- 34. Lawn cemeteries were introduced to reduce the extent of future liability for gravesite maintenance by Council taking on the responsibility for maintaining the lawn-covered parts of the plots from the outset, with the families responsible only for the upkeep of the headstones. However, in Karori and Tawa Cemeteries, the older traditional type of gravesites are much more variable in design and materials and many have fallen into disrepair. Many families are no longer maintaining them and often cannot be traced. Even when they can be contacted, the cost and practicality of the maintenance and repair work can be beyond the family's means. This is the point at which the Council must decide what level of responsibility it will take on and how to prioritise any work that ensues. Failure to act will result in poor management of the cemetery and its values (such as landscape and heritage) but there is legal ambiguity around the right to intervene on what is a privately-owned feature. The current central government review of the Burials and Cremations Act (1964) has identified this ambiguity as an issue.
- 35. In the meantime, the Council will intervene where health and safety is at risk and will take reasonable steps to contact families when work is required. Currently, the Council does a very small amount of refurbishment work and only after taking every reasonable step to contact the family to obtain approval. During the next three years the Council will assess the older parts of the cemetery to consider the need for increased funding of this activity as the cemeteries continue to age. The role of the Council in stepping in

Item 3.2 Page 33

Absolutely Positively Wellington City Council
Me Heke Ki Pōneke

when family are unable or unwilling to maintain a gravesite is covered under the heritage and partnerships section of the Draft Plan.

36. The final component of the customer service section in the Draft Plan relates to records management and information systems. The policies and actions explain what external quality assurance systems are already used and focuses on the need to get all of the cemetery records, information and GIS mapping integrated within a database that will sit within a new Cloud-based Cemetery Management System – all of which is currently being developed. The new digital databases and systems will ensure the Council meets legislative requirements for accurate and secure information management. It will also save on staff time currently taken up with laborious paper-based records and systems. Customers will be able to access the information and services they are seeking much more easily online, including the funeral sector wanting to make bookings after hours. Plus, it will serve the growing number of people interested in searching burial records for genealogical research.

Heritage

- 37. The Draft Plan takes a broad view of what constitutes heritage, on the basis that the amenity planting, natural environment, buildings, infrastructure, graves and monuments are closely interwoven to make up the overall heritage landscape values at each cemetery. The cultural and social history associated with the establishment and development of the cemeteries over time and the people and events memorialised in them are also an important part of the heritage.
- 38. The focus in the next ten years is to identify, recognise, protect and enhance the appreciation of the significant heritage values of the cemeteries.
- 39. The intention of the policies and actions is to maintain and enhance the essential landscape character of each cemetery in a way that recognises and protects the heritage values, respects the dead and maintains a sense of tranquillity for visitors. Landscape concept plans of Karori and Mākara Cemeteries were included in the 2003 management plan but they were not consistently implemented. New masterplans based on updated assessments and information are required to address identified management issues, guide heritage management and site maintenance, and prioritise future work.
- 40. Guidelines for the maintenance and repair of graves and monuments will be developed to ensure heritage is not lost or damaged over time. Criteria for Council-led repairs and maintenance are listed so that the community can understand prioritisation decisions. Currently, permits must be issued before anyone can do significant maintenance and repair work on graves and this requirement will continue and be publicised, partly to address problems with unauthorised people damaging graves through misguided efforts.
- 41. Policies in the Draft Plan outline how the Council will ensure there is ongoing provision of well-maintained buildings and infrastructure at the cemeteries and that heritage values are protected and managed in delivery of these facilities.
- 42. Heritage values in cemeteries increase with the passage of time and, in parallel, the condition of older graves deteriorates with age. Although it is not the Council's responsibility to maintain graves under the Burial and Cremation Act, the community places value on looking after the heritage that the graves represent. Early engagement indicated that there is community support for graves being better maintained with 60%

Page 34 Item 3.2

Absolutely Positively Wellington City Council Me Heke Ki Pöneke

- of respondents saying they favour 'something in between keeping graves new and clean and letting graves become aged and overgrown'.
- 43. If the Council takes on a greater role in maintaining old graves, the cost of managing the cemeteries will increase. Updated heritage conservation assessments and master plans proposed for the two larger cemeteries will inform and guide how future maintenance is to be planned, prioritised and resourced. Undertaking integrated assessment and planning before embarking on additional work programmes is recommended to optimise efficiency and, thereby, resourcing. This assessment work will be a focus area in the next three years.

Visitor experience

- 44. The visitor experience policy is about managing the cemeteries so that there is an appropriately respectful and peaceful atmosphere for the bereaved, while also enabling a range of informal passive recreation that is compatible. People visit recreationally because the cemeteries are pleasant and unique places in the city with historic interest. Online information is also an important part of the visitor experience.
- 45. Good quality and accessible paths with wayfinding, signs and interpretation help people navigate the cemetery areas and make decisions about where they will go. The Draft Plan proposes preparation of a visitor experience plan, including specific guidance for each of the cemeteries to ensure there is consistent and high-quality information online and on site to guide visitors and improve the visitor experience. This information will be developed alongside the master planning of each cemetery so that any deficiencies in current accessibility can also be addressed.
- 46. The Draft Plan sets the direction for potential public remembrance events, with policies to consider how appropriate an event in a cemetery might be and the impact of any event on others and on the site. Any events will need to be related to remembrance and one idea is the potential for an annual Matariki event.

Community and partnership

- 47. Existing and future partnership with mana whenua is recognised in this section. There is a need to better understand the pre-colonial values associated with cemeteries and an ongoing need to work with mana whenua. The opening of the Ngā Iwi o Te Motu Urupā in 2011 at Mākara Cemetery was the start of working more proactively with iwi. However, there is the need to continue working together with iwi to make sure that in its delivery of cemeteries and cemetery services the Council is upholding the principles of Te Tiriti o Waitangi and the Memoranda of Understanding with iwi partners.
- 48. The Opau Urupā is owned and managed by Taranaki Whānui, however the Council is able to provide expertise, advice and practical assistance in planning, management and maintenance of a cemetery and delivery of cemetery services and record keeping. Partnership will be progressed between the Council and Taranaki Whānui for the Opau Urupā as outlined in the community and partnerships section of the Draft Plan.
- 49. In addition to partnership with mana whenua, there are a range of customer service stakeholders, including funeral directors and monumental masons that the Council regularly works with to deliver cemetery services. Regular communication, sharing of information and feedback will ensure relationships with these stakeholders deliver the best for people using these services.

Item 3.2 Page 35

capacity for improvements and maintenance over time.

Absolutely Positively Wellington City Council Me Heke Ki Pöneke

50. Increasing numbers of individuals, community groups, businesses and nearby residents volunteer their time and energy to help manage Wellington's public open spaces. At Tawa and Karori Cemeteries there are community groups and agencies with particular interests in the heritage and natural environment, who are actively engaged in helping to look after the cemeteries. The Draft Plan has proposed policies to encourage, support and maintain communication with these organisations. Supporting and growing the volunteer and interest groups will enable greater community connection to these unique and special places while also seeing more

Resilience

- 51. Events such as natural disasters, pandemics or civil emergencies can result in heavy demand for cemetery services at short notice. The proposed policies in this section of the Draft Plan, outline the need for the cemeteries to continue to be prepared for emergencies and coordinate planning with other agencies and services.
- 52. There is a need to manage fire risk at the cemeteries, in particular, within the context of the rural environment at Mākara.
- 53. Cemeteries are places that foster both individual and community resilience. As with other parks and open spaces around the city, cemeteries are places where people and communities can connect through their activities to protect and care for these places. During the engagement for the Draft Plan people said how important it is for cities to have quiet places for contemplation, places of special meaning and green spaces for people's health and wellbeing. As the city grows and density increases, demand for these spaces will increase. People sought out Karori Cemetery during the Covid-19 lockdown as a place to walk and relax.
- 54. Both Karori and Mākara Cemeteries cover large areas of land where there are a range of landscape values. The areas have the potential to contribute to the wider network of connected natural environments that support city function and human health and wellbeing through provision of eco-system services. This includes for example the provision of clean water, stormwater management and carbon sequestration.
- 55. Cemetery operations involve activities that consume energy and resources and potentially pollute the environment. The Draft Plan proposes a sustainability audit that will identify potential for change in practice or future management to improve environmental outcomes. This aligns with delivery of Te Atakura First to Zero.

Implementation

- 56. Section 6 of the Draft Plan summarises the proposed actions from throughout the plan. The actions are identified as short, medium- or long-term priorities (aligning with Long Term Plan cycles), with indicative costs included where they are known. Actions that require new funding are noted.
- 57. Within the next three years the actions that require new funding and re-prioritisation of existing work programmes are:
 - Acquisition of new land for cemetery purposes, initial spatial planning and infrastructure assessment
 - Preparation of a Mākara Cemetery masterplan to inform investment planning and timing for delivery of new areas and improvements

Page 36 Item 3.2

Absolutely Positively Wellington City Council
Me Heke Ki Pöneke

- Tree assessment, heritage assessment and conservation plan review followed by preparation of a masterplan for Karori Cemetery to inform investment planning, management and maintenance levels
- Additional tree work to stop heritage damage at Karori Cemetery.
- 58. Most of the proposed policy settings and specific actions can be achieved over time within existing budgets. Funding new initiatives or changes in management and levels of service could include development contributions for activities attributed to growth, reviewing revenue and finance policy and cemetery services fees and charges, and partnerships with others such as the Ministry of Culture and Heritage and volunteers.
- 59. Consultation on the Draft Plan will enable the community to consider and give feedback on the priorities, timing and funding. Officers will consider this feedback on the Draft Plan and present funding options for Councillors to consider with the recommendations next year for the final plan.

Tawa Cemetery - proposed actions

60. Tawa Cemetery is a small historic reserve where the heritage values are easily identified and managed. The main issue is the overgrown and deteriorated state of some graves. Archaeological and heritage conservation assessment is required, and district plan heritage list scheduling is proposed.

Karori cemetery - proposed actions

- 61. Karori Cemetery is a much larger and more complex site with significant heritage that the Draft Plan proposes should be better recognised through listing as a Category 1 historic place in the New Zealand Heritage List / Rārangi Kōrero, scheduling in the district plan and classifying as a historic reserve under the Reserves Act once the cemetery reaches full capacity and is closed under the Burials and Cremation Act. It is common practice in New Zealand to manage closed cemeteries as historic reserves as the classification enables heritage values, including memorialisation and remembrance, to be protected and managed as a key focus. At Karori Cemetery this focus will need to be balanced with continuing cemetery operations such as cremations and the use of the two chapels for funerals. The cemetery office will also continue to be based at Karori Cemetery.
- 62. The complexity of values at Karori Cemetery calls for comprehensive assessment and planning work to be done before tackling the main issues, which relate mainly to the deteriorated condition of many old graves and the amount of tree growth that has developed. The tree growth has caused damage to heritage features and represents a future risk of more damage if left unmanaged. Extensive heritage and landscape information was gathered for the 2003 management plan and a conservation plan for built features prepared. The Draft Plan proposes archaeological, built heritage and tree assessments to update that earlier work and then a masterplan to bring the results together to capture the unique and enduring characteristics of the various areas in the cemetery in a framework for ongoing management and maintenance. The master planning is particularly important to guide consistent management decisions over time, target investment of resources and achieve the broadest possible outcomes on any money spent. It will define levels of maintenance for different parts of the cemetery considering the need to balance heritage protection with amenity values and practical maintenance considerations.

Item 3.2 Page 37

Absolutely Positively Wellington City Council
Me Heke Ki Pöneke

- 63. A wayfinding and an interpretation plan are proposed to address the difficulty that members of the public have in navigating the cemetery and to promote awareness and appreciation of the cemetery's heritage values.
- 64. Key to the planning and implementation of work over time at the cemetery will be the newly formed Friends of Karori Cemetery, which has a Memorandum of Understanding with the Council outlining the nature of an ongoing partnership. The Friends recent formation is timely in that they will be able to have input to the proposed assessment and planning tasks. It is also proposed that the former Mortuary Chapel (now known as the Shelter) will be used as a base for the Friends and an information centre for the growing numbers of recreational and genealogical visitors to the cemetery.
- 65. Various parts of the land currently held for Karori Cemetery are surplus to requirements or are natural areas that would be better managed as part of the Outer Green Belt. Various land disposal, survey and reserve classification actions are proposed to rationalise the land holding.

Mākara Cemetery - proposed actions

- 66. Mākara Cemetery is a large site with complex site management issues. It is a more recent cemetery, but it already has historic value as an example of the lawn cemetery style that came into vogue in the mid-twentieth century and it will contain graves of interest the heritage of the future. The management issues relate more to building on its landscape development to date and ensuring it is well integrated with an extended cemetery area. A landscape review of such features as the tree framework is proposed to ensure the amenity value of the existing cemetery continues to develop and that it will be well integrated with the new cemetery area.
- 67. As outlined earlier, the land acquisition and development of the new cemetery will require new investment over the coming years. Acquisition of land followed by preparation of the masterplan that will identify key tasks, timing and funding, will be the focus of the next three years, shifting to development of land and infrastructure in accordance with the plan beyond then.
- 68. Approximately 70 hectares of the land held for cemetery purposes at Mākara is unsuitable for cemetery needs. It is proposed to keep most of this land because of its strategic open space value. There is potential to develop recreational connections from the land to the Outer Green Belt, which could realise a long-term objective in the Open Space Access Plan and Outer Green Belt Management Plan to link Mākara Village via long-distance recreational routes. There are also important ecosystem service values associated with the land. For example, regenerating vegetation is helping to protect water and soil values and a significant portion is already registered for carbon sequestration, with potential for more.
- 69. There is potential to develop in the long term more local walking tracks on the steep land for the local community and cemetery visitors to use. Community engagement for this Draft Plan indicated that many visitors appreciate the rural setting and peaceful atmosphere at Mākara Cemetery. There is potential for the cemetery to become a countryside destination for recreational use, which can be managed under the general policies and rules governing appropriate behaviour. Provided behaviour is appropriate, more visitors to cemeteries helps to provide passive surveillance and promote public appreciation and interest and community involvement.

Page 38 Item 3.2

Absolutely Positively Wellington City Council
Me Heke Ki Pōneke

Options

- 70. Officers recommend that the Draft Cemeteries Management Plan (Attachment 2) is approved for public consultation.
- 71. The Committee could choose to request amendments to the Draft Plan prior to consultation or approve the Draft Plan. The Committee could also request a different timeline for consultation.
- 72. If significant change is required or the timeline altered from the recommendations, the delivery of the plan will be delayed. There is a risk that this will frustrate members of the public who have given their time and effort since March this year to shape the Draft Plan. The proposed consultation timing has been planned to ensure it finishes in good time before the end of 2020 and the summer holiday period.

Next Actions

73. The proposed timeline is as follows:

Engagement preparation - 22nd October – 5th November

Formal consultation period - 6th November – 11th December

Analysis of submissions - 14th December - February 2021

Oral hearings - February 2021

Final analysis of submissions and drafting the final plan - March - April 2021

Final Plan to Strategy and Policy Committee for approval – May 2021

Attachments

Attachment 1.	Attachment 1 - Summary of informal engagement 🗓 🍱	Page 42
Attachment 2.	Attachment 2 - Draft Cemeteries Management Plan, Mākara,	Page 64
	Karori and Tawa Cemeteries 🗓 🖺	
Attachment 3.	Attachment 3 - Engagement 'plan on a page' 🗓 ื	Page 170

Authors	Bec Ramsay, Manager Open Space and Recreation Planning	
	Shona McCahon, Reserves Planner	
Authoriser	Paul Andrews, Manager Parks, Sports & Rec	
	Claire Richardson, Chief Operations Officer	

Item 3.2 Page 39

Absolutely Positively Wellington City Council
Me Heke Ki Poneke

SUPPORTING INFORMATION

Engagement and Consultation

The summary of engagement to date is attached and has been used to inform the Draft Plan. Attachment 3 summarises the consultation programme including this next stage in seeking submissions on the Draft Plan. Officers will ensure consultation planning details and activities are well coordinated across other Council business units. Timing of the consultation is planned to avoid the Christmas period while enabling delivery of the final plan before the end of the 20/21 financial year.

Treaty of Waitangi considerations

Iwi engagement is a fundamental part of the engagement planning and has begun already with specific dicussions with Taranaki Whānui on the Opau Urupā. Officers will be meeting with Taranaki Whānui in the coming weeks to talk further about a management partnership for their cemetery and to outline next steps and key dates for further involvement in developing a final plan. Council's Tira Poutama-lwi Partnerships team are also providing advice and guidance.

Financial implications

The Draft Plan includes initiatives that are currently unfunded. Section 6 of the Draft Plan outlines key initiatives for implementation of the plan over the next ten years and beyond. The focus in the first three years is the purchase of additional land for cemetery purposes. Officers will work together to explore funding mechanisms available for the purchase of new land and development planning.

Over the next three years there is work identified to gather information and undertake specialist assessment work and reporting to inform masterplans for the Karori and Mākara Cemeteries. Preparation of these plans will enable officers to seek any new funding as required for implementation and any identified change in level of service over time, to be considered in the 2024-2034 Long Term Plan.

Many of the initiatives in the Draft Plan can be carried out over time however this will require prioritisation within existing budgets and work streams.

Policy and legislative implications

The Draft Plan sets out Council's legislative requirements under the Buirals and Cremations Act (1964) and the Local Government Act. Provision of space for cemeteries and cemetery services is an obligation the Council must meet, including regular review of provision and services. The Draft Plan sets the direction for the cemeteries for the next ten years and beyond to ensure both legislative requirements are met and that the Council is managing these spaces alongside the community in a way that protects the significant values associated with a city's cemeteries.

The Draft Plan aligns with and enables implemetation of other Council strategies and policies including the key drivers behind the Draft Spatial Plan (in particular population growth), Te Atakura, Te Tauihu – Te Reo Māori Policy, Our Capital Spaces (Open Space and Recreation Strategy), Our Natural Capital (Biodiversity Strategy) and the Outer Green Belt Reserves Management Plan. The Cemeteries are significant areas for the city's heritage and the Draft Plan outlines how the Council will protect and manage this heritage value.

Risks / legal

Page 40 Item 3.2

Absolutely Positively Wellington City Council
Me Heke Ki Pöneke

There are no risks or legal implications associated with the consultation on the Draft Plan. The policy settings in the plan are aligned to the key areas of legislation as outlined above. Advice has been provided by the Council's legal team on the application of the Reserves Act to the Draft Plan process and content.

Climate Change impact and considerations

The plan identifies the potential for cemetery land to play a role in the resilience of the city and adaptation to climate change through protection and provision of clean water, storm water management and carbon sequestration. There is a proposed policy to consider options for more sustainable practices in delivery of cemetery services. The Draft Plan also describes the Council's role in providing advice and information to people on options for burial and commemoration that have a lower impact on the environment (such as natual burials and use of natural flowers rather than plastic for example).

Communications Plan

The communications plan is part of of the engagement planning.

Health and Safety Impact considered

There are no health and safety implications in the prepration of the Draft Plan and the engagement activities.

Item 3.2 Page 41

Absolutely Positively Wellington City Council
Me Heke Ki Pöneke

Cemeteries Management Plan Review

SUMMARY OF INFORMAL ENGAGEMENT, JULY-AUGUST 2020

Absolutely Positively **Wellington** City Council

Me Heke Ki Pôneke

INTRODUCTION

This report summarises the informal engagement on the Cemeteries Management Plan review, which took place during July and August 2020.

A communications and engagement plan was prepared at the outset of the project. The informal stakeholder engagement was to have happened in April but was delayed until July, due to the Covid-19 lockdown.

The purpose of the informal engagement was to hear the views and knowledge of key stakeholders and a representative sample of the wider community: what does and doesn't work well in cemeteries management, and what people would like to see in future.

The aim was, firstly, to ensure stakeholders were aware of the review project and to publicise the project to the wider community and, secondly, to provide opportunities to participate.

The results of the informal engagement were used to inform the preparation of the Draft Cemeteries Management Plan. Formal consultation on the draft is planned for the latter part of 2020.

Who did we engage with?

Internal engagement within Council departments included: PSR staff in the cemeteries, assets management, urban ecology, environmental partnerships, tree, botanic gardens and rangers' teams; Tira Poutama: Iwi Partnerships; heritage advisors; legal advisors; and property advisors.

External stakeholders included denominational/ cultural groups, the funeral sector, Māori, neighbours, special interest groups, Council reference and advisory groups, community/ residents' associations and community welfare organisations.

How did we consult?

We used the following channels to publicise the review project.

- Let's Talk page, with an online survey and a Quick Poll, linked from other relevant pages on WCC website
- This Week in Wellington (27 July)
- Facebook posts (7,906 views)
- Posters at libraries, community centres and council facilities
- Residents and Progressive Associations newsletter
- Direct email invitation to participate to 70 stakeholders/stakeholder groups.
- Direct letter via post to immediate neighbours.

We asked for feedback and suggestions about the way people use the cemeteries, what they value about them and what services and facilities they would like to see at the Council's cemeteries.



130 responses to the online survey

39 responses to the quick poll

26

direct engagement via meetings or written submissions

Absolutely Positively Wellington City Council

Me Heke Ki Põneke

MAIN THEMES & ISSUES

Type of environment: feedback consistently supported the view that cemeteries should be peaceful, tranquil, respectful places where nature and green space is a key feature.

Respect and choice: choice to enable personal beliefs and preferences is important, including having interment and memorial options, and freedom to decorate graves.

Physical accessibility: getting to some graves is difficult due to topography and uneven surfaces, especially for the elderly. Access to Mākara Cemetery and the lack of public transport is also an issue for some.

Online accessibility: better (online) access to cemetery records and mapping for those interested in family history is in demand. Also, some interest in 'virtual' access to view the cemetery and family graves online. The funeral sector consistently wanted access to an after-hours online booking system.

Heritage protection: the history and character of the older cemeteries attracts visitors in its own right. Protecting that heritage is important but expectations vary about the standard of maintenance.

Maintenance standards: people think that cemeteries should be places of respect for the dead but have widely ranging views about what that means in terms of maintenance standards. There is concern that graves are unkempt and deteriorating, and an expectation that the Council should be responsible for their upkeep.

Graveside maintenance: gravesites are often not maintained because families are unaware of their responsibility to do so, are far away or are no longer traceable. Views vary about the standard to which old gravesites should be maintained but the majority support at least some maintenance. Council should take some role in gravesite maintenance to protect the heritage. More guidance on how best to maintain graves is required.

Tree management: trees are an important amenity feature in the cemeteries, but improved tree management is required due to the damage trees inflict on graves, most particularly at the Tawa and Karori Cemeteries.

Recreational use of cemeteries: people are increasingly visiting the cemeteries for recreational reasons, mostly for walking, exercising the dog, interest in heritage/ family history or relaxation. In general, recreation is considered acceptable provided it is compatible with maintaining a peaceful and respectful atmosphere. Animals, bike riding and consumption of food in cemeteries are activities that some see as inappropriate.

Events: there are mixed views about whether events such as concerts are appropriate, and these are not a priority. However, an annual karakia event of remembrance at the cemeteries has been suggested, perhaps during Matariki.

Wayfinding and interpretation: there is demand for improvement so people can more easily find plots, explore and learn about the heritage, in particular at Karori Cemetery.

Cemetery capacity and re-use of graves: the idea of re-using graves to reduce future demand for more cemetery land is controversial, with a wide spectrum of views that reflect a range of personal and cultural beliefs. However, the majority either disagree with the concept of re-use or feel that it should only happen after 80-100 years.

Resources: more money and effort are required to manage and maintain the cemeteries, especially to protect the historic heritage.

THE ONLINE SURVEY

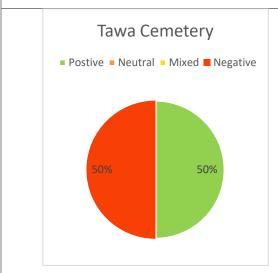
The following section summarises the survey results.

Absolutely Positively Wellington City Council
Me Heke Ki Pöneke

Experience of our Cemeteries

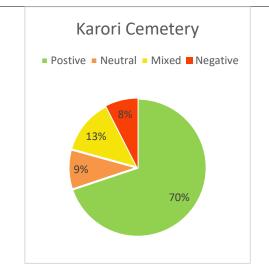
These were free text questions, which simply asked for comments. Sentiment analysis of the language used indicates general perceptions of each cemetery.

What was your experience of visiting Tawa / Karori / Makara Cemetery?



Interesting but poor upkeep.

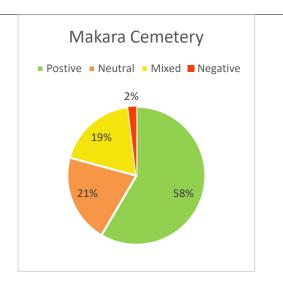
(2 respondents)



Appreciation of the history, interest, birdlife and walking opportunity.

Adverse comments about poor maintenance and poor state of the graves, tree damage, difficult access and associated safety issues, poor signage, and difficulty in wayfinding and locating plots.

(93 respondents)



Appreciation of the setting, peace, and general standard of maintenance.

Adverse comments about being bleak and exposed, rubbish on fences and in vegetation, difficulty seeing the road entrance, and some difficult access to graves.

(53 respondents)

Absolutely Positively **Wellington** City Council

Me Heke Ki Pōneke

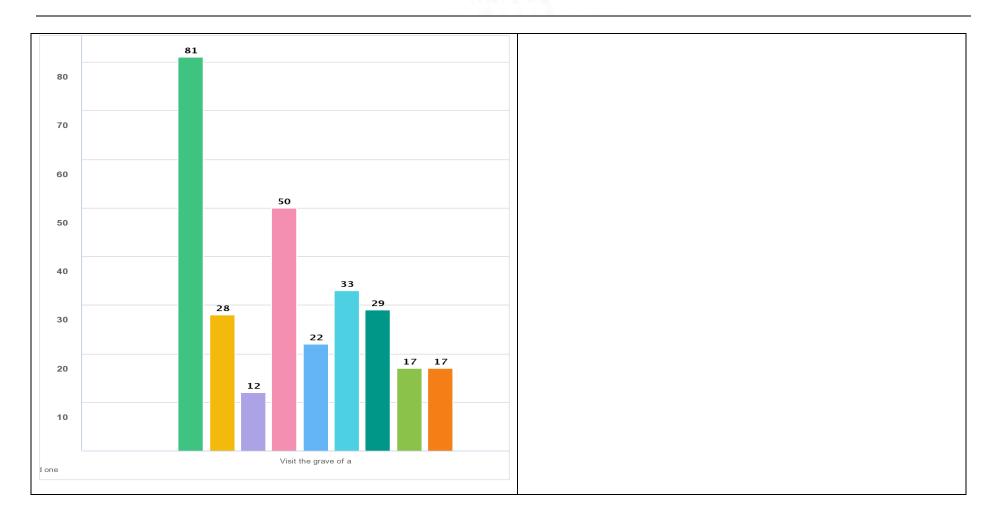
Absolutely Positively Wellington City Council
Me Heke Ki Pöneke

Reason(s) for past cemetery visits

What were the reason(s) for your visit? (please tick all that apply) On average, respondents selected two options. Of the total number of reasons selected: 42% were related to bereavement ■ 52% were related to leisure / recreation > Of these, 17% related to historical/heritage interests Question options (Click items to hide) Attend a funeral, burial or interment of ashes Visit the grave of a loved one Arrange a funeral or burial Exercise Research family or general historical records Relax
Go on a heritage tour Other

Absolutely Positively **Wellington** City Council

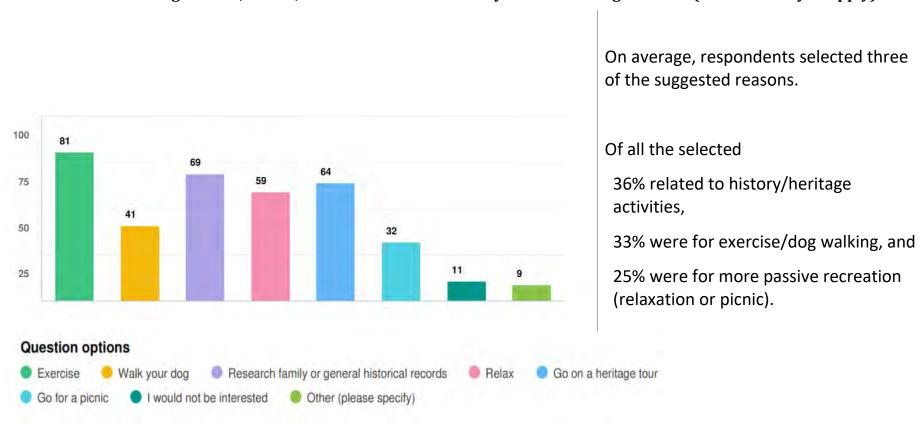
Me Heke Ki Põneke



Absolutely Positively Wellington City Council
Me Heke Ki Pöneke

Reasons to visit a cemetery other than to visit a grave

There are many different reasons people visit cemeteries beyond visiting the grave of a loved one. In the future, would you be interested in visiting Mākara, Karori, or Tawa cemeteries for any of the following reasons? (select as many as apply)



Absolutely Positively **Wellington** City Council

Me Heke Ki Põneke

Absolutely Positively Wellington City Council
Me Heke Ki Pöneke

Awareness of key facts

Plots in Perpetuity	Responsibility for gravesite care
64% aware that plots are owned by families in perpetuity (i.e. forever).	60% aware that family members of the deceased are responsible for the upkeep of graves and headstones.
	Comments
	 Families don't understand their responsibility and need better information
	 It is unfair if families are liable for damage and debris from adjacent tree planting.
	Sad to see plots deteriorate - keep the social history.
Historical significance	Unaware
80% were aware that Karori and Tawa Cemeteries	10% were aware of none of these.
have been identified as places of significant historical	
interest (dating back to the nineteenth century and housing the graves of three Prime Ministers).	
,	
(Note: this result may reflect the high proportion of	

Absolutely Positively Wellington City Council

Me Heke Ki Põneke

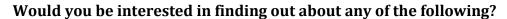
respondents from the Karori area.)	

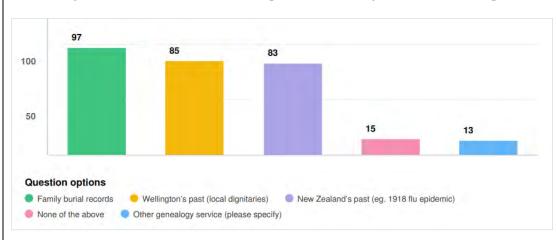
STRATEGY AND POLICY COMMITTEE

22 OCTOBER 2020



Cemetery records - information about the past





Please rank your interest in the cemetery records services from 1-5, with 1 being the most important.

Family burial records (60)

New Zealand's past (e.g. 1918 flu epidemic) (39)

Other genealogy service (specified above) (33)

Wellington's past (e.g. local dignitaries) (30)

(Note: people who participated in the survey may have had more interest in these topics than in the wider community.)

Growing interest in family history/genealogy

(also observed by cemetery staff)

Other suggestions

Make records freely available online together with:

- > Better plot location information and
- > Photographs of graves.

Have information about particular communities (e.g. Italian)

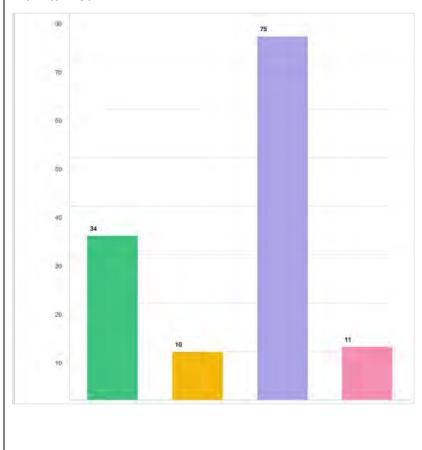
Have an online genealogical question and answer service

Cross-reference cemetery records to other sources such as 'Papers Past'.



Appearance of graves

What is your preference for how graves should look and be maintained?



60% favour something in between keeping graves looking new and clean and letting graves become aged and overgrown

Comments

Inscriptions on graves need to be readable (this the most frequent and consistent comment)

Some felt strongly that graves should be kept well maintained as a sign of respect for the dead

Other acknowledged that people have different views on this so there shouldn't be one rule.

Requests for guidance on how to clean graves and suggestions to have volunteer groups do maintenance.

Perhaps the Council could maintain all graves, take out insurance to cover damage and set plot fees to reflect the costs?


Absolutely Positively Wellington City Council
Me Heke Ki Pöneke



Built heritage

It is costly to maintain and restore grave sites. If the Council had to prioritise work to protect the built heritage of the grave sites, how would you rank the following factors in order of importance (1 being the most important and 4 the least important)

Are there any other works which you feel are important to protect the built heritage of the Council's cemeteries?



Priorities

Tree removal where roots are causing damage (88)

Maintaining a representative sample of graves from different eras and cultures (59)

Graves from historically significant events (e.g. Tangiwai disaster) (32)

Maintaining graves of famous people (20)

Comments

Allocate money to historic sites and building

Protect the landmark vaults at Karori better

Track down families, tell them about their graves and how to care for them

Have an online system for families to register their interest in caring for plots.

Enabling people to see and learn about the built heritage will help protect it.

> better access to graves,

Absolutely Positively **Wellington** City Council

Me Heke Ki Pōneke

> better wayfinding,
> more interpretation
> encourage people to tell 'their stories' of the cemetery.

Absolutely Positively Wellington City Council
Me Heke Ki Poneke

Importance of amenities and features in our cemeteries

Imagining what the future of cemeteries could look like, how important are the following amenities in cemeteries for you?		How important is it to you that we develop cemeteries that allow for the following?	Keep peaceful respectful atmosphere. Mixed views on what is / is not appropriate	
Peace and quiet Nature	Most important	Contemplation Green spaces	Find out what is acceptable to different cultures. Eating food in a cemetery is repugnant.	
Footpaths Green spaces Shelter and seating Trees for shade and shelter Linked to walking and biking routes Sculptures Play areas	Least important	Walking Heritage tours Picnics Biking Venue hire for weddings and special occasions Outdoor performances	Recreation is OK as long as: respectful doesn't undermine main function and grieving. Weddings/parties: inappropriate a good idea Picnics/play/outdoor performance: inappropriate Outdoor performance could be compatible with respect Discourage biking.	

Absolutely Positively Wellington City Council

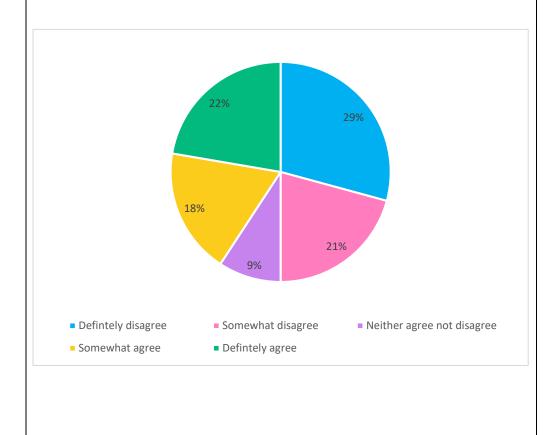
Me Heke Ki Põneke

	Love the heritage tours

Re-use of graves

Absolutely Positively
Wellington City Council
Me Heke Ki Pöneke

Future graves should be re-used, provided original burial records are preserved



Comments

Doesn't feel right / abhorrent / be against some customs and beliefs.

OK provided idea is for new graves only and by prior agreement.

Re-use by family members preferable.

Use ossuaries, as done overseas.

Potential to reduce cost of plot purchase.

Consider other ways to save space, including more cremation and ash walls, vertical plots.

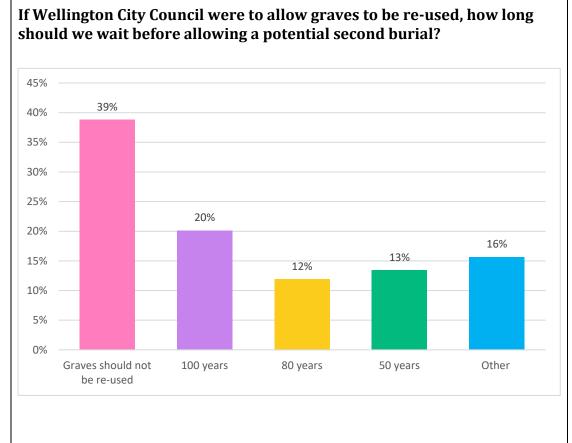
Would lose historic character of cemeteries. Accurate records vital.

Unsure what would be involved.

Not practical.



How long before re-using graves?



Comments (under 'Other')

'Not an option' $\leftarrow \rightarrow$ 'as soon as possible'

Similar to UK 99-year lease policy

Unsure of the science as to when remains could be practically and safely removed - need more information.

What would happen to the disinterred remains?

Leave as is unless there is a need for re-use at the time

Offer a range of choices, with different prices

Absolutely Positively Wellington City Council
Me Heke Ki Pöneke

Item 3.2 Attachment 1



Who were the survey respondents?

Ethnicity - majority identified as NZ European / Pakeha

Just over a quarter of respondents lived in Karori, reflecting a level of local interest in Karori Cemetery.

QUICK POLL

A quick poll, channelled through Facebook, was run for 10 days to gauge public opinion on plastic decorations in the cemeteries. The question was:

Many people like to place tributes on the graves of their loved ones, but the decorations can blow away, creating rubbish and causing pollution. We'd like to ask you - Should plastic decorations be banned from the city's cemeteries?

The poll attracted 38 votes: 58% answered yes, 39% answered no, and 3% were unsure.

While a majority were in favour, feedback expressed concern about a ban, reflecting a view that if families have paid for a grave site, they should be able to decorate it as they wish. Issues with decorations being removed from graves was also mentioned.

Item 3.2 Attachment 1

STRATEGY AND POLICY COMMITTEE 22 OCTOBER 2020

Absolutely Positively **Wellington** City Council


Me Heke Ki Põneke

Absolutely Positively **Wellington** City Council
Me Heke Ki Pöneke

October 2020

Draft Cemeteries Management Plan

Mākara, Karori and Tawa Cemeteries



The draft strategic and management plan for Mākara, Karori and Tawa cemeteries aims to ensure we can meet the short and long-term needs of our growing city.

Absolutely Positively **Wellington** City Council

Me Heke Ki Pôneke

Absolutely Positively **Wellington** City Council Me Heke Ki Pöneke

1. Contents

		ABOUT THIS PL	
>	1.1	Purpose and sco	pe
>		Legislative and strategic framewo	ork
	1.2.1	Reserves Act	7
	1.2.2	Relationship with Mana Whenua	
>	1.3 9	The Council's Cemeter	
	1.3.1	Tawa Cemetery	9
	1.3.2	Karori Cemetery	9
	1.3.3	Mākara Cemetery	. 10
	1.3.4	Issues and Opportunities	. 11
>	1.4 12		ıds
>	1.5 13	Governance and expert	ise
>	1.6 13	Plan struct	ure
3.	2 14	VISI	ON
>	2.1 14	Vis	ion
	2.1.1	Key Values	. 14
	2.1.2	Goals	. 14
4.	3 15		ES
>	3.1 15	Land administration and provisi	ion
	3.1.1	Objectives	. 15
	3.1.2	Policies	. 15
>	3.2	Customer serv	ice
	17		
	3.2.1	Objectives	. 17
	3.2.2	Policies	. 17

Absolutely Positively **Wellington** City Council

Me Heke Ki Põneke

>	3.3 24		Heritage
	3.3.1	Objectives	24
	3.3.2	Policies	24
>	3.4 30		Visitor experience
	3.4.1	Objectives	30
	3.4.2	Policies	30
>	3.5 33	Comn	nunity and partnership
	3.5.1	Objectives	33
	3.5.2	Policies	34
>	3.6 36		Resilience
	3.6.1	Objectives	36
	3.6.2	Policies	36
5.	4 39	CEMETERY-SPECIFIC PC	LICIES AND ACTIONS
>	4.1 39		Tawa Cemetery
	4.1.1	Landscape character and amenity planting	39
	4.1.2	Heritage recognition and protection	39
	4.1.3	Graves and monuments	40
	4.1.4	Visitor experience	40
	4.1.5	Community and partnerships	40
>	4.2 43		Karori Cemetery
	4.2.1	Land administration	43
	4.2.2	Landscape character and amenity planting	43
	4.2.3	Natural environment	45
	4.2.4	Heritage recognition and protection	47
	4.2.5	Graves and monuments	48
	4.2.6	Buildings, Infrastructure and facilities	
	4.2.7	Visitor experience	
	4.2.8	Community and partnerships	
>	4.3 57		Mākara Cemetery
	4.3.1	Land administration	57
	4.3.2	Landscape character and amenity planting	57
	4.3.3	Natural environment	59
	4.3.4	Heritage recognition and protection	59
	4.3.5	Visitor experience	60

Absolutely Positively **Wellington** City Council

Me Heke Ki Pôneke

	4.3.6	Community and partnerships	61
6.	5 66	l	RULES FOR PUBLIC USE
>	5.1 66		Rules overview
>	5.2 66		Objective
>	5.3 66		Policies
	5.3.1	Cemetery customer services requiring permits or bookings	66
	5.3.2	Allowed Activities	
	5.3.3	Prohibited Activities	
7.		Trombiled Activities	
>			Funding and priorities
	71		3 • • • • • • • • • • • • • • • • • • •
	6.1.1	General Policy Actions	71
	6.1.2	Tawa Cemetery Actions	74
	6.1.3	Karori Cemetery Actions	75
	6.1.4	Mākara Cemetery Actions	79
	6.1.5	Summary of New Initiatives	81
8.	7 82		APPENDICES
>		Appendix I82	Glossary
>		Appendix IIStrateg	gic and Statutory Context
>		Appendix III	Historical context
	Chronolo	gy of Tawa, Karori and Mākara Cemeteries	87
	Brief hist	ory of Tawa Cemetery	89
	Brief hist	ory of Karori Cemetery	90
	Brief hist	ory of Mākara cemetery	91
>		Appendix IVMaintenance and repair philosophy fo	r graves and monuments
>		Appendix VCategories of g	raves at Karori Cemetery

Absolutely Positively Wellington City Council
Me Heke Ki Poneke

1 About this plan

1.1 Purpose and scope

Wellington City Council (the Council) manages four cemeteries: Tawa, Bolton Street, Karori and Mākara (see 1.3 for a brief overview).

Cemetery and cremation services are an essential part of the Council's functions and infrastructure. Under the Burials and Cremations Act, the Council has responsibilities and functions to provide for burials, manage cemeteries and keep cemetery records. Under the Local Government Act, Councils are also required to periodically assess provision of cemetery and cremation services including the current and future demand and the quality of services.

The Council provides and manages land and infrastructure for its cemeteries. It also provides customer services to the bereaved, funeral sector and members of the public by handling bookings, information enquiries and carrying out burials and cremations.

The cemeteries are important places of commemoration. They are also valued public open spaces with amenity, heritage, natural and recreation values. A cemeteries management plan is required to:

- ensure there is adequate future provision of cemetery land and infrastructure,
- quide the management and ongoing maintenance of the city's cemeteries, and
- inform the Council's financial planning of resourcing requirements.

This *Draft Cemetery Management Plan* has been prepared to provide a consistent policy, management and decision-making framework for the Council to manage the following:

- Mākara, Karori and Tawa Cemeteries
- cemetery records including those of Bolton Street Cemetery²; and
- any other cemeteries or burial grounds for which the Council becomes responsible.

This plan is intended to span the 10-year period from 2020 to 2030 but within the context of a longer-term 20 to 50-year timeframe.

The plan sets the general policy direction about how the cemeteries are run and the land managed but is not a detailed operational, staff or asset management plan.

1.2 Legislative and strategic framework

This Cemeteries Management Plan fits within a broad framework of strategic, statutory and regulatory and strategic policies. The main documents are described in Appendix II, Strategic and Statutory Context.

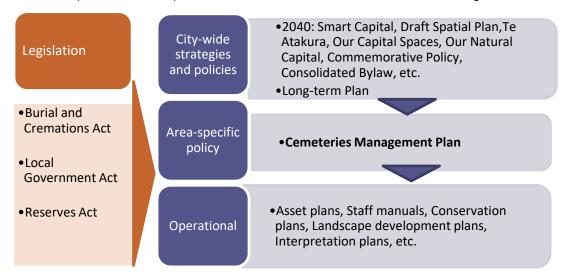
As explained above the Council has statutory requirements is must meet in providing and managing its cemeteries. Also important is the Council's own strategic framework which sets the broad direction on the way the Wellington City will develop. Key strategies include *Wellington Towards 2040: Smart Capital* and *Planning for Growth* which focus on projected population growth. Within this context, the cemeteries are an essential part of the City's infrastructure and must be planned to ensure sufficient capacity for the growing population. The Council has also developed in recent years strategies that address climate change, resilience and the need for sustainability in the broadest sense, including *Te*

² Bolton Street Cemetery, is otherwise managed under the *Botanic Gardens of Wellington Management Plan*

Absolutely Positively Wellington City Council Me Heke Ki Poneke

Atakura First to Zero, Wellington's Blueprint for a Zero Carbon Capital and the Wellington Resilience. Strategy. There are various way in which the cemeteries management can contribute to these aspirational strategies.

The relationships between this plan and the other documents are shown in the diagram below.



1.2.1 Reserves Act

This management plan has not been prepared under the Reserves Act because the land within Karori and Mākara cemeteries is not classified as reserve under the Act except for two land parcels at Karori Cemetery, comprising approximately 1.5 hectares. These are local purpose reserves and a management plan is not required for local purpose reserves.

Tawa Cemetery is a historic reserve, which means a management plan under the Act is required for it. It is already covered under the Council's *Suburban Reserves Management Plan* but the only specific policy about the cemetery in that plan is to classify it as a historic reserve. This has now been done. Tawa Cemetery is included in the scope of this plan, to ensure that its special values are provided for in more detail and that there will be a consistent approach to managing the Council's cemeteries.

Note: Bolton Street Cemetery is also a historic reserve under Reserves Act. Detailed policies for its management are already contained in the *Botanic Gardens of Wellington Management Plan*.

Where there is a conflict between the policies in this plan and the above reserve management plans, the latter will have precedence.

1.2.2 Relationship with Mana Whenua

Wellington City Council recognises the importance of the mana whenua³ relationship and has formal memoranda of understanding (MOUs) with Taranaki Whānui ki Te Upoko o Te Ika (Taranaki Whānui) and Te Rūnanga o Toa Rangatira Incorporated (Toa Rangatira), based on the following principles:

- **Partnership:** Acting reasonably, honourably and in good faith to ensure the strategic relationship has integrity and respect, in the present and for the future of Wellington
- **Participation:** Recognising that both parties can contribute, for mutual benefit, in deciding the future of the city working towards and achieving the parties' visions; and
- Protection: Actively protecting the taonga of Taranaki Whānui and the taonga of Ngāti Toa Rangatira and safeguarding cultural concepts, values and practices to be celebrated and enjoyed for all Wellingtonians.

³ Mana whenua means customary authority exercised by an iwi or hapu in an identified area.

Absolutely Positively Wellington City Council

Me Heke Ki Põneke

The Council has a responsibility to take into account the principles of the Treaty of Waitangi and to improve opportunities for Māori to contribute to local government decision-making processes.

Under the memoranda of understanding, each party recognises the authority of the other to exercise their responsibilities – kāwanatanga (governance) by the Council and rangatiratanga (customary authority) and kaitiakitanga (guardianship) by tangata whenua.

This draft plan is intended to reflect these above principles including, in particular, the key relationship understandings recognised in the MOUs in relation to Council planning and policy processes and to culture and heritage. Officers will continue to work with iwi to incorporate the Māori world view and concepts into the management and project work as appropriate. The Council is currently working on implementing the 2018 Te Tauihu – te reo Māori Policy which will help inform naming and interpretation processes and partnerships with iwi and the wider community.

1.2.2.1 Opau Urupā

The land for Opau Urupā was set aside for Taranaki Whānui ki Te Ūpoko o Te Ika in its Treaty settlement in 2009. Close to the wild west coast of Mākara, the site holds particular significance to Taranaki Whanui, due to its connections with past settlement and the abundant seafood resources of the coast. The urupā is vested in the Trustees of Port Nicholson Block Settlement Trust (PNBST) as a Māori Reservation and there is a protective covenant over the land. The urupā occupies a site of some 3.9 ha of steep hill country along Makara Road. The urupā was opened in September 2017 and currently has two interments. The site has 25 carparks and is accessed from Makara Road up a hill along some 400 metres of chip-sealed road. The urupā has a capacity of between 700 and 1050 standard burials along with ash burial spaces. The Memorandum of Understanding between the Council and Port Nicholson Block Settlement Trust states that the Trust and Council will work together to establish the Mana Whenua urupā provided for through the Settlement Act.

Me Heke Ki Põneke

1.3 The Council's Cemeteries

The Council manages four cemeteries – Mākara Cemetery, Karori Cemetery, Tawa Cemetery and Bolton Street Cemetery. The Bolton Street Cemetery was closed in 1892. It is an historic reserve and is managed as a botanic garden under the *Botanic Gardens of Wellington Management Plan*.

1.3.1 Tawa Cemetery

A small closed cemetery, which is classified as a historic reserve (see 1.2.1, Reserves Act).



First burial 1867. Land acquired 1861 Closed in 1978

19 kilometres from centre of Wellington

0.1 hectare area, all in cemetery use

Approximately 50 total interments – all burials.

Originally the churchyard of St Peter's Anglican Church on Main Road, Tawa. The church was later moved to another site.

Today, the cemetery retains something of its original country churchyard character. It is an archaeological site, with significant heritage.

1.3.2 Karori Cemetery

This cemetery is nearly full. The cemetery office is located here as well as the crematorium and two chapels.



First burial 1891. Land acquired 1890.

5 kilometres from centre of Wellington, on Karori Road

35.5 hectare area

86,490 total interments (burials and ashes)

A limited number of ash plots remain. Burials or ash interments into existing family plots only.

An archaeological site, significant for its heritage. Has a mature landscape, including large tree. Increasing walking and other recreational use. Genealogical research has risen in recent years.

Absolutely Positively **Wellington** City Council

Me Heke Ki Põneke

1.3.3 Mākara Cemetery

The main operational cemetery, where most burials and ash interments take place, including natural burials. Remaining capacity about 45%.



First burial 1965. Land acquired 1951 & 1955

10 kilometres from centre of Wellington, near Mākara Village

84 hectare area. 10 hectares currently in cemetery use

12,800 total interments (burials and ashes)

A lawn cemetery: – graves maintained in mown grass and marked by headstones or plaques. Used by locals for walking.

A chronology of the main developments in the three cemeteries and a brief history of each is contained in Appendix III.

Absolutely Positively Wellington City Council
Me Heke Ki Pōneke



The Wellington City Council manages four cemeteries and works in partnership to support Taranaki Whānui in managing the Opau Urupā.

1.3.4 Issues and Opportunities

This management plan has been prepared at a critical point in planning for the future provision and management of the Council's cemeteries. Key issues and opportunities addressed in this plan include the following.

Cemetery capacity and land development: Karori Cemetery has effectively reached its capacity. Mākara Cemetery will be reaching overall capacity for various types of interment from 2038 and some denominational areas will reach capacity sooner. Therefore, the Council needs to urgently acquire land for expansion and begin to develop the land to ensure it is ready for use when required.

Functional and efficient use of land: Most interments are in perpetuity, which means the Council has an ongoing and ever-increasing liability, as it must continue to maintain and provide public access to existing graves and keep providing more land. Options for using space more efficiently need to be considered, including offering graves for re-use after a period, whilst continuing to offer burial options that cater for people's diverse beliefs and customs around death and burial.

Karori Cemetery status: once this cemetery is full, its future management needs to be planned. Certain cemetery-related operations will still continue, including cremations and chapel hire. However, there is growing interest in its significant cultural and heritage values and there is the opportunity to manage it as a historic reserve and classify it accordingly under the Reserves Act.

Heritage protection: Karori and Tawa Cemeteries are archaeological sites and are significant for their heritage values. Those values need to be recognised, managed and protected.

Absolutely Positively Wellington City Council

Me Heke Ki Pôneke

Natural environment: the developed parts of the cemeteries are interwoven with more natural areas, including streams at Karori and Mākara. These areas need to be managed for their biodiversity values and ecosystem services, alongside their amenity value.

Gravesite management responsibilities: There is public concern about the deteriorated condition of many graves in the two older cemeteries and the Council's level of investment in these cemeteries. However, it is often not realised by families that they are responsible for gravesite maintenance. As time passes, families tend to maintain graves less frequently, whilst at the same time the graves gain in heritage value. There are expectations that the Council will protect that heritage even though it is, strictly speaking, the responsibility of families and would come at an added cost to the Council (and therefore the wider community).

Gravesite decoration: placing tributes and decorations on graves is important to grieving families but they tend to blow away after a time, creating rubbish and causing plastic pollution.

Deferred maintenance of older cemeteries: the condition of graves and some other heritage features at the Tawa and Karori Cemeteries have deteriorated, particularly due to damage from vegetation growth. Heritage conservation and tree management planning is required for both cemeteries followed by significant additional resourcing for implementation. Compliance with the archaeological requirements of the *Heritage New Zealand Pouhere Taonga Act* 2014 will also need to be managed for these two cemeteries.

Recreation use and role of cemeteries within the wider open space network: the cemeteries are valued as places of quiet and tranquillity, with historic interest, and are becoming more popular for recreational activities such as walking and running. There is potential for them to be destinations within the Council's open space networks but recreational use must be appropriate to the primary cemetery function, in particular an atmosphere of respect for the dead and support for grieving families.

Cemetery records and genealogy: some historic cemetery records are at risk and are not easily accessed by the public because they are in paper-only form. Increasing interest in genealogy is generating increasing numbers of time-consuming enquiries because of the limited online access. A current project to digitise all records, link records to GIS data and make fully available through a new online Cemetery Management System will make the records more secure and enable direct online access

Volunteer / community involvement: there is increasing community interest in the heritage at the cemeteries and interest in helping with its protection and recognition. More community involvement could aid cemetery management but volunteer effort needs to be carefully managed as many of the heritage features are fragile and subject to the family ownership issue mentioned above.

Financial investment: new investment in the cemeteries will be required over the next decade to provide for land acquisition and development, catch up on delayed tree maintenance and better manage the heritage values, fabric and archaeological requirements.

1.4 Cemetery trends

There are a number of trends that are typically influencing cemetery management nationally and world-wide which provide a context for managing Wellington's cemeteries.

Capacity, land use and resourcing: population growth sees growing demand for cemetery space, requiring capital expenditure on acquiring and developing more land. Traditionally in many places graves are held in perpetuity which means that the demand for additional cemetery space is continual in the long-term as cemeteries fill up. People prefer to have cemeteries within easy reach but it can be difficult to find suitable land that is affordable closer to communities. In some countries where there is limited land, new approaches are happening to increase capacity within existing areas such as reusing graves. Funding cemeteries is an issue world-wide, given that there is a once-off charge for graves that must be maintained for decades at least, or in perpetuity.

Absolutely Positively Wellington City Council
Me Heke Ki Pöneke

Annual burials and cremations in Wellington City are projected to increase from 200 burials and 700 cremations a year between 2013-2018 to 400 burials and 1200 cremations by 2038.

New burial methods: There is increasing worldwide research and interest in interment methods that are seen as being more environmentally friendly and sometimes cost-saving. Locally, demand for natural burials is increasing – for example, of all Wellington burials the proportion of natural burials increased from 7% in 2008 to 12% in 2017. Alternative methods that are emerging include cremation by rapid composting or water resomation, use of biodegradable urns for ashes. Where land availability is an extreme issue, space-saving options are being developed including scattering ashes at GPS-recorded locations at sea and developing vertical cemeteries in multi-story buildings that reduce the spatial footprint.

More self-help: more families are seeking to make their own burial and cremation arrangements directly with cemeteries and run their own funerals. This may be motivated by religious and cultural practices, changing preferences or by a need to save on cost. ⁴

Recreational use of cemeteries: changing attitudes in many countries are seeing cemeteries being used for recreational activities instead of being places that people used to avoid. Most commonly people visit cemeteries to walk and enjoy the peaceful environs. Increasing interest in genealogy and the history in the cemeteries is another drawcard. In some places opportunities to 'harness' the history have been developed so that people have a quite interactive experience of a cemetery. For example, through guided tours, digital mapping apps, 360-degree virtual tours – even concerts and movie nights. Some of these activities as well as hiring out cemetery facilities for non-cemetery activities are being used as a way of generating revenue.

Community involvement: 'Friends of cemeteries' groups are increasing in New Zealand and worldwide, often motivated by interest in and a desire to protect the heritage that cemeteries contain but also by the increasing value communities are placing on cemeteries as pleasant places to visit. These groups have a significant role in helping with cemetery management, thereby stretching resources further through voluntary activities.

1.5 Governance and expertise

The cemeteries are managed under the Parks, Sport and Recreation Business Unit of the Council's Customer and Community Group. The Cemetery Manager runs a team that carries out the day-to-day operation of Karori and Mākara Cemeteries. Tawa Cemetery is currently maintained under the city-wide parks and reserves maintenance programme.

Staffing is an operational matter, not governed by the policies in this management plan. However, it is noted here that a range of skills and attributes will be required to implement the policies in this plan. Historically, there was a larger cemetery team in which each person had a specific, single-focus role (e.g. crematorium operation, gardening, general maintenance, chapel operation, records management). Those roles were later amalgamated into a multi-focused cemetery technician role. The cemeteries team needs cover skills in administration, practical building and landscape maintenance, and people skills, particularly the empathy and respect required when assisting at burials and cremations. The variety of work in this role is advantageous because (i) staff are better able to fill in for each other during absences and (ii) the work is varied and interesting, which encourages staff to stay in their jobs.

In implementing some of the policies in this plan, it will be necessary to ensure that the following additional expertise is available from time to time or on a regular basis:

Heritage, including archaeological and heritage conservation, advice

 $^{4\ ^4}$ New Zealand Law Commission (2015). R134 Death, Burial and Cremation: A new law for contemporary New Zealand

Absolutely Positively **Wellington** City Council Me Heke Ki Pōneke

- Tree management
- Horticulture
- Wayfinding and interpretation.

1.6 Plan structure

This plan is structured from the general to the area specific as follows:

- Part 2: Vision and goals for all the cemeteries covered by this plan
- Part 3: General Objectives and Policies, applicable to all the cemeteries covered by this plan
- Part 4: Cemetery-specific objectives and policies
- Part 5: Rules.

Absolutely Positively Wellington City Council
Me Heke Ki Pōneke

2 Vision

2.1 Vision

Wellington's cemeteries are recognised places of guardianship and remembrance where we support our bereaved, treasure our heritage and experience peace and tranquillity.

2.1.1 Key Values

The vision is based on recognising and respecting the following key values associated with cemeteries

- Spiritual Enduring places of rest for the deceased where the rituals of death are carried out with respect
- Emotional Places where the bereaved feel supported in farewelling and remembering
 their dead
- Heritage Historic places that hold individual and collective stories of our past
- LandscapeA tranquil setting where restorative nature is interwoven with built features.
- Community Places of meaning and interest that people like to visit, explore and care for.

2.1.2 Goals

- Statutory
 - Public health and record keeping functions are fulfilled.
- Cemetery services
 - Respectful and culturally sensitive burial, cremation and memorial customer services are delivered to high quality standards.
- Sustainability
 - Long-term cemetery needs are provided for and cemetery land and facilities managed to achieve a balance between community need, environmental impact and economic cost.
- Managing key values
 - Cultural, emotional, heritage, landscape and community values are protected and enhanced.
- People and place
 - The close connection that people feel for cemeteries is recognised and supported.

Absolutely Positively Wellington City Council
Me Heke Ki Pöneke

3 General Policies

3.1 Land administration and provision

3.1.1 Objectives

- 1. To administer and manage cemetery land and facilities in a manner that reflects their purpose and protects site values relevant to the vison in this plan.
- 2. To ensure future cemetery provision is adequately planned and provided for.

3.1.2 Policies

3.1.2.1 Land status

- 1. Designate the cemeteries covered by this management plan for cemetery / crematorium land use in the Wellington District Plan, with an underlying Natural Open Space Zone appropriate for managing the open space values and associated activities.
- 2. Close cemeteries under the Burial and Cremations Act once they reach capacity to signify that they are no longer fully operational.
- 3. Classify closed cemeteries as historic reserves under the Reserves Act to recognise and protect the historic heritage contained within the cemeteries.

Explanation

Appropriate district plan designation and zoning is required to ensure that the cemetery land and associated land use is recognised in statutory documents and considered in consenting under the Resource Management Act. The district plan is currently being reviewed and will be revised according to new national planning standards. There are no cemetery designations in the existing plan but it would be useful for setting land use parameters on cemetery development and operation, including for any closed cemeteries, where activities like burials and disinterments can still occur. Currently, all three cemeteries are zoned Open Space B (Natural Environment), which applies to land valued for its natural character and informal open spaces and generally applies to areas where there are minimal structures and largely undeveloped areas, although the cemeteries contain many small-scale structures and some sizeable buildings. The Natural Open Space Zone under the new standards appears to be the most appropriate, given the need to recognise that the cemeteries are managed as public open spaces suitable for passive recreation as well as for cemetery purposes, with heritage and natural environment values important for both types of use.

Once a cemetery reaches full capacity, the general focus of ongoing management shifts towards maintaining existing gravesites, even though some cemetery operations can continue, such as extra interments in family plots or, as at Karori Cemetery, the continued operation of the crematorium. As time passes the gravesites gain in historic value. Together, closure and historic reserve classification recognise the shift in emphasis towards heritage management.

When cemetery land is acquired, there is often more land than is immediately required and land within the purchased block may be unsuitable or surplus to requirements. Some areas will be held for future development or managed to provide a setting for the cemetery. These areas may be managed by leasing out for grazing.

3.1.2.2 Cemetery capacity and planning

1. Ensure sufficient future cemetery capacity by continuing to monitor demand for different types of interment and periodically review forward planning against current and predicted trends.

Absolutely Positively Wellington City Council

2. Investigate the feasibility of interment methods that are more space-efficient than traditional burials and offer as options if acceptable to the community and there is demand.

Actions

- a) Investigate cemetery expansion options and acquire land suitable for cemetery use, to ensure adequate future capacity in Wellington city, invoking the Public Works Act for compulsory acquisition if necessary.
- b) Provide for ongoing investment in developing land held for cemetery purposes through the Council's Long-Term Plan.

Explanation

Predicted cemetery requirements indicate that the Council needs to acquire land to meet future demand. Karori Cemetery is already nearly full, with room for burials only into existing family plots and a limited number of new ash plots. Investigations in 2018 revealed that nearly all the remaining land at Mākara Cemetery is unsuitable due to being too steep (>170 gradient), unstable, flood-prone or not safely accessible. Only a 1.5 hectare area is suitable but is too small to justify the cost of bridging an intervening gully. Consequently, Mākara Cemetery, as it is currently laid out, is expected to reach overall capacity for ash plots from around 2038 and burial plots from around 2047. However, some new areas will need to be developed before then as some existing denominational areas will reach capacity sooner and new denominations and cultural groups are likely to request space.

The Council is investigating the suitability of private land which could potentially meet the city's cemetery needs well into the future. Land suitability is assessed against various geotechnical, hazard, ecological, accessibility, archaeological, heritage and planning feasibility factors. If the land at Mākara proves unsuitable, the Council will look for another site to develop a completely new cemetery, although suitable land is not easy to find in Wellington. Once suitable land is identified, at least a decade is required to undertake the purchase, master planning, consenting and development of built and green infrastructure ready for use when needed.

Different interment types and techniques use different amounts of space. For instance, the area of a standard ash plot is about 16% that of a standard burial plot. Natural burial plots are somewhat larger in area but can be located on sites that are less suitable for traditional burials. Vertical burials use less space but are not feasible in Wellington where hard rock is often close to the surface. Other options for space-saving include ash niche walls, which save ground space by being vertical, or interring ashes collectively in lawn-covered buried vaults with a single shared monument. The re-use of graves after a given period of time is another option, common in some cultures. Scattering ashes involves making a shared space available that can be used numerous times. New techniques in body disposal are emerging, including rapid composting and resomation (water cremation), which could be potentially space saving if there is demand.

Optimising the efficient use of cemetery land needs to be balanced with the overall principle of providing for people's diverse beliefs and customs.

3.1.2.3 New cemetery master planning and landscape development

1. Plan the staged, sustainable development of newly acquired cemetery land to ensure development is completed and well-established in time to meet demand.

Action

- a) Produce a master plan to guide and integrate planning of:
 - the future use and development of the existing Mākara Cemetery land, and
 - the development of newly acquired cemetery land

Absolutely Positively Wellington City Council

Me Heke Ki Põneke

Explanation

New land will need to be developed for cemetery use well in advance of when it will be needed, as time will be needed for planting to establish and for infrastructure to be installed. It has taken many years for the level of amenity now achieved in the existing area at Mākara Cemetery to develop.

The master plan will need to cover:

- the landscape and future land use considerations explained in section 4.3.
- general layout, circulation and spatial design
- landform modification and drainage
- built infrastructure (roading, water and power supply, public toilets, signage, fencing, footpaths etc)
- the potential for developing a focal area for visitors, perhaps including a suitable space for outdoor funeral or memorial services
- green infrastructure (planting of a tree framework, in particular, including quick growing, shorter-lived nurse planting in new areas to provide interim shade and shelter while taller. long-lived trees develop)also, if adjacent to Mākara Cemetery, a land bridge over an intervening gully to connect the existing cemetery and the new land

and take into account:

- universal accessibility design
- best practice in sustainable design
- the need for staged development and flexibility to adapt if demand changes.

The master plan should be developed by a multi-disciplinary team to ensure that the various functional requirements are well covered but within the context of designing a landscape to meet the emotional and spiritual needs of the bereaved. The team should include the following expertise: landscape architecture, engineering, mana whenua/Māori, cemetery management, horticulture, arboriculture, ecology and archaeology/heritage. Consultation with the community will also be required, including with the local community, denominational and cultural groups, and representatives from the disability sector.

In developing the master plan, it will be important to consider landscape management issues that have arisen at the Council's other cemeteries and aim to avoid repeating the same mistakes. For instance, avoid the potential damage that trees can wreck on gravesites if the wrong species is chosen and/or planted in the wrong place.

The plan also needs to provide for efficient use of space, while acknowledging that uptake of plots will vary between denominational areas.

3.2 Customer service

3.2.1 Objectives

- 1. To maintain quality assured standards of record keeping, customer support and information in providing cemetery services.
- 2. To recognise and respect diversity of people's beliefs and customs around death and facilitate personal choices as much as possible in delivery of cemetery services.
- 3. To support historic research by maintaining accurate and easily accessible cemetery records.

Absolutely Positively Wellington City Council
Me Heke Ki Pöneke

3.2.2 Policies

3.2.2.1 Respecting diversity

- 1. Recognise and, where possible, provide for the diversity of beliefs, customs and personal wishes that people may wish to practice in farewelling and commemorating their dead.
- 2. Allocate suitable areas at Mākara Cemetery to denominational and cultural groups for their burials and/or interments, in consultation as to specific requirements.
- 3. Consult denominational groups as to whether they wish to provide information about their customs to aid other cemetery visitor understanding.
- 4. Continue to advise and support those bereaved who wish to make their own funeral and interment arrangements by providing clear information about statutory requirements, cemetery service options and the associated costs.

Explanation

Respect for the dead and for the bereaved is a fundamental principle that underpins customer service in the cemeteries. People's beliefs about death and wishes about ceremonies and commemoration are deeply personal and very diverse. Having choices can make a huge difference to those who are planning ahead for their own death and to the bereaved making arrangements on behalf of a deceased person. Providing for choice and personalisation allows family and friends to farewell and commemorate the person they have lost in a way they feel is fitting for that person. It is important in the grieving process. Within the parameters of functional cemetery management (such as standard specifications for layout and maintenance) individual choices will be accommodated if possible.

The Burial and Cremation Act provides for religious denominational areas to be set aside and for denominations to fence their areas and build a mortuary church or chapel at their own expense. The Council also defines sections for specific cultural and other groups. The current areas are shown in the table below. Increasing cultural diversity in Wellington may see applications for more areas in future. Denominational areas fill at different rates, which means that more land needs to be developed and maintained in the short term, compared to a cemetery where everyone was buried together, and the space developed and filled progressively. The Council will continue to provide separate areas and accommodate special requirements where possible, such as a particular orientation of graves.

Having different denominational areas can reduce the risk of people with differing beliefs giving offence to neighbouring or nearby plot holders. Where denominational groups wish, information they supply to aid understanding of their customs will be made available online but generally not on site, to minimise the amount of signage around the cemetery.

In recent years more people have been seeking to make their own funeral and burial or cremation arrangements. For some, this is simply a preference to plan and manage the occasion in their own way. Others seek a low-cost alternative to using a funeral director due to financial circumstances. In assisting those making their own arrangements, the Council is not providing a funeral service, as arranging funerals is not considered Council core business. Nevertheless, these families have been very recently bereaved and can find it difficult to make decisions, so a high standard of clear, sensitive guidance on the processes involved and options available is required.

Areas currently set aside for specific groups

Karori and Mākara cemeteries have 'public' interment areas, which are non-denominational. Tawa Cemetery was an Anglican churchyard. There are children's sections at Karori and Mākara Cemeteries, and an infant's section at Karori Cemetery. The other two cemeteries currently have areas that have been set aside for specific denominations or cultural groups as follows.

Karori Cemetery	Mākara Cemetery
Church of England	Assyrian

Absolutely Positively Wellington City Council
Me Heke Ki Poneke

Roman Catholic Chinese Greek Orthodox Greek Soldiers Hindu Jewish Māori (Ngā Iwi o Te Motu Urupā) Muslim Orthodox Jewish Pacific Island Plymouth Brethren Poon Fah Progressive Jewish Roman Catholic Russian Orthodox Serbian Orthodox Tung Jung Seyip Soldiers

3.2.2.2 Burial and cremation rights and options

- 1. Continue to provide for interments and cremations.
- 2. Continue to sell perpetual rights of interment for burial and ash plots.
- 3. Continue to sell natural burial plots (single plots in perpetuity only).
- 4. Continue to sell pre-purchased plots, subject to the right of burial being limited to 50 years from the date purchase.
- 5. If a pre-purchased plot has not been used within 50 years of the date of purchase, make it available for repurchase for immediate use or for a further 50-year pre-purchase period, taking reasonable steps to contact and offer the plot to the plot owner's family first.
- 6. Ensure explanatory information about perpetual or limited exclusive use of plots, and the re-use of plots, is clearly and prominently explained in interment information online and in other formats.
- 7. Consider setting plot purchase prices to reflect perpetual and non-perpetual rights of interment.
- 8. Where a body has been disinterred from a single plot, for whatever reason, make good the plot, as required, and make available for re-use.
- 9. Within the parameters of functional and space-efficient cemetery management, provide choices of interment plot types and groupings.
- 10. Continue to provide suitable areas in the cemeteries for scattering ashes, and offer as a chargeable service, the option of staff assisting the family with the scattering or undertaking the scattering on behalf of the family.⁵
- 11. Consider offering other methods of disposing of human remains, provided the methods meet statutory requirements, particularly if the methods enhance the sustainable management of the cemeteries and meet the wishes of the deceased and family.

Actions

⁵ This can be a helpful service when family are not able to do this.

Absolutely Positively Wellington City Council
Me Heke Ki Pōneke

- a) Offer, as a trial over the next ten years, the option of buying non-perpetual rights of interment to burial and ash plots, subject to investigating and developing the terms and conditions, including:
 - i. The period of non-perpetual right
 - ii. Options on how the disinterred remains will be treated (e.g. cremated, bones held in an ossuary (see Appendix I, Glossary)
 - iii. Options to offer ashes, headstones and plaques back to families and what will happen if families do not want them or cannot be traced
 - iv. Options to offer re-purchase of the plot to family members first
 - v. The requirements for interment records, including photographic, to be kept permanently
 - vi. Developing an application form and a deed of right of interment for re-useable plots.

Explanation

- 1. The Burial and Cremation Act allows plots to be sold for specified periods as well as in perpetuity. To date, the Council has sold cemetery plots in perpetuity except in the following two situations.
 - Some lawn cemetery plots at Mākara were historically sold for a 50-year period from the burial date. The records of exactly which plots and the dates need to be verified from archived records, which will be done as part of researching Mākara Cemetery history (see 4.3.4). The re-use of these plots will be considered in the next review of this management plan.
 - When interment plots are pre-purchased, the right to burial ceases if the plot is not used within 50 years. This provision ensures that plots will not remain empty in perpetuity, as might happen if a family was unaware that a plot had been pre-purchased.
- 2. There are issues associated with perpetual burial rights. Although the purchaser or descendants are responsible for the plot's maintenance, most families eventually cease to maintain the graves. Yet, for the price of the one-off fee, the Council remains responsible for maintaining access to the grave in perpetuity (as required by statute) and gradually takes on a role in maintaining the grave as time passes (section 3.2.2.4). Inevitably, cemeteries containing plots in perpetuity become full and more land must be found. Suitable land can be difficult to find (see section 3.1.2.2). So, to increase future capacity and more sustainably manage cemetery land over time, the Council is proposing an option whereby people can purchase a plot knowing that it will be re-used after a specified period. In a small recent survey⁶ about 41% of respondents strongly or partially supported the idea, which indicates that there would be uptake of such plots. All existing interments are regarded as being in perpetuity unless the deed to the plot says differently.
- 3. The Council will consider whether to introduce differential pricing to better reflect the difference in long-term maintenance liability for the Council associated with plots in perpetuity. There are numerous factors to take into account including cemetery maintenance and development costs, the requirements for different types of interment and principles of social equity, cultural sensitivity and affordability.
- 4. Disinterment of burial remains or ashes at the request of family is not uncommon and can help to increase cemetery capacity by enabling second use of plots. Sometimes the remains are disinterred and placed deeper in a grave to make room for another interment in a family plot. At other times a family might wish to reinter the remains or scatter ashes elsewhere.
- 5. People's choice of both burial and ash plots may be influenced by a range of factors, including the setting, memorial design preferences, environmental considerations, cost and grouping. Some

⁶ An online survey carried out 6th July to 31st July 2020 to gather information for the Cemeteries Management Plan review.

Absolutely Positively Wellington City Council

Me Heke Ki Põneke

areas are defined by the plot type including the beam cemetery, plaque lawn, ash berm, ash circle, rose garden (at Karori Cemetery), niche walls and the natural burial area (se Appendix I: Glossary.) Some areas are also defined by social grouping, such as the denominational and cultural areas (see 3.2.2.1), the children's section and the military services areas.

Natural burials are offered as a more environmentally friendly alternative to other traditional methods, based on enhancing natural decomposition by avoiding use of chemical treatments and restoring the site to native bush (see Appendix I: Glossary for more). Double plots within the natural burials area are not allowed because a subsequent burial into the second plot, perhaps many years later, would disturb the progressive forest restoration of the site. Ashes are not allowed as they do not conform with the natural burial philosophy.

New burial methods and technologies are emerging, such as rapid composting instead of cremation (see 1.4, cemetery trends). Their suitability at Wellington cemeteries will be considered.

3.2.2.3 Remembrance

- 1. Permit the personalised design of monuments within the Council's size specifications and the specifications of the New Zealand Standard for Headstones and Cemetery Monuments
- 2. Offer as a commemorative option, the purchase and planting of a native tree⁷ into planting areas at the cemeteries.
- 3. Assess requests for commemorative features (such as seats or sculptures) to be installed taking into account that it should:
 - meet a need in the particular cemetery, and
 - be of appropriate type and style to the cemetery, the site setting and any relevant landscape development plans.

Suitable commemorative features will be installed for a fee on the understanding that the feature will be maintained for a minimum of twenty years and, if removed after that time, reasonable steps will be taken to notify those who paid the fee.

- 4. Allow tributes and decorations to be placed on the headstone and associated concrete beam of a gravesite in a lawn cemetery area (see Appendix I, Glossary) and on non-lawn gravesites at Karori and Tawa Cemeteries, provided they do not:
 - a. encroach on or obstruct access to any other plot or communal area;
 - b. require power supplied by the cemetery or from batteries;
 - c. disturb the tranquillity of the cemetery environs or cause offence to others.
- 5. Encourage the use of environmentally friendly tributes and decorations, to reduce rubbish and pollution, including encouraging local florists to use biodegradable fixings and wrappings in bouquets for cemetery use.
- 6. Support other remembrance days at the cemeteries as appropriate.

Explanation

The latter decades of the twentieth century saw a trend towards more uniform monument design, as seen in the Public 1 section of Mākara Cemetery. This trend was partly driven by a desire to reduce long-term maintenance costs and partly by the idea that a cemetery environment should not visibly reinforce social differences, particularly financial. However, uniformity is unappealing to many families for whom the memorial is an important part of the grieving process and a last chance to recognise the

⁷ A list of species to choose from will be provided to ensure the species used are suited to the site conditions and fit with the Council's restoration planting programme.

Absolutely Positively **Wellington** City Council

Me Heke Ki Põneke

personality and significance of the deceased person. At Mākara the headstones and plaques/tablets must comply with specifications of size and materials to ensure they will fit within the layout, be reasonably durable and be safe. The standard is set by the New Zealand Standard NZS 4242: 2018 Headstones and Cemetery Monuments. Within these parameters, greater creativity and personalisation is now permitted than in earlier decades. At Karori Cemetery, when new headstones or plaques are occasionally installed (e.g. to mark a new burial in a disinterred plot) a design in keeping with the character is encouraged.

The Council often receives requests for other forms of memorials such as trees or seats to be placed in the city's parks and reserves, including the cemeteries. These requests are managed under the *Commemorative Policy 2006*, but the policies in this plan will determine the approach taken in the cemeteries. Planting single commemorative trees into lawn areas has proved impractical as there is limited space, tree health can be affected by mower damage and trees can impede access for further burials. Instead, trees can be planted in commemorative groves of native restoration planting or as enhancement species of long-lived tall tree species within naturally regenerating bush areas⁸ (see 3.3.2.2, natural environment). Ground that is unsuitable for burial plots can be used for these commemorative plantings. The master planning of the new cemetery area could provide for some commemorative planting areas that will help in establishing the new landscape framework (see 3.1.2.3). Features such as seats will only be considered if there is a need for them.

It is accepted that people like to place tributes and decorations on plots but there are practical reasons for managing their use.

- As a matter of respect, they should not encroach onto other plots, and will be cleared away if they do.
- The placements of tributes and decorations is restricted to the headstones and immediate concrete beam foundation in the lawn cemetery areas at Karori and Mākara cemeteries because of the way those areas are laid out and managed. The actual graves lie under the lawns that separate the long concrete beams on which the headstones are placed. These graves are sold on the basis that the families will be responsible for the upkeep of the headstones and the Council will be responsible for maintaining the communal lawn areas in between. This approach reduces the long-term maintenance issues that have arisen at the Council's older cemeteries when families have gradually ceased to maintain traditional gravesites. If tributes and decorations, including flower gardens, are placed on or blow onto the communal lawn areas, they obstruct access for the mowers and the machinery required for interments, disinterments and installation of headstones, and they can get entangled in the mowers. Therefore, decorations are restricted to the headstones and concrete foundation.
- In the areas at Tawa and Karori cemeteries where the entire gravesite is demarcated and the responsibility of the family, tributes and decorations can be placed anywhere within the gravesite. However, the same principle applies if they encroach on public areas that the Council maintains such as pathways and lawns, as they can obstruct maintenance.
- Decorations can blow around the cemetery, creating an untidy appearance and potentially
 polluting the natural environment. Plastic decorations are a particular issue, as they do not
 biodegrade. However, the Council does not intend to ban their use at this stage because
 these types of decoration are a more affordable option and a ban could disadvantage lowincome families. Use of biodegradable tributes and decorations will be encouraged.
- New technology, such as inbuilt videos in headstones, is starting to occur overseas. It is not
 encouraged here due to the potential for disturbing other visitors, potential demand for power
 supply, pollution from abandoned batteries and potential for installations to break down and
 require removal in the longer term if families no longer maintain them.

⁸ In Wellington, regenerating native bush often lacks the tall long-lived canopy species of mature native forest. Planting these species can enhance forest restoration by increasing biodiversity.

Absolutely Positively Wellington City Council

Me Heke Ki Põneke

After removing items, cemetery staff try to contact families and hold the items for a period so they can be reclaimed.

3.2.2.4 Gravesite maintenance

- 1. Communicate clearly that plot purchasers, their representatives or descendants ('the family') are responsible for maintaining:
 - a. All private structures erected within the burial plot, as stipulated in the Consolidated Bylaw, and
 - b. The gravesite, except those parts of the gravesite in lawn cemeteries that the Council maintains in lawn. The lawn areas cannot be maintained by family.
- 2. Continue with the following Council responsibilities to:
 - a. Maintain reasonable access to gravesites;
 - b. Maintain any communal spaces (such as lawns in lawn cemetery areas);
 - c. Construct and maintain structures used by more than one burial plot (such as concrete beams or niche walls)
 - d. Carry out necessary safety or emergency work without prior notification to the family
 - e. Make reasonable attempts to contact the family before undertaking safety or restorative work on gravesites.
- 3. Continue to require that anyone intending to carry out maintenance and/or repair work on headstones and other gravesite structures must first obtain a permit for the work from the Council.
- 4. Provide and promote clear guidelines and instructions on best practice non-invasive care of headstones, plaques and gravesites (see 3.3.2.4).

Explanation

Under the Burial and Cremation Act, purchasing a plot for burial entitles the purchaser, purchaser's representative or successor to access and maintain the plot and memorial in perpetuity, or for a period specified at purchase. The Council's Consolidated Bylaw holds the plot purchaser or representative responsible for maintenance of structures on gravesites. Many people are unaware of the family responsibility so this needs to be highlighted in our cemetery information.

Problems arise when the deceased's descendants have ceased to maintain a gravesite and cannot be traced or cannot afford the cost of repair and maintenance. In these situations, the Council may decide to step in. It has the power to make safe, take down or remove any monument or headstone that endangers people but generally does little more, due to limited resources. The Burial and Cremation Act is currently being reviewed and it has been noted that the legislation is somewhat ambiguous about who is responsible for upkeep.9 The Council will continue with its existing policy on this, subject to future review if the legislation is clarified.

Another issue is that headstones and other gravesite structures have been damaged by inexpert, though well meaning, maintenance efforts carried out by both families and volunteers, who don't realise that some cleaning products and tools can damage and adversely affect the long-term durability. For example, abrasive tools and cleaners can permanently damage surfaces, and paint can cause later maintenance problems if not consistent with heritage conservation best practice. Under the Council's Consolidated Bylaw permits must be issued before any maintenance and repairs are carried out so that advice can be given, the methods approved and a record kept of work undertaken.

⁹ New Zealand Law Commission (2015). R134 *Death, Burial and Cremation: A new law for contemporary New Zealand, p.130*

Absolutely Positively Wellington City Council

To simplify the permission process, permits are issued to cover a list of specified activities and/or for a period of time such as the following examples:

- For families, gentle cleaning, tidying and weeding of their forebear's gravesite according to the non-invasive gravesite care guidelines (see (4) above) for a period of up to 3 years
- For volunteer groups, approved tasks for specified gravesites over a specified period of time, such as one year.

3.2.2.5 Quality records management and information systems

- Manage the cemeteries according to industry best practice and maintain ISO 9001 quality management systems accreditation.
- 2. Maintain secure, up-to-date, accurate and publicly accessible cemetery records of all the Council-managed cemeteries, including plot photographs where possible.
- 3. Provide easily accessible information in both online and printed formats to explain burial, cremation, memorial and other customer service rights, options, procedures and costs.
- 4. Provide a streamlined, all-hours online booking system for cemetery customers.
- 5. Provide timely and sympathetic advice and support to cemetery customers, including those bereaved who wish to arrange and run their own funerals.
- 6. Continue to provide a cemeteries office at Karori Cemetery as an easily accessible physical location for information, advice and administration.

Actions

- a) Complete the digitisation of historical paper-based cemetery records.
- b) Complete the current Cemetery Management System (CMS) replacement project.
- c) Develop a new user-friendly cemeteries website, integrated with the CMS project and compliant with the New Zealand Accessibility Charter.
- d) Continue to add photographs of all plots to the online cemetery records.
- e) Develop a 'virtual tour' of each cemetery.

Explanation

The Council's cemetery operations have been ISO 9001-accredited since 2001. The accreditation recognises that all administration and operational procedures are formalised through quality and work instruction manuals that reflect industry best practice and are implemented consistently and to a high standard of quality.

The Council has statutory responsibilities to ensure all official certification and paperwork is completed properly before burials and cremations can take place. It must also keep an accurate register of all the burials and cremations in its cemeteries and make the register available for a small fee. A proportion of older cemetery records remain in paper-only form, which limits accessibility and risks the loss of unique historic records. The old paper-based maps and records are being checked and digitised.

Bereavement can be a time of great stress, when it is difficult to make decisions, often at short notice. Providing clear information and timely service assists both the bereaved and the funeral sector.

The Cemeteries Management System is a database integrated with functionality for managing records, making bookings and issuing work orders. The current data management system is based on outdated technology. It provides limited online public access to records and is inadequately linked to spatial mapping information. Currently, bookings can only be made via phone calls within cemetery opening hours, which can place extra stress on those seeking to make funeral arrangements within short timeframes. A Cemetery Management Systems (CMS) replacement project is underway to

Absolutely Positively Wellington City Council

Me Heke Ki Põneke

address these issues. The new CMS will ensure cemetery data is secure and more easily managed. It will also integrate information about cemetery services with a new online booking system, which will lead people through a logical pathway of options and choices. Making the online booking system easier and more accessible will help people with financial constraints to organise their own funerals.

The CMS will be integrated with a new website, designed to be more welcoming through a simplified structure and more visual content. The website will also cater better for the growing number of people interested in finding family graves and researching genealogy. The Mākara Cemetery records are already available online and linked to online mapping and this will be extended to all the cemetery records as the digitisation progresses. Access to the database will reduce the amount of staff time required to answer records enquiries and assist people to locate plots. There is demand for people who cannot visit the cemeteries to be able to see the overall environment and individual gravesites by way of an online 'virtual tour', to assist with purchasing plots, viewing the graves of loved ones and exploring cemetery heritage.

Recent improvements in connectivity to the Cloud at both Karori and Mākara cemeteries will enable staff to access and update information directly into the new CMS system from mobile devices when in the field. That means less need for the cemetery office to be moved to Mākara Cemetery as had once been envisaged. The existing office at Karori Cemetery has the advantage of being more accessible from elsewhere in the city, including by public transport, for funeral directors and the bereaved making arrangements; the cemetery where most historic /genealogical researchers are most likely to come in the foreseeable future.

3.3 Heritage

In the context of this plan, heritage includes the built structures, plants and introduced features that are of historical, social, aesthetic or scientific significance within the cemeteries. This term also encompasses the intangible values that cultural groups may associate with a place. The focus of natural environment values (which are also a form of heritage) is on significant components of indigenous and native ecosystems. All these aspects of heritage are interwoven within the cemeteries and the distinction between the them is not always clear. For instance, native bird species are part of our natural environment but have come to depend upon exotic as well as native plants for food. Exotic plants are also part of the unique character in some parts of the cemetery landscapes.

Cemeteries are valued world-wide as places that reflect the history of a locality. Wellington's cemeteries hold some of the city's oldest built heritage and stories of the past.

3.3.1 Objectives

- 1. To identify, recognise, protect and enhance appreciation of the significant heritage features and values of the cemeteries.
- 2. To maintain and enhance the essential landscape character of each cemetery in a way that preserves a sense of tranquillity and respect for the dead and is compatible with heritage values
- 3. To protect and, where appropriate, restore indigenous biodiversity and indigenous ecosystems in the cemeteries, including freshwater ecosystems.

3.3.2 Policies

3.3.2.1 Landscape character and amenity planting

- 1. Consider and maintain the complex combination of built, planted and natural features that contribute to the unique landscape character of each cemetery.
- 2. Ensure that a landscape plan is part of any site development / maintenance planning and heritage conservation planning done for the cemeteries to ensure an integrated approach that will help avoid ad hoc actions and guide consistent management over time.

Absolutely Positively Wellington City Council Me Heke Ki Poneke

- 3. Manage vegetation change to enhance the amenity of the cemeteries while protecting built heritage features from unacceptable vegetation damage.
- 4. Identify planting that has heritage value within each cemetery and manage this to ensure it continues to be a characteristic feature, through maintenance and/or replanting.
- 5. Plant trees to maintain the tree framework in the cemeteries but only where the roots, at maturity, will not damage graves, monuments or cemetery infrastructure.
- 6. Allow self-sown trees and shrubs to regenerate only in areas being managed as natural environment areas.
- 7. Consider the potential for providing food sources for native birds when selecting amenity planting species.
- 8. Seek horticultural, arboricultural and heritage advice to guide planting and vegetation management.
- 9. Balance demand for high-maintenance amenity planting with the need for cost-effective maintenance regimes.

Explanation

Each cemetery has a distinct character due to the different setting, scale, age and mix of built and natural features at each. This difference reflects each cemetery's historic development, creating a distinct sense of place and experience for visitors.

Within each landscape, vegetation is an important element that constantly changes over time, as plants grow, change in form and, eventually, get old and die. In cemeteries this change needs to be managed as plants have the potential to damage gravesites and built infrastructure, yet they form an important and valued part of each cemetery's character. Excessive or ill-placed growth can also mask underlying structural problems, such as slumping or erosion, and compromise the visitor experience by obscuring graves and headstones. Vegetation also provides visual and sensory amenity, shade and shelter, and ecosystem services, such as filtering rainfall or providing wildlife habitat.

Planted vegetation may also have heritage values that should be considered. For example, a lemon tree planted at a gravesite may be indicative of a person or culture. Other planting may provide evidence of a particular aesthetic or popularity of certain species at any given time. For example, the Norfolk Island pine planting at Mākara Cemetery reflects that native specimen tree planting is a relatively new phenomenon.

Public feedback indicates that display planting, like the ash plot rose gardens at Karori Cemetery, are popular and people request that more be provided. Such planting requires considerable maintenance. The Council generally favours lower-maintenance planting options than gardens to save on costs. Attractive seasonal variation in shrubs and trees can be taken into account in tree and shrub plant selection however.

Planned and deliberate landscape management over time is required to ensure the right balance is found between protecting built heritage and public access, maintaining the complex character of the landscape and its planting, and ensuring cemetery management and maintenance is affordable for the city.

3.3.2.2 Natural environment

- 1. Identify and assess the areas of existing or potential ecological value in each cemetery and manage to protect and enhance that value, prioritised around:
 - a. Improving ecological connectivity with nearby natural areas and wildlife corridors
 - b. Improving freshwater habitats and fish passage
 - c. Enhancing species diversity.

Absolutely Positively Wellington City Council

Me Heke Ki Pôneke

- 2. Recognise the spiritual and cultural values that people associate with nature.
- 3. Manage exotic plants that have invasive weed characteristics but also heritage value in the cemeteries context, by confining specimens to the immediate area of historical association and, where appropriate, preventing seed development.
- 4. Manage pest plants and animal pests in accordance with the Council's Our Natural Capital Biodiversity Strategy and Action Plan and the Greater Wellington Regional Pest Management Plan, with particular attention to identified Significant Natural Areas within or adjoining the cemeteries.
- 5. Use eco-sourced plants when planting native trees and shrubs for forest restoration and commemorative tree planting purposes, including for natural burials.
- 6. Support, in consultation with mana whenua, research and community efforts to identify lizard populations, assess threats and identify habitat requirements at the cemeteries.
- 7. Continue to regularly clear and dispose of wind-blown rubbish, particularly plastics. Encourage cemetery visitors to use biodegradable tributes and decorations.
- 8. Implement best practice water-sensitive design in any future development, to protect freshwater values.

Actions

a) Investigate the potential for annual commemorative tree planting into new native tree groves or into existing areas of regenerating native vegetation in the cemeteries to enhance the biodiversity with long-lived 'heritage' species.

Explanation

Within the cemeteries there are areas where natural values predominate and/or there is potential for restoration of indigenous biodiversity and indigenous ecosystems, such as undeveloped gullies and hillsides. These areas have intrinsic ecological value and also provide a setting that symbolises the cycle of life and supports peaceful contemplation. Bush areas can also provide suitable places for ash scattering or commemorative native tree planting. The emphasis is on indigenous biodiversity but it is recognised that some exotic plant species in the cemeteries can contribute to the natural environment by, for instance, providing wildlife habitat or helping to filter rainfall runoff. Conversely, some exotic plants in the cemeteries might have historic value but potentially be a weed problem.

In Maori mythology lizards are regarded as the guardians of the underworld. We know very little about the lizard populations in the cemeteries, although graves probably provide good lizard habitat, as they have plenty of basking surfaces and crannies for cover.

Pest animals and plants are managed as part of the Council's city-wide pest management programme, in collaboration where possible with volunteers. Control includes possum bait stations, rabbit control, small mammal trapping at Karori Cemetery and goat control near Mākara Cemetery. The short grass and sunnier slopes in the cemeteries are ideal rabbit and hare habitat and there are ongoing problems with their droppings and diggings causing damage and upsetting visitors.

Natural and biodegradable materials such as fresh flowers and woven flax are encouraged as a more environmentally friendly way to decorate graves instead of fake flowers, toys and other decorations that are often used. Unfortunately, a proportion of the artificial decorations blow away and end up in vegetation and watercourses, causing plastic pollution. This material can end up on neighbouring properties and in Wellington Harbour or Cook Strait where it contributes to marine pollution and threatens wildlife. An integrated approach to freshwater values at a broader catchment management scale is being developed by the Whaitua te Whanganui-a-Tara Committee and the recommendations may be applicable in due course.

Traditionally, people have sought to plant commemorative trees as individual specimens within mown lawn settings. As explained in section 3.2.2.3 that approach is generally unsustainable but there is an

Absolutely Positively **Wellington** City Council

Me Heke Ki Põneke

alternative option of grouped commemorative planting, either into newly created groves or as enhancement planting within the natural areas in the cemeteries. These plantings could be an opportunity to bury ashes and plant a tree or, simply, a symbolic planting to help restore nature. Longer-lived, taller-growing species, such as podocarps and pukatea, could be used, including species that are now rare in the city area. An allocation of plants could be included in the Council's annual native plant nursery production. To ensure that the plants are well suited to their sites and maintained for a period, a landscape plan of the areas and appropriate species is required.

Improve the ash scattering areas along the edge of the bush line by improving access and extending site choices along the edge of bush. Also, investigate offering some other areas in the cemetery to avoid build-up of ash and enable choice.

3.3.2.3 Heritage recognition and protection

- 1. Recognise that the cemeteries are within a broader cultural landscape of great significance to mana whenua and work with mana whenua to protect its mauri
- 2. Identify the heritage values of the cemeteries.
- 3. Protect and manage the cemeteries in a manner reflecting their historic value and significance, in consultation where possible with any directly affected groups or individuals.
- 4. Ensure that a heritage conservation plan is prepared, reviewed and regularly updated for each of the cemeteries, using appropriate multi-disciplinary expertise and ensuring that consistent heritage management principles and methodology are applied in all.
- 5. Integrate the outcomes of the heritage conservation plans into master plans of Karori and Mākara cemeteries.
- 6. Research, record and disseminate historical information about the cemeteries, including the intangible cultural heritage values of different denominational and cultural groups associated with the cemeteries.
- 7. Protect and manage historic buildings and features according to recognised conservation principles and policies.
- 8. Ensure that an archaeological management plan is prepared for Heritage New Zealand Pouhere Taonga approval, and regularly updated, for cemeteries associated with pre-1900 activity and features.
- 9. Document all conservation work the Council undertakes at the cemeteries using photographic and written records to illustrate the initial and completed state.

Action

a) Research with mana whenua in relation to land held for cemetery purposes the pre-colonial history, post-colonial history from the Māori perspective and any cultural values associated with the land and recognise according to mana whenua wishes.

Explanation

Karori and Tawa Cemeteries hold significant heritage values. The monuments and graves mark the lives of prominent people, those who died in historically important events, such as world wars, the 1918 flu epidemic and the 1953 Tangiwai disaster and collectively reflect Wellington's history. Several buildings and structures at Karori Cemetery are entered on the New Zealand Heritage List / Rārangi Kōrero as category 1 or 2 heritage places, as well as being scheduled in the District Plan. Aside from these individually listed and scheduled structures, the heritage values are currently not recognised or protected by statutory means, except that Karori and Tawa Cemeteries are archaeological sites under the Heritage New Zealand Pouhere Taonga Act 2014. The more recent Mākara Cemetery has a shorter history but its heritage significance will increase with time, and its archaeological values are still to be assessed.

Absolutely Positively Wellington City Council

Me Heke Ki Põneke

Knowledge about the heritage values of the cemeteries is fundamental to identifying and recognising their significance, seeking their protection and planning appropriate conservation and management approaches. Research will be important to fill knowledge gaps. The cemeteries largely reflect Wellington's colonial and post-colonial history but it should also be understood in the context of the preceding Māori occupation and culture.

The cemetery heritage conservation plans will need to cover all the aspects of heritage (see introduction to 3.3) and also take into account the practical day-to-day landscape management and the development that may still occur (such as way-finding signage, accessibility improvements and planting). Therefore, it is important that the heritage conservation plans are prepared and reviewed using multi-disciplinary expertise including: – historic research, heritage conservation, landscape architecture, cemetery management, tree management, horticulture and interpretation. In addition, a separate or associated archaeological management plan is recommended to ensure the recognition, management and protection of pre-1900 features and sites in all work within the cemeteries.

3.3.2.4 Graves and monuments

- 1. Maintain and manage all historic graves, monuments and surrounds in accordance with the ICOMOS charter¹⁰ and according to the Council's maintenance and repair guidelines for graves (see action (a) below).
- 2. Require any person or group, including plot owners, doing maintenance and repair on any graves, monuments and grave surrounds to obtain prior approval via a Council permit and for the work to be consistent with the maintenance and repair guidelines (see action (a) below).
- 3. Manage vegetation around graves and monuments to protect them from damage and to maintain adequate visual and physical access.
- 4. Maintain the military services sections in the cemeteries to the standards required in Veterans' Affairs guidelines.
- 5. Regularly inspect graves and monuments for damage from vandalism or vegetation and for signs of general decay. Address any immediate or pending issues promptly to avoid further damage or more extensive repairs in the future.
- 6. Prioritise repairs and maintenance on graves as follows:
 - a. First Priority:
 - i. Immediate *health and safety hazard* due to the risk of headstones, walls or fences collapsing, including elements liable to collapse if people climb on them
 - ii. *Damage* resulting from Council maintenance, particularly where families are regularly visiting graves
 - iii. Damage that has resulted from inappropriate/unauthorised repairs/work.
 - b. Second Priority: potential health and safety hazard: where preventative action now will prevent graves that are structurally sound from becoming dangerous due to continued growth of trees and/or roots nearby, or by erosion.
 - c. *Third Priority, significant gravesites:* have historic and/or aesthetic significance, and while not being dangerous, are in need of repair because elements are cracking, broken or lost. Significance assessed according to the heritage conservation plan for each cemetery.

¹⁰ ICOMOS is the International Council on Monuments and Sites which has an International Charter for the Conservation and Restoration of Monuments and Sites. ICOMOS New Zealand has its own charter, Te Pumanawa o ICOMOS o Aotearoa Hei Tiaki I Nga Taonga Whenua Heke Iho o Nehe, which is widely used by the heritage sector in New Zealand.

Absolutely Positively Wellington City Council
Me Heke Ki Pōneke

- d. Fourth Priority: damaged gravesites: graves which have no special historic and/or aesthetic significance, are not dangerous, but need repair because elements are cracking, broken or lost.
- 7. Wherever possible and practicable, seek to recover the cost of repairs from descendants or family, unless the repair was required as a result of Council damage.
- 8. Consult interested parties, such as family, provided that they can be contacted, before beginning major restoration work.
- 9. Securely store and catalogue all grave and monument fragments that are no longer in situ, to be available for restoration work.
- 10. Keep records of all historic assets within the cemeteries and any that may be stored off site, keep up-to-date notes of damage and remedial work, and document all significant alterations.

Actions

- a) Develop new maintenance and repair guidelines for graves and monuments to be used in heritage management and conservation work in all the Council's cemeteries.
- b) Publish simple 'how-to' guidance in online and pamphlet formats to inform family members and volunteers about how to do simple, non-invasive cleaning and maintenance of graves, noting that permits are required (see (2) above.
- c) Approach the Ministry for Culture and Heritage to investigate the potential for a partnership approach in managing the memorials of prominent people in the cemeteries.

Absolutely Positively Wellington City Council

Me Heke Ki Pôneke

Explanation

The graves and monuments are the most notable historic features of our cemeteries. They are a valuable historic record and a source of great human interest. Many are quite fragile and vulnerable to damage. Council uses maintenance and repair permits to maintain high standards of work and to track who has carried out work if damage occurs, which can be upsetting for families. (see also 5.3.2.2 (3)). Access to the graves is important both for the families and interested members of the public. Hence, it is essential that reasonable access be provided to graves so that visitors will not be compelled to clear vegetation and potentially damage the graves.

The Council works with Veterans' Affairs to ensure the military services graves (or 'war graves') are maintained to high standards that meet public expectations. Veterans' Affairs provides funding that enables a higher level of maintenance, including regular cleaning of headstones.

The proposed new maintenance and repair guidelines will be based on the principles of the ICOMOS Charter for the Conservation of Places of Cultural Heritage Value, widely accepted in New Zealand and Australia as providing a benchmark for conservation practice. The guidelines will recognise the over-riding principle of doing the minimum required, as the best guarantee of retaining the authenticity of each grave. In the words of the Historic Cemeteries Conservation Trust of New Zealand, "Do as much as necessary, and as little as possible". Conservation work is planned from this starting point, with levels of increasing intervention as required: – doing nothing; cleaning, weeding, general maintenance; stabilising; repairing; restoring and reconstructing (see Appendix IV). Most graves will require cleaning and general maintenance at one time or another but work at a higher level of intervention should be carefully rationed and assessed according to the priorities and long-term maintenance programmes determined under each of the cemetery heritage conservation plans (see in 5.3.2.1 (3).

The Ministry for Culture and Heritage arranges for the maintenance of former Prime Minister Peter Fraser's memorial and the Marble Arch memorial at Karori Cemetery. However, there are memorials of other nationally notable people in the cemetery and there has been community concern that the standard of care is inadequate. There is a possibility that the Ministry could work with the Council to help maintain other memorials also.

3.3.2.5 Buildings and infrastructure

- 1. Maintain to a good standard the built infrastructure required to manage and develop the cemeteries and provide for visitor amenities, including roading, water supply, power supply, signage, public toilets and utility buildings.
- 2. Ensure that a current conservation management plan guides any additions and alterations to:
 - · existing heritage-listed buildings or structures, and
 - existing buildings and structures with heritage value that are currently not scheduled in the district plan nor listed by Heritage New Zealand Pouhere Taonga.
- 3. In preparing any plans for alteration or addition to any building with heritage values, consult:
 - Heritage New Zealand Pouhere Taonga if the building is currently or potentially listed on the Heritage New Zealand / Rārangi Kōrero List
 - The Council's heritage advisors if the building is currently or potentially scheduled in the district plan.
- 4. Ensure that any new buildings or structures complement the heritage values and landscape character of the relevant cemetery and of individually heritage-listed and scheduled buildings or structures in their vicinity.

Absolutely Positively Wellington City Council
Me Heke Ki Pöneke

- Ensure that new buildings or alterations and additions to existing buildings are of a scale and design that is in keeping with the landscape character of the relevant cemetery and the immediate site setting.
- 6. Ensure that all relevant consents (building/resource) for work covered under 5.3.2.5 (1) and (2) are applied for.
- 7. Advise denominational and cultural groups that they are responsible for the financing and ongoing upkeep of any buildings and structures within their areas of the cemeteries.

Explanation

The provision of well-maintained infrastructure is an essential part of the Council's responsibility to provide cemeteries. Maintenance of the built infrastructure is managed through separate asset management systems so the provisions in this plan are primarily to give direction about the appropriate use, statutory context and proposals for significant new development or upgrades, particularly where additional expenditure might be involved.

The built infrastructure varies between the three cemeteries. There is very little at Tawa Cemetery other than fencing and considerably more at Karori and Mākara cemeteries. At Karori, the focus is largely on maintaining older infrastructure in the context of a heritage landscape. At Mākara, the infrastructure is more recent and much of the focus over the next ten years will be on development associated with the cemetery's expansion (see 3.1.2.3).

The Burial and Cremation Act provides for religious denominations to build a mortuary church or chapel within their denominational area, at their own expense. Currently there are two such structures: the Jewish Prayer House and the Greek Orthodox Chapel, both at Mākara Cemetery.

3.4 Visitor experience

3.4.1 Objectives

- 1. To enable the bereaved to farewell and pay tribute to their dead in a supportive atmosphere.
- 2. To enable members of the public to explore and appreciate the cemeteries in a manner that is appropriate to places of burial.

3.4.2 Policies

3.4.2.1 **Public use**

- 1. Support grieving families and friends by maintaining a tranquil atmosphere with places for contemplation and facilities for tending graves.
- 2. Encourage and provide for informal passive recreational activities that are appropriate to the respectful and peaceful character of the cemeteries (see Part 5, Rules for more on types of activity).
- 3. Support those interested in tracing family history and researching genealogy by:
 - i. Making all cemetery records readily available online
 - ii. Providing clear plot location information linked to interactive online digital mapping
 - iii. Continuing to add photographs of the gravesites to each plot location record
 - iv. Improving wayfinding at the cemeteries (see 3.4.2.3).
- 4. Promote the cemeteries to Wellington's residents and visitors as pleasant and unique open spaces of historic interest.

Explanation

Absolutely Positively Wellington City Council

Me Heke Ki Põneke

It is a priority to ensure the atmosphere and amenities in the cemeteries are appropriate for visits related to mourning and remembrance – the primary purpose of the cemeteries. These visits include attending funerals at the chapels, attending burials, scattering ashes, unveiling headstones and tending graves. Feedback indicates that visitors coming for these reasons appreciate a peaceful respectful atmosphere with opportunities for contemplation.

People are also increasingly visiting the cemeteries for other reasons including walking, dog walking, relaxation, exploring, learning about local history, researching genealogy, cycling and even geocaching. Provided that an appropriate atmosphere is maintained for the bereaved, this more diverse use benefits the wider community by providing a type of public open space valued for peacefulness, interesting landscape character and historical associations. Recreational use also helps prevent anti-social behaviour through the passive surveillance provided when more people visit the cemeteries. More diverse use requires management to avoid or minimise inappropriate or conflicting behaviour. For instance, disrespectful and potentially damaging mountain biking behaviour on and around gravestones has been reported. Additional guidance about activities is set out in the Rules section.

Interest in family history and genealogy has been increasing for some years. A growing number of people visit the cemeteries in person to see the records that are still held in paper-only form and to find family plots. There is a growing expectation amongst those who can't visit in person to be able to search the cemetery records online and, preferably, 'virtually visit' the cemeteries by seeing images of the graves and the cemetery environment. While the Mākara Cemetery records are available online, most of Karori Cemetery records are still in paper form. Consequently, the cemetery office staff are spending the equivalent of nearly two days a week answering genealogy information requests and assisting people to locate plots, as people do have difficulty finding their way around. A fee is charged for requests involving multiple plots.

Two current projects, digitising the cemetery records and mapping database and the replacement Cemeteries Management System (see 3.2.2.5, Quality Systems) will provide an improved service by enabling researchers to find information for themselves, without a fee, and more easily locate plots through the improved mapping. The number of requests should drop significantly, freeing up staff for the core cemetery services. By supporting the interest in cemetery records, the Council also hopes to foster people's interest and involvement in volunteering opportunities and maintaining graves and headstones.

3.4.2.2 Access and amenities

- 1. Maintain a practicable network of drive-on and pedestrian accessways as required in each cemetery to service the gravesites, facilities, utilities and special features of the cemeteries.
- 2. Make accessways as accessible as possible, where practicable and cost-effective, provided that the integrity of heritage and landscape character is not compromised.
- 3. Make known that family and friends of the deceased who cannot reach the gravesite without assistance due to limited mobility, can request personal assistance with access from cemetery staff.
- 4. Provide site furniture to facilitate safe access, amenity and appropriate recreational activities in the cemeteries.
- 5. Where appropriate, develop and maintain tracks additional to the paths and accessways needed for cemetery use to provide complementary recreational opportunities, linked where possible with the Council's adjacent or nearby track network.
- 6. Provide information about public transport and other transport services to the cemeteries.

Explanation

A system of roadways, drives and paths is required to enable visitors, service vehicles and cemetery staff to reach gravesites. This system is broadly organised in a hierarchy from wider, paved main

Absolutely Positively **Wellington** City Council

Me Heke Ki Põneke

routes to narrower throughways and paths, which may be paved or maintained in lawn, depending on the age and character of the section in the cemetery. A 10 km-per-hour speed limit is set on the vehicle accessway for the health and safety of visitors on foot and to preserve a quiet respectful atmosphere. The roadways need to be wide enough to allow for a vehicle to stop with enough room to assist passengers with mobility problems including transfer in and out of wheelchairs.

Accessibility is an issue at the cemeteries. A comparatively high proportion of the bereaved are elderly and less mobile. The extent to which universal accessibility standards can be achieved within the existing gravesite areas is limited by the historical layout of graves and accessways and the topography. For example, where the accessway is up a steep slope, regrading or constructing steps would impact the adjacent graves. The wider drive-on routes bring visitors within a certain distance of graves but some have difficulty with access beyond that point due to the sloping terrain. Installation of handrails is often unfeasible because they can restrict machine access for preparing new interment plots or installing headstones, obscure the visibility of adjacent gravesites and obstruct physical access to graves for maintenance. New burial areas are laid out to follow the contours where possible to ease access gradients but the topography is often a limiting factor. Levelling new burial areas is another option but would increase environmental impacts and development costs. Recognising the accessibility constraints, cemetery staff provide assistance on prior request, such as temporarily placing ramps and mats to provide improved surfaces for wheelchairs.

Site furniture is the small-scale items such as seats, water outlets, rubbish bins and drinking fountains, that are specifically provided for visitor convenience. Regularly spaced seats provide resting places for visitors who are frail and/or have limited mobility as well as places for contemplation. Water is provided at the entrance to the Ngā Iwi o Te Motu Urupā to cater for customary practice and at intervals through the cemetery for washing monuments and tending graves.

The *Open Space Access Plan* (OSAP) is a strategy to strengthen and improve Wellington's open space access network. It sets out to provide opportunities for recreation and tourism, ensure that tracks cater for a wide range of user interests and abilities, and provide a network that enables residents to enjoy the city's open spaces. All three cemeteries are destinations that can be incorporated into walking and cycling routes and local loops, which is a focus area in the Council's open spaces and recreation framework, *Our Capital Spaces*. The cemeteries have a unique function within the Council's reserves and open space network, which brings different functional and user requirements to its access network. Therefore, the cemetery access rules vary from the OSAP, in particular, stipulating that tracks in cemeteries will not be open for biking unless specified (see Part 5, Rules).

People already enjoy exploring the two larger cemeteries within the existing cemetery access network. Karori Cemetery is already well linked to the adjacent reserves and tracks and there is potential develop tracks on areas unsuitable for cemetery use at Mākara Cemetery, potentially linking into the wider track network.

3.4.2.3 Way finding, signage and interpretation

- 1. Use on-site signage, map boards and way markers to guide visitors at each cemetery about:
 - The layout, main circulation routes, and entrances
 - The location of main facilities such as chapels, toilets and drinking water
 - · The location of denominational and cultural areas
 - · Restrictions on types of recreational use
 - The heritage and natural environment values -
 - Recreational opportunities, including connections to nearby open spaces.
- 2. Determine a logical hierarchy of site circulation routes and entrances at each Cemetery to guide the development and maintenance of way-finding signage and mapping.

Absolutely Positively Wellington City Council
Me Heke Ki Poneke

3. Ensure that signage is:

- sufficient to enable visitors to find their way around the cemeteries but does not create visual clutter
- is of a scale and design to complement the distinctive character of each cemetery
- is of high-quality design and durable materials.
- 4. Develop interpretation material to assist visitors appreciate the unique heritage at each of the cemeteries, and its significance.
- 5. Provide easily accessible information about the cemeteries in a range of formats, including onsite, online and printed.

Action

- a) Develop a high-level visitor experience plan for all the Council's cemeteries, with guiding principles for developing individual cemetery interpretation plans, covering:
 - Key messages and themes including interweaving nature/culture/history/sense of place
 - · The target audiences and how to engage with them
 - How the interpretation will fit with and complement other Council interpretation plans (e.g. the neighbouring Otari-Wilton's Bush interpretation, the existing Bolton Street Cemetery interpretation, and at places of memorial such as Pukeahu National War Memorial Park).

Explanation

Way-finding and interpretation needs differ between the cemeteries according to their comparative size, complexity of the landscape and their cultural and heritage values. As a basic principle, good way-finding and well-placed signage can greatly enhance the visitor experience. It can be distressing if people cannot find their way to key locations at times of bereavement and frustrating if plots are hard to find for those tracing family history. Good way-finding needs to be based on a logical hierarchy of main and side routes that assists visitors to orientate themselves and find destinations without having to signpost every path and feature.

Interpretation enhances people's understanding and appreciation of the places they visit. Feedback from engagement indicates there is interest in having more interpretation about the cemeteries, especially the two older ones. In developing interpretation, it is important to recognise the different combination of location, history and cultural associations at each cemetery. They each tell a local story but their significance and points of interest are often interwoven with other stories about nearby places or themes of city-wide and national significance. The Council is developing an Interpretation Strategy to guide storytelling in the Council's public spaces. Within this framework, the proposed high-level visitor experience strategy will ensure that the cemetery interpretation is brings out what is unique about each cemetery and how each can contribute to wider interpretation themes. More detailed interpretation and wayfinding plans would then be developed.

A balance is required between the need for onsite signage and the intention to keep the cemeteries as simple places of peace and calm. Too much signage and written interpretation can be upsetting for the recently bereaved, if it makes a cemetery feel more like a park and the people buried there a part of its historic fabric. Interpretation needs to be sensitively worded, subtly designed and located and the potential for virtual interpretation to be considered.

3.4.2.4 Public Events

- 1. Provide and/or support public remembrance events at the cemeteries that offer an opportunity for people to come together to remember loved ones, subject to considering the impact on the cemetery environment and on cemetery visitors of:
 - i. The proposed scale

Absolutely Positively Wellington City Council
Me Heke Ki Pöneke

- ii. The frequency
- iii. The temporary nature of infrastructure and services required to provide the event
- iv. Compatibility with other users and the possible need to temporarily restrict access to some areas
- v. Cumulative effects of the event alongside other events happening in the course of a year.

Explanation

Large public events are not generally considered appropriate in the cemeteries except where the focus is on remembrance in a context of community support and shared experience of loss. The value of these sorts of communal events in the grief process for some people is recognised. For example, some funeral homes offer annual remembrance services as do hospices. Some denominational groups already gather at the cemeteries on certain holy days to remember their dead and no special booking or application process is required because those events are relatively private and small in scale. However, if a larger public remembrance event is contemplated, then its impact will need to be considered in the context of what is appropriate in a cemetery environment. Events could take the form of quite formal occasions with prayers or something more informal like open days on popular visiting days, such as Mother's Day or special denominational days, when assistance with transport could be offered and the chance to purchase fresh flowers to place on graves. An annual remembrance event around Matariki is another possibility that was suggested during engagement on this draft plan (see 4.3.6 action (a)).

Other events that may be held in the chapels, such as funerals or weddings, or interments or memorial installations outside are regarded as private events and managed through the cemetery bookings and permits system (see Part 5, Rules).

3.5 Community and partnership

3.5.1 Objectives

- 1. To work in partnership with mana whenua.
- 2. To collaborate with local, regional and national stakeholders who have particular interest in the delivery of cemetery services, to maintain high standards and respond to changing needs.
- 3. To encourage and support appropriate involvement of individuals, community groups, neighbouring landowners and organisations in working towards the vision of this plan.
- 4. To promote awareness of the cemeteries as places that contribute to Wellington's sense of place and people's quality of life.

3.5.2 Policies

3.5.2.1 Partnership with mana whenua

- 1. Encourage Treaty partners and the wider Māori community to help determine how this plan can be implemented, including:
 - i. Working in partnership to co-manage sites of significance to mana whenua
 - ii. Supporting the practice of tikanga
- 2. Ensure that mana whenua are kept informed about cemetery management through regular contact and reporting.
- 3. Use and encourage more use of te reo Māori in relation to place names and the key tikanga concepts carried into this plan.
- 4. Maintain a list of kaumātua and Māori clergy who are available to support Māori whanau at times of bereavement.

Absolutely Positively **Wellington** City Council

Me Heke Ki Pôneke

Action

a) Develop a partnership that will enable both Taranaki Whānui and the Council to fulfil their mutual undertakings in the Memorandum of Understanding, including for Taranaki Whānui to realise their plans for the Opau Urupā.

Explanation

The Council's relationship with mana whenua¹¹ is managed through Memoranda of Understanding with the mandated iwi entities, Port Nicholson Block Settlement Trust and Te Rūnanga o Toa Rangatira Incorporated, based on principles of partnership, participation and protection of taonga and cultural heritage. The Council has a responsibility to take account of the principles of the Treaty of Waitangi and to improve opportunities for Māori to contribute to local government decision-making processes.

The development and management of the cemeteries has been largely based on a European approach that does not necessarily reflect mana whenua's relationship with the land. This was partly recognised in the opening of the Ngā lwi o Te Motu Urupā in 2011 at Mākara Cemetery, which came about in response to comment received from members of the Māori community. People who request interment in the urupā are likely to be of Māori descent (whakapapa), partners and whāngai, or any person who has an affinity with the Māori culture. Wellington City Council will not refuse a request for burial in the urupā.

The way in which mana whenua wish to collaborate in managing the cemeteries and recognising Māori protocols and customs needs to be explored further. There may also be opportunities for active partnership in activities such as habitat restoration. Supporting iwi's capacity and capability to be active partners is an aspect to be considered.

The Council's Te Tauihu: Te Reo Māori Policy aims to support more everyday usage of te reo Māori. Recognition and use of Māori place names is one way to do so but also the use of Māori terms for natural elements and tikanga.

Māori whanau who are distant from their own tribal area and/or do not have local connections may wish to contact kaumatua or clergy for support, such as karakia, during grieving and attendance at the cemetery.

The Opau Urupā is owned and managed by Taranaki Whānui, however, the Council is able to provide expertise, advice and practical assistance in planning, management and maintenance of the cemetery and delivery of cemetery services and record keeping. A partnership arrangement will be progressed between the Council and Taranaki Whānui for the Opau Urupā.

3.5.2.2 Collaboration with customer service stakeholders

- 1. Maintain good working relationships with customer service stakeholders and customer groups through:
 - Regular communication and information updates
 - Inviting feedback and suggestions.
- 2. Consider opportunities for appropriate partnerships with external entities that might enable an expanded range of cemetery services and/or revenue sources.

Explanation

Customer service stakeholders include funeral directors and monumental masons who deal with the Council on behalf of the bereaved. The stakeholders also include official organisations that the Council deals with in delivering cemetery services, such as the Health Department, the Births Deaths and Marriages section of the Department of Internal Affairs, Veterans' Affairs and Ministry for Culture

¹¹ Mana whenua means customary authority exercised by an iwi or hapu in an identified area.

Absolutely Positively Wellington City Council
Me Heke Ki Pöneke

and Heritage. Customer groups include denominational and cultural groups, including mana whenua, who have designated areas within the cemeteries.

Regular contact and proactive communication with these stakeholders and groups is important to ensure customer service is responsive and meeting changing needs. The Council works together with the funeral sector to make this happen and also works directly with families who choose to make their own arrangements. A fundamental principle is to recognise the importance of every burial or cremation running smoothly and in a way that feels right for the bereaved. The replacement online Cemeteries Management System which is currently being developed is an outcome of listening to stakeholder and customer group feedback (see 3.2.2.5, Quality Systems).

6. The natural burials area at Mākara Cemetery is an example where cemetery services were extended through partnership. The Council works with a not-for-profit organisation, Natural Burials, which provides the information and requirements about natural burial and organises the bookings. The Council carries out the actual burial. Natural Burials was set up in response to concerns amongst some people about the environmental impact of traditional burial and cremation practices. The uptake was slow at first but demand has increased in recent years. There may be other partnership opportunities in future that reflect a new trend or demand in the way human remains are dealt with. There could be also opportunities for ancillary services that are not considered core business for the Council. For instance, there have been requests for catering and for family who live at a distance to be able to order a tidy-up of the grave and placement of fresh flowers on a special day of significance.

3.5.2.3 Community partnership

- 1. Encourage, support and provide opportunities for individuals and groups of all ages, and businesses, to help manage and maintain the physical environment, public use and general awareness of the cemeteries, and help monitor outcomes
- 2. Encourage and support volunteers and volunteer groups who have a mandate to undertake proposed work by:
 - Communicating regularly and having clear agreements (usually Memoranda of Agreement) that define responsibilities and set out the group's objectives, health and safety requirements, and how achievements will be measured
 - ii. Working with volunteers to plan their activities realistically, taking into account the time needed for ongoing tasks such as maintaining planting
 - iii. Providing practical advice, training and, subject to Council resourcing, assistance with tools, materials and storage
 - iv. Promoting collaboration and sharing of skills and resources between different volunteer groups
 - v. Recognising and celebrating volunteers' efforts and achievements.
- Maintain open communication with volunteers, volunteer groups and communities, to constructively exchange feedback, knowledge and new ideas about how best to work together to achieve goals
- 4. Work with other agencies and organisations, such as Heritage New Zealand Pouhere Taonga, the Ministry for Culture and Heritage, Veterans' Affairs of the New Zealand Defence Force, and the New Zealand Society of Genealogists, to co-ordinate overlapping responsibilities, interests and opportunities for collaboration.
- 5. Work collaboratively with communities and interest groups to co-design and explore funding options for projects within reserves

Explanation

In recent years increasing numbers of individuals, community groups, businesses and nearby residents have volunteered their time and energy to help manage the Council's open spaces. There

Absolutely Positively **Wellington** City Council

Me Heke Ki Põneke

are numerous benefits. More is achieved than the Council could achieve without the extra help and volunteers often get huge satisfaction from helping to care for places they care about and contributing to a 'greater good'. Communities become more resilient as people meet and work towards common goals, potentially being better placed to help each other in hard times and emergencies.

Community involvement in the cemeteries has been spurred most particularly by people's interest in the heritage, as seen through the Tawa Historical Society's involvement at Tawa Cemetery and the recently established Friends of Karori Cemetery (see 4.1 and 4.2). There is potential for more community involvement with the growing interest in genealogy and history and the increasing popularity of the cemeteries as places of recreation and refuge. Natural environment volunteering, such as animal pest control and restoration planting, is another opportunity.

The Council needs to invest time and resources into managing volunteer partnerships to foster a mutually beneficial relationship. Voluntary effort needs to be well managed to sustain people's enthusiasm over time, including taking into account what can realistically be managed in terms of time and capability. The Council can provide support with practical advice and resources and a collaborative way of working. Volunteer groups can also benefit through sharing skills and experience. For example, the Friends of Bolton Street Cemetery have gained considerable experience in heritage conservation which would be invaluable to volunteers in other cemeteries.

Also important is the need to optimise positive outcomes in terms of the Council's overall management objectives and related budgets. Greater recognition of the heritage in the cemeteries comes with a corresponding desire to conserve it and that comes at a cost. Community partnerships and appropriate sponsorships can potentially help to stretch the Council's budget allocations further through volunteer effort and fundraising.

3.6 Resilience

3.6.1 Objectives

- 1. To contribute to the city's resilience through emergency preparedness of cemetery services.
- 2. To contribute to the city's resilience and climate change response through ecosystem services on cemeteries land, where appropriate and within the scope of the cemeteries Vision.

3.6.2 Policies

3.6.2.1 Emergency preparedness

- 1. Maintain operational plans to ensure the provision of cemetery services in the event of emergencies involving high numbers of deaths and/or high public health risks.
- 2. Co-ordinate emergency planning and operations with the New Zealand Police, Ministry of Health, Regional Public Health, hospitals and other local authorities in the region and with the funeral / memorial sector.
- 3. Plan emergency operations to avoid potentially damaging use of significant heritage and natural environment areas in the cemeteries if possible.

Explanation

Events such as natural disasters, pandemics or civil emergencies (e.g. bombings or plane crashes) can result in heavy demand on cemetery services at short notice. Large numbers of deaths can represent a public health hazard, particularly when a pandemic is involved, which may need specialist advice from the health sector and close attention to protecting the health and safety of cemetery staff. The Council maintains a business continuity plan to ensure that cemetery services will be able to continue with minimal disruption in various emergency scenarios. The pandemic response plan was recently updated and implemented during the Covid-19 outbreak this year and includes ensuring provision for emergency storage facilities and mass burials if the need arises.

Absolutely Positively **Wellington** City Council Me Heke Ki Pōneke

3.6.2.2 Resilient communities

- Promote the health and wellbeing benefits of the cemeteries as a place with opportunities for physical activity, relaxation, connection with history and place, contact with nature, and community involvement.
- 2. Help build communities by encouraging citizens to protect and care for cemetery heritage together.

Explanation

During the community engagement for this plan people commented that it is important for cities to have quiet places of contemplation, places of special meaning and green spaces – for people's health and wellbeing. As the city grows and the density of urban development intensifies, demand for these values will increase. People sought out Karori Cemetery during the Covid-19 lockdown as a place to walk and relax.

3.6.2.3 Fire

- 1. Manage fire risk by
 - a. appropriate management of activities that are a potential fire risk
 - b. co-ordinating with Fire and Emergency New Zealand (FENZ)
 - c. working with neighbours to co-ordinate cross-boundary fire mitigation and planting fire-resistant species in areas of high fire risk.

Explanation

Fire has the potential to threaten safety, assets, neighbouring properties and set back ecosystem restoration. Open fires and fireworks are prohibited in the cemeteries (see 5.3.3, Rules).

3.6.2.4 Sustainability and ecosystem services

- 1. Manage the cemeteries in a sustainable manner to reduce the environmental impact of cemetery operational activities and public use.
- 2. Manage the cemeteries' natural areas so that ecosystem services help sustain a healthy and robust environment.
- 3. Apply best practice sustainable design, such as water-sensitive and energy-efficient design, in planning and implementing future development of existing and newly acquired land.
- 4. Encourage the use of coffin handles that can be recycled or safely burned and return plastic coffin handles to funeral directors.

Actions

- a) Undertake a sustainability audit of the cemetery operations to inform future management.
- b) Investigate the potential for carbon zero cemetery operations.

Explanation

Cemetery operations involve activities that consume energy and resources and potentially pollute the environment. The activities include those carried out directly by the Council such as cremation and mowing large areas, and activities by others such as the embalming and purchase of products such as coffins and non-biodegradable decorations on graves. The Council manages these impacts in a number of ways. For instance, the cremator, which was replaced in 2016, has an automated energy efficiency system and operates under a resource consent that meets air discharge standards, and the toilets at Mākara Cemetery are solar-powered. However, the need to mow large areas in the lawn cemeteries has an ongoing impact. During cremations it is necessary to remove the plastic handles,

Absolutely Positively Wellington City Council

Me Heke Ki Pôneke

which release pollutants if burned and these handles are effectively waste if not re-used. Metal handles, on the other hand, can be recycled. Non-biodegradable grave decorations can eventually create rubbish when they blow away or deteriorate and the plastic flowers, in particular, have been found blown into nearby streams. Composting floral tributes was suggested during community engagement but is not feasible due to the wires, ribbons and wrappings that are often included.

Some of these impacts relate to the choices that cemetery customers make and managing the impacts needs to be balanced with the principle of respecting people's customs and choices about death. For example, cremation will be the preferred choice for some people for religious reasons while other people will choose a natural burial. The Council works from the principle of supporting people's choice where possible (see 3.2.1) and will encourage sustainable practices where possible (for example, by encouraging the use of biodegradable decorations.) By returning plastic coffin handles to funeral directors, the Council can encourage their re-use or the alternative use of wooden handles that can be safely burnt.

On the other side of the sustainability equation are the ecosystem services that the natural areas within the cemeteries provide. Vegetation cover, in particular, contributes to clean air, water quality, soil conservation and flood control (by filtering and retaining runoff), and carbon storage. Nearly 20 hectares of land at Mākara Cemetery are included in Permanent Carbon Sink Initiative covenants (which will soon be transferred to the reformed Emissions Trading Scheme) and there is potential for more.

A sustainability audit of the cemetery operations will help understand the impacts of current practices and the potential for improvement and help inform decisions made during the master planning of the new cemetery area (see 3.1.2.3) and the what would be involved in achieving a zero-carbon cemetery operation to contribute to the Council's aspirations under *Te Atakura First to Zero, Wellington's Blueprint for a Zero Carbon Capital.*

4 Cemetery-specific Policies and Actions

4.1 Tawa Cemetery

4.1.1 Landscape character and amenity planting

- 1. Assess and enhance Tawa Cemetery as a heritage landscape, as guided by the proposed Tawa Cemetery heritage conservation plan (see 4.1.2 action (b).)
- 2. Maintain vegetation to prevent damaging the gravesites.

Actions

a) Investigate the stability of the back (western) boundary bank and undertake remedial action if necessary.

Explanation

Tawa Cemetery is a small and simple cemetery landscape. It sits several metres above Main Road, with a pleasant outlook across Linden to the hills beyond. The gently sloping site is mainly in grass, except for a small group of trees near the centre and a band of vegetation on the back boundary. The headstones reveal a range of styles from the very simple to more elaborate, particularly the prominent Thomas Earp memorial, which is a dominant visual feature. Much of the original layout of graves is evident but the vegetation on the back boundary has overgrown and is obscuring the back row of graves. The entrance is well marked with a lychgate.

Maintenance currently comprises regular mowing / weed eating of the lawn areas. The overgrowth on the back boundary needs to be assessed and removed or trimmed to protect the graves from further damage, as guided by the proposed heritage conservation plan (see below). Regular maintenance should include the removal of self-sown tree and shrub seedlings from the graves to avoid future regrowth and root damage.

4.1.2 Heritage recognition and protection

1. Protect, manage and promote Tawa Cemetery as an historic reserve.

Actions

- a) Propose the Tawa Cemetery for scheduling as a heritage item in the District Plan.
- b) Prepare a Tawa Cemetery heritage conservation plan, including an archaeological assessment and management plan and a long-term maintenance plan with associated guidance on best practice maintenance, of the graves and the vegetation.

Explanation

Tawa Cemetery is an archaeological site under the Heritage New Zealand Pouhere Taonga Act 2014, as it was established before 1900. The land was gifted by Edward Gibbon Wakefield, a prominent figure in the early colonial history of Wellington. The cemetery also tells a story about the early colonial settlement of Tawa, its people and its subsequent development. (See Appendix III for a brief historical summary.)

Tawa Cemetery is already classified as an historic reserve under the Reserves Act to protect and preserve it in perpetuity. Scheduling the cemetery in the district plan will provide another layer of protection, particularly to ensure the cemetery's significance is recognised in resource management consenting processes.

A conservation plan for the cemetery is proposed to guide future management of the heritage. It will involve assessing the significance and condition of the heritage features and set out future

Absolutely Positively **Wellington** City Council

Me Heke Ki Põneke

maintenance requirements. The conservation plan will guide prioritising future maintenance and repair work. In addition, a separate or associated archaeological management plan is recommended to ensure that all work within the cemetery ensures the recognition, management and protection of pre-1900 features and sites. The conservation and archaeological plans should take account of the pre-colonial history of the land or any special significance it may hold for mana whenua. A research project with mana whenua is proposed (see 3.3.2.3 action (a)).

4.1.3 Graves and monuments

Actions

- a) In consultation with the Tawa Historical Society, prepare a prioritised list of graves needing maintenance and repair, using the assessment approach outlined in section 3.3.2.3.
- b) Seek funding to enable gravesite restoration work to be progressively carried out over a number of years.
- c) Carry out the prioritised maintenance and repairs as resources permit, including using volunteer help when available for suitable tasks.

Explanation

The graves at Tawa Cemetery are in mixed condition. Some of the more prominent memorials appear to have been recently cleaned by unknown persons but others are in variable condition – broken, fallen over and overgrown. Prioritising and planning the work will be guided by the conservation plan. The Tawa Historical Society is knowledgeable about the cemetery's history and the volunteer efforts in recent decades to tidy up and better recognise the cemetery. The society may wish to be involved in further work.

4.1.4 Visitor experience

1. Periodically update the onsite interpretation board as required to reflect visitor needs.

Actions

 a) Promote the cemetery as a destination of interest by incorporating it into information about local walking opportunities and through the proposed new Council cemeteries website (see 3.2.2.5).

Explanation

The Tawa Historical Society continues to research the cemetery's history and the people buried there. The first interpretation board was installed through the society's advocacy in 2009 and has since been replaced once to include new information.

4.1.5 Community and partnerships

1. Continue to work with and encourage the Tawa Historic Society in its ongoing research and advocacy for protecting the cemetery's heritage.

Explanation

The Tawa Historical Society has been instrumental in researching most of what is known about the Tawa Cemetery and its work to date will be invaluable for the proposed heritage conservation plan. There may be further opportunities to work together on planning and implementing the cemetery's heritage conservation.



Me Heke Ki Põneke



Mgmt Plan schedule number	WCC site number	Legal description	CT Ref.	Land area	Reserve description	Gazette Reference	District Plan zoning	Notes / Actions needed
T-1	1816	Part Section 52 Porirua District	352/277	0.0986 ha	Historic Reserve, (named Tawa Cemetery Reserve)	NZ Gazette 2013/3958	Open Space B	Currently comes under the Northern Reserves Management Plan but practical management to be guided by this Cemeteries Management Plan in future.

Absolutely Positively Wellington City Council
Me Heke Ki Poneke

4.2 Karori Cemetery

4.2.1 Land administration

Actions

- a) Rationalise the land held for Karori Cemetery by:
 - i. Classifying as scenic reserve the area at the north end that is managed as Outer Green Belt, subdividing the land parcel(s) as necessary
 - ii. Stopping the road where graves are located on Rosehaugh Avenue road reserve and vesting it in the Council for cemetery purposes.
 - iii. Disposing of surplus land in the vicinity of Rosehaugh Avenue and Seaforth Terrace.
- b) Investigate potential uses of the vacant land adjacent to the Standen Street entrance.
- c) When all remaining ash plots have been purchased, close Karori Cemetery under the Burial and Cremation Act.

Explanation

Some cemetery land at the base of Johnston Hill and adjoining Otari Wilton's Bush is managed as part of the Outer Green Belt (see maps at end of this section). This land is steep and forested and has not been used for burials. It has significant natural values and the Outer Green Belt Management Plan (OGBMP) notes that it requires reserve protection. It would be classified as scenic reserve in accordance with the OGBMP. In the meantime, if there is any policy conflict in relation to this land between this plan and the OGBMP, the OGBMP will take precedence.

An area at the end of Standen Street has not been developed for cemetery use as the ground is unsuitable and the location isolated from the rest of the cemetery. This area has been suggested as a potential site for a playground to serve the northern end of Karori but is considered unsuitable due to its secluded location. Alternative uses are being investigated.

Council manages land parcels in the Seaforth Terrace / Rosehaugh Avenue area, which are surplus to cemetery needs and would be suitable for selling for residential housing (see maps at end of this section). However, inconsistencies in the land status of the formed road need to be sorted out first. Rosehaugh Avenue is a legal road but part of it contains graves and is managed as part of the Cemetery. That part needs to be stopped and vested in the Council for cemetery use. The formed road from the end of Rosehaugh Avenue to Seaforth Terrace is not legal road. It needs to be legalised to regularise its use and to give adjoining surplus land a street address before that land can be rezoned and sold. The land that is managed for cemeteries purposes cannot be sold directly by the Council. Council must work with the Crown to sell land and determine what, if any, proceeds of sale Council can then use for other activities such as reconfiguring the carpark at Rosehaugh Avenue to be a more efficient layout and purchasing new land at Mākara (see 3.1.2.2).

4.2.2 Landscape character and amenity planting

1. Maintain and enhance Karori Cemetery as a heritage landscape, as guided by the updated Karori Cemetery Conservation Plan (see action 4.2.4. action (d)).

Action

- a) Assess the impact that trees are having on the heritage in Karori Cemetery and identify the areas where tree work is required to reduce the risk of tree damage to graves, structures and infrastructure (such as retaining walls).
- b) Prepare a landscape management master plan of Karori Cemetery to integrate the long-term management and maintenance of the land, vegetation and built features, including heritage conservation work (see 4.2.4), clearly identifying areas of unique character and whatever long-term management is required to protect the character and/or manage change over time.

Absolutely Positively **Wellington** City Council

Me Heke Ki Pôneke

- c) Prioritise funding for an ongoing programme of annual tree management at Karori Cemetery.
- d) Develop a list of plant species that will be appropriate to the landscape character of the different areas and site conditions in the cemetery to guide future planting as part of the overall landscape master plan.

Explanation

The combination of built, and natural and planted elements at Karori Cemetery results in a diverse and unique heritage landscape.

The built landscape is notable for its variety. Each section of the cemetery has a distinctive character. The large areas of densely developed concrete graves are strongly influenced by topography, with some stepped down steep slopes and others aligned in an obvious grid pattern on level or gently sloping ground. In contrast, the areas of lawn cemetery (notably the armed services section) are much simpler and evenly graded. Similarly, the circulation pattern varied from wide paved roading to narrow mown pathways to steep tracks and steps. Some parts of the cemetery have a quite formal, traditional character where the grid layout is clearly evident. In other parts graves are sited less formally on steep slopes or in out-of-the-way corners. At the detailed scale, there is a fascinating range of styles and detailing evident in the graves and larger monuments and buildings. See sections 4.2.4 to 4.2.6 for policies on the cemetery's built features).

The natural topography and drainage patterns have influenced the overall layout. To the north, the steep forested slopes (now managed as part of the Outer Green Belt) remain undeveloped and provide a visually important forested backdrop to the cemetery. A tributary to the Kaiwharawhara Stream flows through this northern area and a second stream flows into it from the cemetery. This second stream cuts across the middle of the cemetery in a steep-sided gully, which is the main natural area. It divides the cemetery at a broad scale north and south and contains some visually dominant stands of mature pine and macrocarpa. The Kaiwharawhara Stream defines the east boundary of the cemetery. See 4.2.3 for policies on managing the cemetery's natural environment.

The vegetation outside of the natural areas (see maps at end of this section) is managed as amenity planting as it relates closely to the developed areas in the cemetery and needs to be managed accordingly. The amenity planting varies according to the history of cemetery development, the topography, aspect and levels of past maintenance. The types of vegetation, broadly simplified, are as follows:

- · formal lawns of the armed services and lawn cemetery sections
- · informal grassed areas on sloping ground
- gardens, such as the ash plot rose gardens, and various shrub and herbaceous borders
- planted and self-seeded trees dispersed through the gravesite sections, including pathways
- stands of mature exotic conifers, mainly associated with the steep gullies but also overhanging roadways and some burial areas
- regenerating native vegetation, mainly in the gullies and stream riparian margins.

While the lawn areas, rose gardens and some herbaceous borders are regularly maintained, there are significant deferred vegetation maintenance issues throughout the cemetery that relate mainly to damaging tree growth, despite work that has been done to remove trees causing damage. Many of the problem trees were planted but there are also self-sown trees that have developed on or too close to graves and structures such as retaining walls. Some shrub planting is also problematic. For example, flaxes have been planted directly in front of graves, blocking visual and physical access and developing invasive root growth. Flax and cabbage trees produce volumes of strappy fallen leaves that must be cleared before mechanical maintenance, such as weed-eating, can happen. Some other planting, such as recent hybrids, are out of character with the historic era of the cemetery. Maintenance in recent times has improved but there is little staffing capacity for more than the regular

Absolutely Positively **Wellington** City Council


Me Heke Ki Põneke

mowing and weed eating routines. Self-sown seedlings are now removed from graves before they develop.

The Council holds data in its GIS tree database on more than 1000 trees or tree groups in the cemetery. The trees are monitored under the city-wide tree hazard programme and are surveyed after storms for additional damage and hazard risk. Most of the tree work, is reactive, dealing to urgent tree hazard risks. There is also some scheduled tree work, however, additional assessment of the threat to graves and other built heritage features is required to help plan and quantify future work. The impact of kaka damage on trees in the cemetery will also need to be assessed. In assessing and prioritising the work a balance will be needed between reducing the threat of damage to heritage values and the benefits of tree cover, such as visual amenity, shelter and wildlife habitat. Blanket removal of trees is not advocated as it can result in greater exposure of graves to weather and potential erosion from increased direct runoff and large-scale tree removal often results in adverse public reaction. Instead, a gradual thinning of large trees is likely and, where necessary, removal of smaller trees. Under this approach a lighter tree canopy will be maintained in future. Replanting will be needed to maintain the tree framework but should be carefully planned to match suitable species, including smaller growing ones, to suitable sites where there is room for the trees to mature.

Funding will need to be prioritised for the tree work needed to reduce ongoing damage to the graves and provide for site remediation/replanting as well as removal. The work should be incremental, via an annual tree work programme, so that the change happens gradually and can be monitored and adapted if need be. Adequate resourcing will be the key.

Overall, a landscape masterplan for the cemetery is required to pull together the various aspects of heritage conservation, tree management, natural environment management and visitor needs (such as wayfinding). Considerable work will be required to get the existing situation under control and then maintain it into the future. The masterplan will provide a clear integrated direction for the long-term management and decision-making.



Eucalyptus trees planted on the eastern side of the cemetery in the 1970s to screen it from Wilton are now mature. While they provide shade, shelter and bird habitat, their root growth and fallen branches threaten to damage graves and the leaf and bark debris builds up.



Trees have been planted or allowed to develop between graves in narrow spaces that are not big enough to accommodate the mature tree. Roots often extend into nearby graves causing damage.

Absolutely Positively **Wellington** City Council

Me Heke Ki Pôneke

4.2.3 Natural environment

- 1. Manage the cemetery land that is within the Otari-Wilton's Bush Significant Natural Area (SNA) under the Outer Green Belt Management Plan (see 4.2.1 action (a))
- 2. Protect and restore the freshwater ecology in the streams that cross and border the cemetery, by maintaining or establishing streamside buffer vegetation and reduce erosion.
- 3. Support community initiatives to care for the streams and monitor stream health through partnerships and wider programmes within the Kaiwharawhara catchment, such as Sanctuary to Sea/ Kia Mauriora te Kaiwharawhara.
- 4. Encouraging native forest to regenerate in the stream gullies except where there are records of burials being present.
- 5. Continue to monitor the exotic conifers in the natural area of the cemetery and allow to age and fall naturally, subject to selective pruning or removal where necessary and feasible for safety or heritage protection.
- 6. Manage weeds and pest animals in accordance with *Our Natural Capital Biodiversity Strategy* and Action Plan.
- 7. Encourage and support community participation in weed and pest animal control, restoration planting and ecological monitoring.
- 8. Apply best practice water sensitive design when developing new infrastructure or maintenance works within the cemetery, to protect freshwater values.

Action

- a) Work with the community and experts to investigate how to manage the riparian bank above the Kaiwharawhara Stream for stream health without damaging the graves on the lower slope.
- b) Consider the potential ecological impacts of some heritage plant species and how to manage those impacts when developing the amenity planting list (see 4.2.2 (action e).

Explanation

The Karori Cemetery is located in an area that would originally have been clad in native lowland forest. The cemetery land was cleared for settlement but secondary forest has regenerated on the slopes and stream gully at the north end of the cemetery. That regenerated forest is part of the Otari-Wilton's Bush Significant Natural Area (SNA) and is already managed as part of the Outer Green Belt so that the whole SNA is managed consistently. The SNA part of the cemetery will be classified scenic reserve and added to the Outer Green Belt. The relevant Outer Green Belt policies will be applied to that part of the cemetery in the interim. The remaining natural environment areas (see maps at end of this section) will be managed according to this plan.

The cemetery lies within the Kaiwharawhara Catchment. Kaiwharawhara Stream flows along part of the cemetery's eastern boundary. It is an important freshwater environment and wildlife corridor that connects Zealandia, Otari-Wilton's Bush and Te Whanganui a Tara (Wellington Harbour). It's protection and restoration are objectives in the Council's biodiversity strategy, *Our Natural Capital*. The collaborative initiative, Sanctuary to Sea/Kia Mouriora te Kaiwharawhara, aims to protect these values in the catchment. There are some graves located quite low down the slope above the Kaiwharawhara Stream. The recent removal of some large trees in the vicinity for clearance below a power pylon has opened up the area to weed growth and revealed the proximity of some graves to the stream. Any riparian restoration should take into account the potential impact on these graves.

The tributary stream across the cemetery is fed mainly from suburban stormwater sources and flows into the cemetery near the end of Standen Street. There are two culverts, the lower of which was remediated for fish passage in 2017. In 2018, students from Wellington East Girl's College surveyed the water quality, habitat, macroinvertebrate and fish population as part of the 'Te Awa

Absolutely Positively **Wellington** City Council

Me Heke Ki Põneke

Kaiwharawhara Restoration Plan', a restoration partnership under the 'Mountains to Sea, Wellington' education programme. Banded kokopu and a long fin eel were found. The stream's ecological health was found to be moderate to good but with increasing problems of sedimentation due to bank erosion, riparian weed growth, moderate contamination and rubbish. Plastic flowers blown from the cemetery pollute the stream and eventually end up in the harbour. Objectives of the ongoing project are to stabilise the banks and riparian stream margin to improve stream habitat, keep stream clear of rubbish and improve water quality.

The Council generally manages exotic conifers on its reserve land for ecological and/or recreational benefits, allowing trees to age and fall naturally. Those in the natural areas of the cemetery will be managed in this way. Gradual thinning is an option but must be done carefully to avoid destabilising the whole tree group. Removal is considered a lower priority than other exotic confers and other tall trees that are growing within the developed areas of the cemetery,

Weed and pest animal control is managed as part of the Council's city-wide programme taking into account the cemetery's proximity to the Otari-Wilton's Bush SNA and the Sanctuary-to-Sea corridor. One aspect of heritage planting in the cemetery that should be considered is the weedy nature of some plant species that might have been used traditionally. Where the heritage value indicates continued use, management will be needed such as confining to small areas or preventing berry/seed development. Community volunteers are involved in predator trapping on the adjacent Outer Green Belt but there is currently a gap in the trapping coverage above the cemetery.

4.2.4 Heritage recognition and protection

1. Protect, manage and promote Karori Cemetery as an historic place in a manner that is compatible with its continuing cemetery purpose.

Actions

- a) Seek to have the heritage at Karori Cemetery recognised and protected in the following ways:
 - i. Propose listing the cemetery as a Category I Historic Place in the Heritage New Zealand / Rārangi Kōrero List
 - ii. Propose scheduling the Main Chapel, Servicemen's Arch and two columbaria as heritage items in the Wellington City Council District Plan
 - iii. Propose scheduling the cemetery as a heritage area in the Wellington City District Plan
 - iv. Classify as an historic reserve under the Reserves Act, after the cemetery is closed (see 4.2.1 action (c).
- b) Consult mana whenua and the community about renaming Karori Cemetery to reflect the original Māori name for the area.
- c) Carry out an archaeological assessment and prepare an archaeological management plan of Karori Cemetery to identify the areas (including graves) where an archaeological authority from Heritage New Zealand Pouhere Taonga would be required before work could be completed.
- d) Review the *Karori Cemetery Conservation Plan 2003*, update as necessary, including consideration of tree management as part of the cemetery's heritage landscape. Include a long-term maintenance plan with guidance on best practice maintenance, integrated with the proposed landscape management master plan for the cemetery (see 4.2.2 action (b)).

Explanation

Karori Cemetery is an archaeological site under the Heritage New Zealand Pouhere Taonga Act 2014, as it was established before 1900. The cemetery holds significant history about Wellington's colonial settlement, its people and its subsequent development. (See Appendix III for a brief historical summary.) Therefore, the Council intends to manage the cemetery as an historic place while also maintaining an appropriate atmosphere for a cemetery. Funerals and cremations at the chapels and

Absolutely Positively Wellington City Council

Me Heke Ki Pôneke

crematorium, interments and disinterments can continue even after the cemetery is closed under the Burial and Cremation Act.

The Cemetery Management Plan 2003 and Karori Cemetery Conservation Plan 2003 both proposed the forms of recognition and protection in action (a) above but these were not actioned. Those proposals were based on comprehensive research that was carried out at that time, which demonstrated the high heritage value of the cemetery and the features within it. More detailed research may be required when preparing the various listing applications and could be done when reviewing the conservation plan. More knowledge of the pre-colonial and subsequent Māori history associated with the land is needed. A research project with mana whenua is proposed (see 3.3.2.3 action (a)). Consultation with mana whenua is also required about the word 'Karori', which is a shortening of the original Māori name 'Kaharore', meaning 'the ridge for snaring birds'. The question of renaming the suburb has been raised in the local community. The Burial and Cremation Act requires Ministerial approval to change the name of a cemetery.

The need for an archaeological authority for work on gravesites will only be triggered where: the grave originated before 1900, the last known activity was also pre-1900 and the proposed work involves intrusive activity such as removing features for repair, reconstructing features or carrying out earthworks for additional interments or disinterments. Many of the pre-1900 graves in Karori Cemetery may have had subsequent burials or altering activity since 1900 and would not, therefore, need an archaeological authority. Identifying the areas of the cemetery (including graves) that do and don't need an authority would be useful for:

- identifying the graves where Heritage New Zealand Pouhere Taonga would need to be contacted if a further interment or disinterment was requested
- grouping proposed work requiring an archaeological authority together under a single application.

The 2003 conservation plan included information about the condition of the cemetery and recommendations for action. Another 17 years have passed and little heritage conservation work has happened so it is timely to update and review it in the light of subsequent change in the condition of the cemetery and the need to plan for better tree management (see 4.2.2). The updated heritage conservation plan will guide prioritising future maintenance and repair work. It needs to be integrated with the master plan to ensure long-term heritage conservation of structures and graves is coordinated with the long-term landscape management and maintenance.

If the heritage at Karori Cemetery is formally recognised in the ways proposed above, community expectations about its conservation are likely to rise. More will need to be done in the way of regular maintenance and heritage conservation work, with financial and resourcing implications (see section 3.7.)

4.2.5 Graves and monuments

- 1. Carry out the prioritised maintenance and repairs as resources permit, including working with volunteer help when available for suitable tasks.
- 2. Where appropriate, issue single permits to approve maintenance and repair work on multiple graves and monuments in the prioritised list.

Action

- a) In consultation with the Friends of Karori Cemetery, prepare and maintain a prioritised list of graves needing maintenance and repair, using the assessment approach outlined.
- b) Seek funding to enable enough gravesite restoration work to be carried out to see a substantial improvement in the general condition of the graves at Karori Cemetery over the next ten years.

Explanation

Absolutely Positively Wellington City Council
Me Heke Ki Pöneke

Karori Cemetery contains a huge collection of some 86,400 graves that vary from the simple to the formal and elaborate. Many graves are not marked in any physical way. The types of grave and some other memorials are described in Appendix V.

Many of the gravesites at the cemetery are in deteriorated condition. This deterioration is partly due to natural weathering and the effects of time. For example, the unreinforced concrete slabs that cover many of the graves have cracked and/or collapsed because the burial remains have broken down and the underlying ground slumped. In many places graves have been damaged by tree growth, including the effects of invasive root systems, branch and tree fall. Erosion from runoff is another damaging force in places. Unfortunately, some graves have been damaged due to ill-advised maintenance activities.

The focus of the next ten years is intended to be firstly on assessment and planning for improvements and then to begin a programme of work to halt the decline.

4.2.6 Buildings, Infrastructure and facilities

- 1. Continue to use the office building at Karori Cemetery for cemetery administration and public enquiries.
- 2. If Karori Cemetery is closed under the Burial and Cremation Act in future, continue to use the two chapels for funeral services and operate the crematorium.
- 3. Use the Mortuary Chapel (Shelter) as an information centre and base for cemetery tours and other activities run by the Friends of Karori Cemetery.

Action

- a) Seek the renaming of the Mortuary Chapel in the Heritage New Zealand / Rārangi Kōrero List and the district plan as 'The Shelter' to better reflect its original purpose.
- b) Carry out required maintenance and proposed restoration of the Mortuary Chapel (Shelter), subject to preparing a conservation plan to guide the work and obtaining an archaeological authority.
- c) Investigate the feasibility of providing an additional public toilet accessible from the Small Chapel, subject to heritage assessment to ensure heritage values will be protected.
- d) Continue to refurbish the Main Chapel to improve its appeal, accessibility and range of facilities for funeral and other appropriate uses, including increased capacity if feasible.

Explanation

- 7. Each of the existing buildings has had a role in the history of the cemetery's development, whether for funeral services, cremations, storage, staff facilities, office space or public enquiries. The chapels and crematorium are recognised historic buildings (see Appendix III) and the other buildings have been developed to provide for functional needs. Even after the cemetery eventually closes, it is likely that all these buildings will continue to be used for similar functions. However, that is not to preclude the possibility that the buildings might be used differently in future. The principle of sustainable re-use is supported provided that any new use is sensitive to the cemetery setting and involves minimal change to those buildings with identified heritage values.
- 8. The Mortuary Chapel (or Shelter) is sited at an ideal location for an information centre. It is a distinctive, easily recognised landmark feature down the main drive at a convenient central point, close to the older sections of the cemetery. Its location beyond the chapels and crematorium also separates it from the main focus of bereavement services. The building was originally a shelter for mourners. It was a gathering point in the cemetery and that will be reinstated with the new use. For this reason, it is proposed to officially rename it as 'the Shelter' to better reflect its original purpose and new use. The building is due for repainting, which will be an opportunity to also restore some original features including decorative roof detailing and copper guttering. The building was originally an open structure but it is not proposed to open it up again. Instead, re-glazing is proposed with

Absolutely Positively **Wellington** City Council

Me Heke Ki Põneke

appropriately designed security shutters. As it is a listed heritage building all maintenance and restoration work must be done according to an up-to-date conservation plan and necessary approvals sought.

People attending funerals at the Small Chapel who have limited mobility have difficulty in accessing the public toilets near the office or in the Main Chapel. Therefore, the feasibility of providing a new toilet within easy reach of the Small Chapel will be investigated, bearing in mind the potential impacts on the heritage buildings and other heritage features in the vicinity.

9. The Crematorium and Small Chapel and the Main Chapel have all been earthquake strengthened in recent years. While the Small Chapel is popular for its heritage character and intimate size, its small size is a limitation. The Main Chapel is larger and has its own entrance on Rosehaugh Avenue, with a sizeable parking area. The quiet setting and easy, flat access are advantageous but improvements would make it more appealing. The outdoor courtyard has been upgraded and further work is planned under the asset management programme to improve the indoor-outdoor connection, upgrade the toilet facilities and add a small kitchenette. These improvements will enable people to undertake simple self-catering – an option that would support those wishing to organise their own funerals. Other improvements that would potentially boost usage include additional seating, if feasible, to cater for larger funerals and reconfiguring the car parking layout to optimise its capacity. Refurbishment might also open up the potential to increase use and revenue by hiring out the building for other purposes such as weddings, talks or recitals at times that would not clash with funeral use. The building's separate street entrance means that it can be accessed for such purposes independent of the cemetery. The building's heritage value is noted in section 4.2.4.

4.2.7 Visitor experience

- 1. Encourage recreational use and enjoyment of the historic landscape and natural environment at Karori Cemetery, while managing potentially conflicting activities.
- 2. Encourage and support the provision of guided and self-guided cemetery tours aimed at guiding visitors and offering an interactive form of interpretation about the cemetery values, history and stories of interest. Guided tours are subject to approval by the Cemeteries Manager, who will take into account the potential impact on the cemetery environment and other visitors, including:
 - i. The number of people allowed in each tour group
 - ii. The frequency of the tours
 - iii. The steps that would be taken to avoid tours coinciding with sensitive cemetery activities such as funerals and interments.

Actions

- a) Research the historical naming of roadways, paths, areas and sites within the cemetery to inform the development of a way-finding strategy.
- b) With reference to the proposed Cemeteries Visitor Experience Strategy (see 3.4.2.3) develop:
 - i. As the first priority, a Karori Cemetery Way-Finding Signage Plan that:
 - reflects an assessment of circulation patterns, common destinations and loop routes
 - an audit of existing signage
 - reflects naming used historically at the cemetery
 - includes sign design specifications for functionality and appropriate heritage style.
 - ii. As the second priority, a Karori Cemetery Interpretation Plan.
- c) Gradually implement the wayfinding and interpretation strategies, as resources permit
- d) Develop a new track between the cemetery and Ian Galloway Park.

Absolutely Positively **Wellington** City Council

Me Heke Ki Põneke

- e) Develop an entrance to the Outer Green Belt at the end of Standen Street with a map board to direct Outer Green Belt users.
- f) Develop a new shared track from the Standen Street entrance to the shared Cemetery to Skyline Track, to divert bike riders away from the cemetery.

Explanation

Karori Cemetery is increasingly popular for recreational activities, including exercise-related such as walking, running, cycling and dog-walking and heritage-related such as finding graves for genealogical interest and simply exploring the older sections and reading the headstone inscriptions. At the same time, funeral services and cremations continue to occur at the chapels and crematorium, interments continue in the ash plot areas and from time to time on family graves, ashes continue to be scattered in approved areas and the bereaved still come to the office for assistance. Most of these cemetery-related activities will continue to varying degrees, even after the cemetery is closed – certainly for the duration of this management plan. Therefore, activities are managed under Rules section to ensure they are appropriate to a cemetery and to encourage respectful behaviour.

It is likely that the cemetery's proximity to the adjacent Outer Green Belt and the playing fields at lan Galloway Park boosts recreational activity in the cemetery because of the opportunities for loop walking and bike riding routes that pass through the cemetery. For instance, visitors can incorporate the cemetery into a loop walk up Johnston Hill or through Otari-Wilton's Bush. Overall, this is a positive thing because more people discover the cemetery and with that comes appreciation of its heritage and unique character. A recent track audit recommended that a new 50-metre track be developed to better link lan Galloway Park and improve loop walk opportunities. It's development would be an opportunity to improve the currently difficult access to graves above Kaiwharawhara Stream.

Most of the 'through' recreational use is compatible but there have been a few incidents of disrespectful mountain biking behaviour, where bikers have used graves as jump-offs and there is potential for conflict between those on foot and those on bikes on the narrow paths in the cemetery. For these reasons, cycling and mountain biking is restricted to those wider paved routes that are maintained for vehicle use and to any tracks that are specifically signposted as being for shared use.

Mountain bikers will also be encouraged to access the Outer Green Belt via Standen Street, where land currently held for cemetery purposes will be transferred to the Outer Green Belt (see 4.2.1). There is just one shared track that is accessible from the cemetery – the Cemetery to Skyline connector route. All other tracks into the Outer Green Belt are for walking-only use. Currently, bikers access this shared track via the paved vehicle routes in the cemetery but it is proposed to extend the shared track to divert mountain bikers directly to Standen Street, where a minor Outer Green Belt entrance will be developed.

Overseas, cemetery tours focusing on the heritage and historical stories of interest have proved popular, as have guided tours at Karori Cemetery (now run by the Friends of Karori Cemetery). Tours that emphasise the particular themes, physical character and stories of the people interred there can build a vivid sense of place, local identity and appreciation of the heritage. They also offer an interactive shared experience whereby visitors explore together with a knowledgeable guide. The tours are an attraction and have the added benefit of promoting awareness and appreciation of the cemetery's heritage. Guided tours need to be managed, however, to ensure that they do not cause inappropriate noise and distraction near the bereaved and do not undermine the peaceful atmosphere that is valued by both family and recreational visitors. Self-guided cemetery tours will also be encouraged, linked in with the implementation of the Karori Cemetery way-finding and interpretation plans.

The wayfinding and interpretation plans will address a significant current issue, which is the difficulty visitors have in finding their way around the cemetery and finding specific plot locations. The implementation will be by a combination of onsite signage and digital applications. Onsite signage will be planned and designed to give adequate directional guidance and information without cluttering the cemetery. Digital applications will enable people to locate their current position and find their desired

Absolutely Positively **Wellington** City Council

Me Heke Ki Põneke

route using interactive online mapping, which can also be linked to cemetery records and interpretation material. Improved wayfinding will be a time saver for cemetery staff by reducing the need for visitors to ask for help.

4.2.8 Community and partnerships

- Continue to encourage, support and work with the Friends of Karori Cemetery to achieve shared objectives in the management of Karori Cemetery through an agreed Memorandum of Understanding.
- 2. Continue to work with and support community groups who undertake special projects or educational events at Karori Cemetery.
- 3. Encourage regular visitors to become involved in volunteer activities at Karori Cemetery.

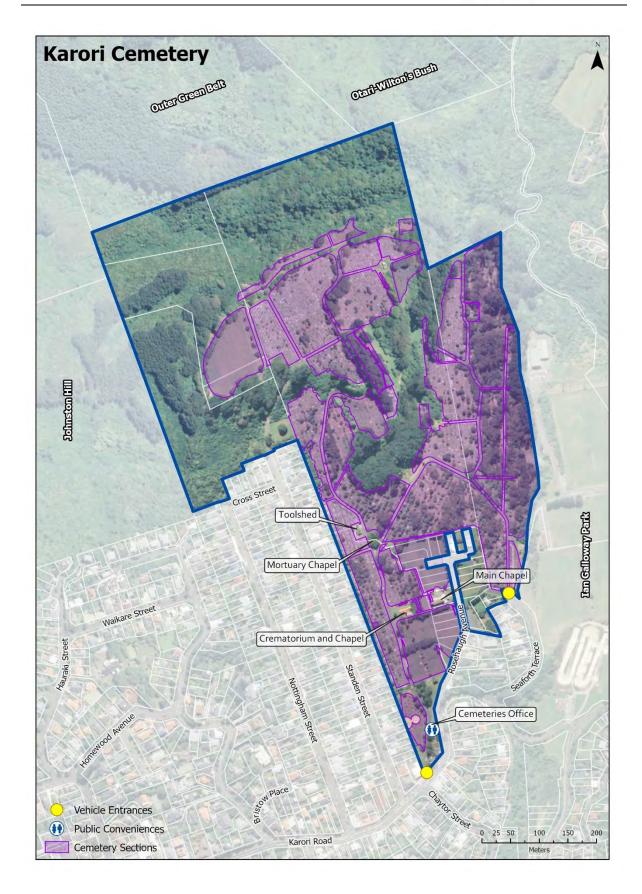
Explanation

Karori Cemetery is increasingly valued by the community for a variety of reasons. Many people have a personal connection with it through past family burials and cremations. Interest in genealogy is seeing increasing numbers of people wanting to refer to the cemetery's records and locate and visit gravesites. As noted in section 4.2.7 it is also popular for recreation. Heightened use appears to be generating more interest and appreciation of the cemetery's heritage. In recent years, cemetery tours and heritage awareness programmes, such marking the centenary of the 1918 flu epidemic, have boosted interest.

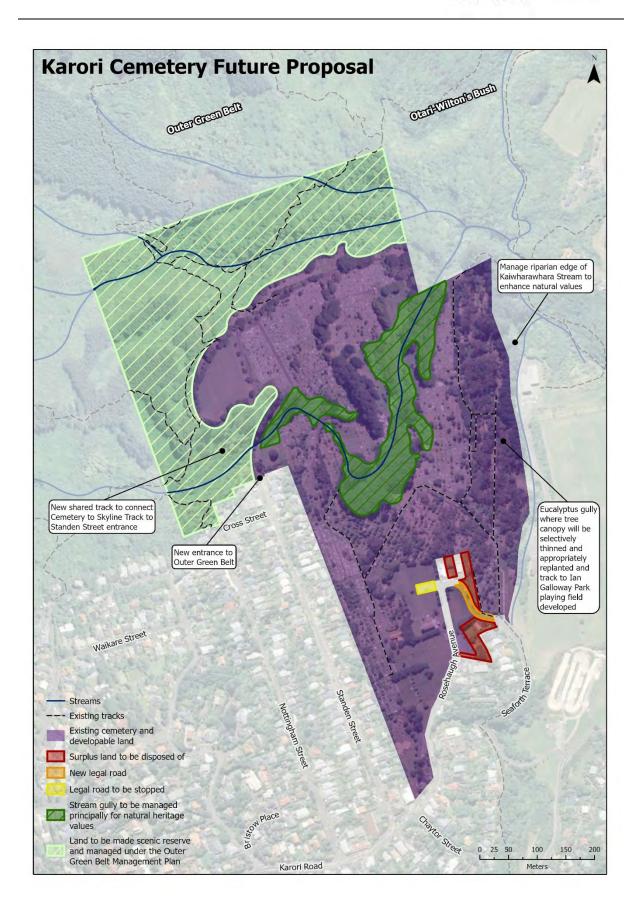
The establishment of the Friends of Karori Cemetery in January 2020 reflects this growing interest and appreciation of the cemetery. The Friends and the Council have shared objectives to support the preservation, protection and enhancement of the heritage, recreational and ecological aspects of the cemetery – and to promote public interest in the cemetery. The Friends plans include running regular working bees, undertaking research and publication of findings, tree planting, and regular communication to engage the community and promote awareness.

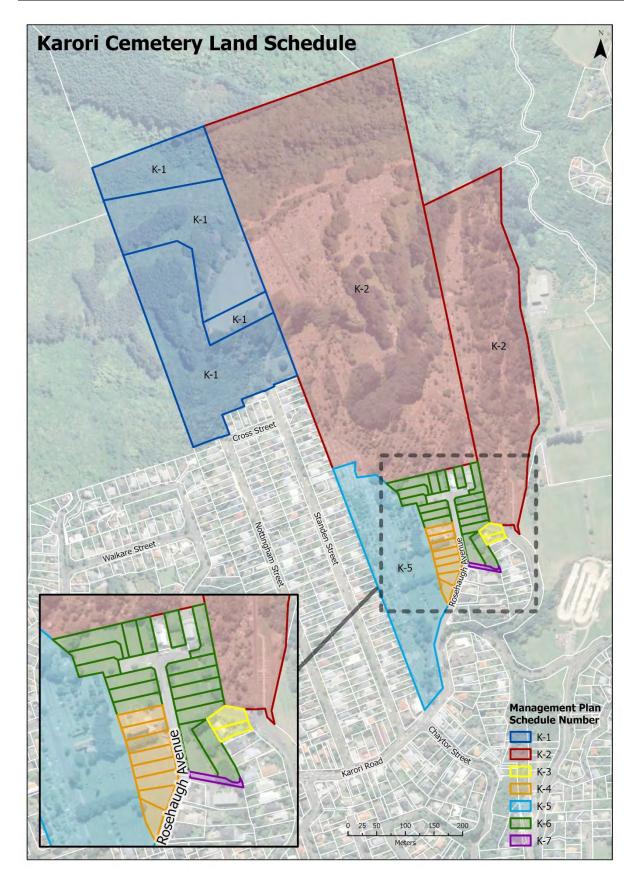
A Memorandum of Understanding between the Friends and the Council has been agreed, which sets out a series of operating principles of working in collaboration, including regular communication and acknowledgement that any grave cleaning and maintenance work carried out by the Friends will be subject to Council approval by permit. The Council will enable the Friends to access the Shelter, help establish it as an information centre and use it as a base for its community activities, including tours. Their onsite presence is likely to help alleviate some of the pressure on cemetery staff to answer enquiries and will no doubt encourage community engagement with the cemetery. The Council will also provide the Friends with a tool shed for storage of equipment and heritage items awaiting restoration.

At various times, community groups such as local cadet and scout groups have visited the cemetery as part of their youth development programmes. As noted in 4.2.3 Wellington East Girls High School is involved in an ongoing stream restoration project. There is also potential for city-wide programmes such as Predator-Free Wellington to generate volunteer activity in the cemetery. Such activities can facilitate understanding the cemetery's heritage values and encourage active involvement.



Me Heke Ki Põneke





Absolutely Positively Wellington City Council

Me Heke Ki Põneke

Mgmt Plan schedule number	WCC site number	Legal description	CT Ref.	Land area	Reserve description	Gazette Reference	District Plan zoning	Notes / Actions needed
K-1	1141	Pt Sec 33 Karori District	626/83	10.1588 ha	Not a reserve		Open Space B	All the land in CT 626/83 is held freehold by the Council, however two parts of it are tagged for cemetery purposes by the 1938 and 1962 Local Legislation Acts. This legislation authorises WCC to use 3.7885 ha for cemetery purposes.
								Actions Propose surveying the area managed as Outer Green Belt, classify as scenic reserve and continue to manage as Outer Green Belt.
K-2	1141	Pt Sec 31 and Pt Sec 33 Karori District	34D/19 6	27.1783 ha	Not a reserve		Open Space B	Land set apart for cemetery purposes, pursuant to the Public Works Act 1981, NZ 1989/2169(doc B.009893.1).
K-3	1141	Lot 30 Pt Lot 31 DP 9848	20D/72 4	0.1075 ha	Local Purpose Reserve (site for municipal buildings)	NZ Gazette 1980/2711	Open Space B	Land reserved for municipal purposes, NZ Gazette 1950/1864 (changed from Cemetery purposes to municipal purposes). Vested as a reserve for municipal purposes, NZ Gazette 1950/1865, pursuant to Public Reserves, Domains & National Parks Act 1928. In 1980 the land was classified under the Reserves Act 1977 as a Local Purpose Reserve (site for municipal buildings), NZ Gazette 1980/1147. Part of the reserve (being part lot 31, DP 9848) was revoked, NZ Gazette 1980/2711, looking at the aerial this would have been done to better align the boundaries. Order in Council 433545 authorising the laying off of an under-width street.
K-4	1141	Lots 37 38 39 40 41 42 43 44 on DP 9848	578/53	0.4944 ha	Not a reserve		Open Space B	Held for cemetery purposes, acquired under the Public Works Act for cemetery purposes – not a reserve. Section 23 Local legislation Act 1938 – authorises WCC to use for cemetery purposes
K-5	1141	Lot 1 A 316. Pt Sec 33 of the Karori District	485/211	3.5941 ha	Not a reserve		Open Space B	Council freehold, held for Cemetery purposes. Heritage buildings 165, 164/1 and 164/2 listed in Wellington City District Plan.
K-6	1141	Lots 2, 3, 4, 5, 7, 9, 10, 11, 12, 13, 14, 33, 34, 35 and	568/5	1.4321 ha	Local Purpose (Cemetery)	NZ Gazette 1989/4484	Open Space B	B.040425.1 Gazette Notice classifies the land to be Local Purpose (Cemetery) Reserve, subject to the Reserves Act 1977 (NZ Gazette 1989/4484). Order in Council 1504 exempting Rosehaugh Ave from Sec 128 PWA subject to a

Absolutely Positively **Wellington** City Council Me Heke Ki Pôneke

	ζ
	nent
	achr
ie	Att
	3.2
	\Box

		36 DP 9848 and Sec 78, and Pt Sec 79. Karori District			Reserve		building line. Certificate K 8692 – relates to a common drain over land. Fencing covenant 252375 (Lot 11). Order in Council 433545 authorising the laying off of a proposed street. Docs. 570814,776668 & 797039 refer to changes in appellations/legal descriptions. Actions. Rationalise and dispose of surplus land areas as per section 4.2.1, Land Administration in this plan, Actions 1 (b) and (c).	em 3.2 Attad
K-7	1141	Sec 87 Karori District	8A/560	0.0322 ha	Not a reserve	Open Space B	Subject to section 59 of the Land Act at 1948, this section refers to mineral rights being reserve by the Crown.	Ite

Land for addition to Karori Cemetery.

Legal description	Location	Notes / Actions needed
Legal road, Rosehaugh Avenue	Northwest arm of Rosehaugh Avenue	Actions. Propose legal road stopping of the area where graves are located, vest in the Council for cemetery purposes and zone as open space in the district plan.

Absolutely Positively Wellington City Council
Me Heke Ki Poneke

4.3 Mākara Cemetery

4.3.1 Land administration

- 1. Subject to the outcomes of the proposed master plan of the existing cemetery land and any new land the Council acquires, rationalise the Council's cemetery-related land at Mākara by:
 - i. disposing of any land that is surplus to cemetery purposes and surplus to achieving the Council's strategic open space management objectives, or
 - ii. surveying off and classifying as recreation reserve or scenic reserve under the Reserves Act any land that is surplus to cemetery purposes and is to be retained as part of the Council's open space network.
- 2. Continue the existing Wellington Pony Club grazing lease over land on the east side of Makara Road until the lease expires. Consider use of the grazed land beyond the current lease in the context of new master plan (4.3.1(1)).

Explanation

The land currently held for cemetery purposes at Mākara was historically acquired as large rural blocks of variable topography. In 2018 it was found that very little of the remaining undeveloped land is suitable for cemetery development (see 3.1.2.2). It is now timely to review whether to retain or dispose of the remaining land in the light of wider strategic policies and the likely land purchase of adjacent land for expansion (see 3.1.2.3). Most of it has open space values that warrants continued Council ownership, including future potential recreational links to the Outer Green Belt, recreational opportunities in the local area, existing and potential carbon farming, and biodiversity and freshwater protection. Any land that is to be retained for open space values rather than cemetery purposes will eventually be classified as reserve land under the Reserves Act to clarify the Council's management objectives and appropriately protect the open space values.

4.3.2 Landscape character and amenity planting

1. Maintain and enhance Mākara Cemetery as a countryside cemetery of sweeping lawns defined by specimen tree planting and areas of native bush that frame views out to the surrounding rural landscape.

Actions

- a) Assess the need for potential improvements by reviewing the functionality, visitor amenity and maintenance regime of the existing cemetery area (see maps at end of this section), including:
 - i. Adequacy of the tree framework and suitability of species
 - ii. Maintenance issues
 - iii. Accessibility, including provision of seating and footpaths
 - iv. Potential to enhance the children's section
 - v. Potential to provide more ash circles / ash walls
 - vi. Adequacy of facilities such as water taps and bins
 - vii. Adequacy of way-finding signage, including roadside entrance signs
 - viii. Potential to develop wildflowers as a feature.

If the adjacent land is acquired carry out the review as part of master planning the cemetery extension (see 3.1.2.2 & 3.1.2.3).

Absolutely Positively Wellington City Council
Me Heke Ki Pöneke

- b) Plan a landscape management work plan, based on the results of the review, for gradual implementation.
- c) Develop a list of plant species to guide future planting of the tree framework, amenity specimen trees, shrub and herbaceous borders, that will be appropriate to the landscape character and suited to the site conditions.
- d) Offer commemorative planting in groves along the Makara Road edge, based on a landscape plan.

Explanation

Feedback during the engagement for this plan showed that, overall, visitors appreciate the countryside setting and lawn cemetery character of Mākara Cemetery, with its peaceful atmosphere and spacious layout. The cemetery's tidy condition attracted positive comment although people noted the problem of windblown rubbish that collects in fences and vegetation (see 3.2.2.3, gravesite decorations). The cemetery has been developed along the top of a low spur above Mākara village. The site is exposed to wind that funnels up the valley and people do comment about the wind. Over time, though, vegetation growth on the steeper ground has developed and provides some shelter as well as a pleasant green edge to the cemetery areas. Specimen tree planting along the main driveways has also now developed sufficiently to provide a formal tree framework along the main driveways and defines some of the burial sections. The planting is a mixture of species, which reflect different phases in the cemetery's development. The main species are cypress, conifer, Norfolk Island pine, ngaio, alder, pohutukawa, and, more recently, totara. Community engagement included requests for more trees and there is potential for more specimen or group tree planting to improve the amenity of some areas. However, it needs to be well thought out, to avoid creating future maintenance problems.

It is timely to review the landscape management at the same time as the master planning of the adjacent land is done, so that any further improvements or new features within the existing cemetery and the interface between the existing and new cemetery areas are well integrated. It would also be helpful to understand the practical site challenges that have been encountered in developing the existing cemetery, such as the prevailing wind and gravesite layout on sloping ground.

The review should also address the potential to develop more interment and commemorative options at the cemetery. The ash circles and ash walls have been popular and there is continuing demand. An area for teenage and young adult burials, with a distinctive character that would reflect the age group has also been suggested. The existing children's section is in a peripheral part of the cemetery and feels somewhat isolated. This is an area where families often have other young children with them when they visit and the addition of a focal point for young siblings could help families to spend quiet time together – for example, some seating near a subtly designed landscape feature, such as large rocks, which would be both a natural feature and something for children to touch and explore. Recent shelter planting along the nearby road edge will help provide a more intimate atmosphere.

The area along the Makara Road edge is comparatively level and it was, until recently, to be developed for burials. Geotechnical investigations found it to be unsuitable. It is now proposed to use the area for commemorative tree planting graves (see 3.2.2.3). This use would visually enhance the approach to Mākara Village and also be an opportunity to restore indigenous lowland forest species that are now rare, such as swamp maire. The landscape plan should provide guidance on layout, species and the development of access to the site.

Introducing more wildflowers in areas that are unsuited for graves is suggested for investigation for the following reasons:

The seasonal interest would be an added attraction for visitors



Absolutely Positively Wellington City Council

- Patches of relatively informal wildflower meadow would be in keeping with the countryside setting
- It might be possible to reduce the frequency of mowing maintenance on areas between the developed lawn cemetery areas
- Visitors could be encouraged to pick the flowers for placement on graves as an alternative to plastic flowers.

Some wildflowers have already naturalised, as in the natural burials area depicted. The feasibility of the idea would need to be investigated, including: identifying suitable areas, seeking advice from Council's ecology and horticultural teams as to suitable non-invasive species and how best to establish and maintain meadows, implications of the maintenance regime for staff and potential fire risk.

4.3.3 Natural environment

- 1. Protect and restore freshwater ecology in the streams by maintaining and enhancing native riparian buffer vegetation.
- 2. Manage weeds, pest animals and forest restoration efforts in accordance with *Our Natural Capital Biodiversity Strategy and Action Plan.*
- 3. Monitor the exotic tree planting in the natural areas of the cemetery and allow to age and fall naturally, subject to remedial work where necessary for safety.
- 4. Continue to manage the areas under Permanent Forest Sink Initiative covenants for carbon sequestration and investigate the potential to register additional areas.
- 5. Encourage and support community participation in weed and pest animal control, restoration planting and ecological monitoring on existing cemetery and new cemetery land.

Explanation

The maps at the end of this section show the areas of land that have been developed or are suitable for cemetery purposes and the substantial areas of other land that is unsuitable for cemetery use. The other land comprises several gullies and watercourses, including part of North Mākara Stream, steep hillsides and some low-lying areas on both sides of Makara Road. Apart from the area leased for grazing on the east side of Makara Road, most of this land is regenerating to native vegetation. The native regeneration is more advanced in the water courses and gullies and south-facing slopes. The more exposed steep hillsides have mainly reverted to gorse from former pasture and native regeneration is starting to come through. The gullies within the cemetery contain a mix of exotic conifer and eucalyptus planting, native regeneration and weedy growth, including pampas grass and wildling pines. Rabbits are a particular problem, noted by visitors, as they dig into the lawn areas above graves. Currently, 19.9 hectares of land are registered for carbon sequestration and there is potential for more areas to be registered, especially on the grazing land if the existing lease were to end.

The land that is not suitable for cemetery use, then, has existing and potential biodiversity value, particularly in the North Mākara Stream gully where forest regeneration is more advanced. The vegetation also provides ecosystem services by protecting water and soil values on riparian or steep land and storing carbon. Managing these areas also holds the potential to enhance ecological connectivity with the Outer Green Belt, most particularly up the North Mākara Stream Valley but also up to Mākara Peak where an ecological restoration programme is happening within the mountain bike park. Ultimately, the inclusion of these areas in the Outer Green could be considered.

Currently, the ecological management of these areas comes within the scope of the city-wide restoration planting, pest animal and weed management programmes. Little has been specifically planned in respect of the cemetery to date, pending decisions on the future of the extra land. Approximately 500 to 1000 native plants are supplied from the Council nursery, which are planted in the natural burials area and on other sites in the gullies and banks around the edge of the developed

Absolutely Positively Wellington City Council

Me Heke Ki Põneke

cemetery area. This latter planting serves a dual purpose of replacing gorse with a more attractive green edge as well as enhancing biodiversity. There is potential to further plan the weed control and native planting to specifically target problem areas and enhance existing areas of native regeneration with longer-lived tall species.

4.3.4 Heritage recognition and protection

Actions

- a) Research the history of Mākara Cemetery to help identify its heritage values and clarify the terms of historic plot purchases.
- b) Prepare a Mākara Cemetery heritage conservation plan to protect the identified heritage values, including a long-term maintenance plan linked to the landscape management plan (see 4.3.2 action (b)), with guidance as appropriate.

Explanation

Mākara Cemetery is the newest of the Council's cemeteries but it is now more than 50 years old and already reflects the history of its era - the landscape-lawn style of cemetery design, for instance. It is likely that, as at other cemeteries, there are burials of historic interest. The ongoing burials will be the heritage of the future. The proposed research should cover the pre-colonial history of the land and any special significance it may hold for mana whenua. A research project with mana whenua is proposed (see 3.3.2.3 action (a)). Another important aspect of the research is to trace past policies and the deeds of interment that were used at Mākara Cemetery. The 2003 management plan suggested that the lawn cemeteries could be developed in future by 'moving the plaques to a memorial setting and creating amenity areas (lawns, plantings and flower beds)'12. While there are no plans to do this in the immediate future, the future management of the plaque lawn and plots sold for specified time periods has been identified for the next review of this management plan (see 3.2.2.2) and the relevant history would be useful information for then.

4.3.5 Visitor experience

- 1. Encourage recreational use and enjoyment of Mākara Cemetery as a peaceful open space in a rural, while managing potentially conflicting activities.
- 2. Consider the potential for developing:
 - i. A short loop walk at the cemetery, and
 - ii. Recreational track connections to the Outer Green Belt .
- 3. Inform cemetery customers of the facilities available for funeral services at Mākara Village.

Action

a) Investigate, in consultation with the funeral sector, the adequacy of the existing transport service to and from Mākara Cemetery, awareness of the service, and options for an increased service if required.

Explanation

Feedback about Mākara Cemetery from the small community survey carried out for this plan was generally positive. Respondents consistently commented on the peaceful surroundings, its well organised layout and tidy condition, though there were also comments about it being a bit bare and windswept. Visitors generally found it easy to find plot locations and easy to drive around.

The main issues that came up in the survey were: difficulty in accessing some graves due to steep sloping ground, the need for more seats, wind-blown rubbish, the distance to get to the cemetery and difficulty in seeing the entrance on Makara Road when approaching from the city side. As discussed

¹² Page 3, Cemeteries Management Plan 2003

Absolutely Positively **Wellington** City Council

Me Heke Ki Pôneke

in section 3.4.2.2, there are constraints on improving access to individual graves but the cemetery staff will provide assistance on request, however, any feasible improvements and provision of more seating will be considered under section 4.3.2. action (a), as will the potential for more tree planting. Most of the rubbish comes from grave decorations that have come loose. For this reason, it is not an easy issue to manage as families can be upset when decorations disappear, but staff regularly gather up the windblown items to keep the cemetery tidy (see 3.2.2.3 for more about managing decorations). The Makara Road entrance is well sign-posted further up the road but it is still easily missed. Keeping the roadside vegetation cut back further on the cemetery side and installing a sign or landmark feature like a prominent marker post on the more visible opposite side of the road could be options.

Many visitors to Mākara Cemetery are the more recently bereaved, as this is where most interments take place. It is also used for recreation. People from the local community use it for walking, dog walking and for horse riding. The horse riding is permitted provided it is confined to the roadway and riders i[pick up all horse manure (see Part 5, Rules). Visitors appear to appreciate the horses and sight of other farm animals on adjacent land as part of the countryside atmosphere. People form further afield also visit the cemetery for recreational reasons, including people tracing family history and road cyclists on the popular Ohariu / Mākara round trip, who detour through the cemetery. There is the potential for less compatible uses, such as mountain bikers venturing off the roadways. See the Rules section for how this would be managed. The existing horse grazing leases are to continue in the meantime as a means of supporting horse riding as a recreational activity.

The possibility of developing an outdoor non-denominational area suitable for funeral has been suggested as there is no non-denominational chapel at Mākara Cemetery as there is at Karori Cemetery. This will be considered as part of the master planning of the new cemetery (see 3.1.2.3). There are also facilities close by in Mākara Village: St Matthias' (Anglican) Church, St Patrick's (non-denominational) Church and the Mākara Hall. The latter two are managed for hire by the Mākara Community Centre Association. The hall is suitable for people to gather after an interment or memorial unveiling for refreshments.

Mākara Cemetery's distance from the city is a barrier for those who do not have access to their own vehicle transport or are not confident to drive over Mākara Hill, as there is no public transport to the cemetery. Currently, the funeral homes collaborate to provide a monthly service but a review of the service and whether it is reaching all those who might need it is required to ensure that the cemetery is accessible for all.

The extra land not required for cemetery use (described in section 4.3.3) has strategic recreational value for the future in the Council's wider open space network – specifically to develop recreational routes that would link Mākara Village with the Outer Green Belt. The *Open Space Access Plan* identifies at a broad scale the opportunity to develop an East West connection from Mākara Peak (in the Outer green Belt) to the Mākara Coast via South Karori Stream and then back to Mākara Village. Links back from the village over the cemetery land could make the proposal into a complete loop route. There is potential to negotiate access over the private land between the cemetery and Mākara Peak Mountain Bike Park or to develop a route on the east side of Makara Road up the North Mākara Stream valley to the Skyline Track on the Outer Green Belt via the stream's esplanade strip. Both of these options are noted as longer-term opportunities for the future. In the shorter term, a shorter loop walk could be developed on the steep land immediately above the cemetery, utilising and extending an existing 4WD access track and potentially extending across to the area where the Council hopes to expand the cemetery.

4.3.6 Community and partnerships

- 1. Continue to work with iwi in the ongoing management of the Ngā Iwi o Te Motu Urupā.
- 2. Work with the Mākara Community Centre Association and the Anglican Diocese to ensure the availably of facilities that complement the Mākara Cemetery services are well known.
- 3. Encourage members of the Mākara community to become involved in volunteer activities at Mākara Cemetery.

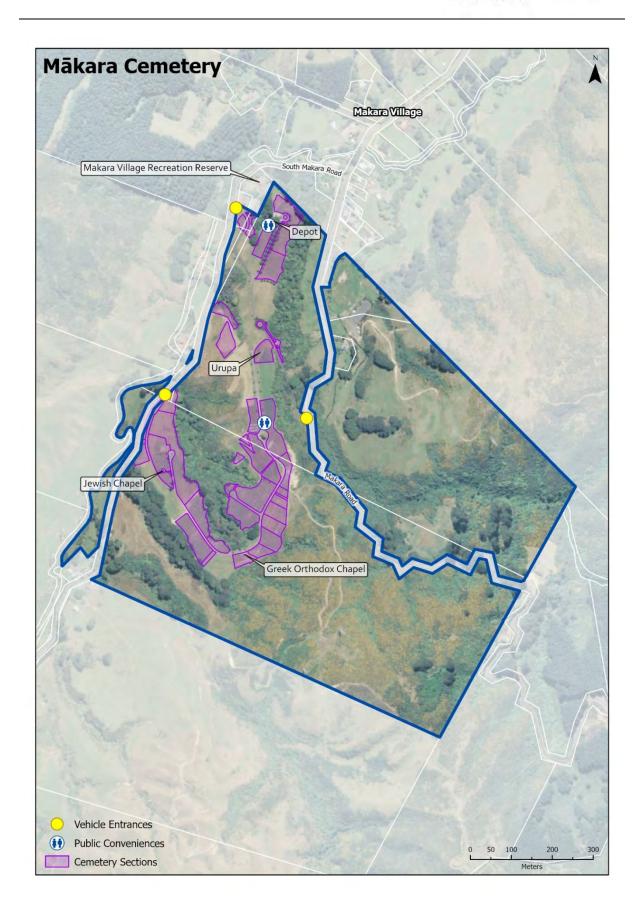
Absolutely Positively Wellington City Council
Me Heke Ki Pōneke

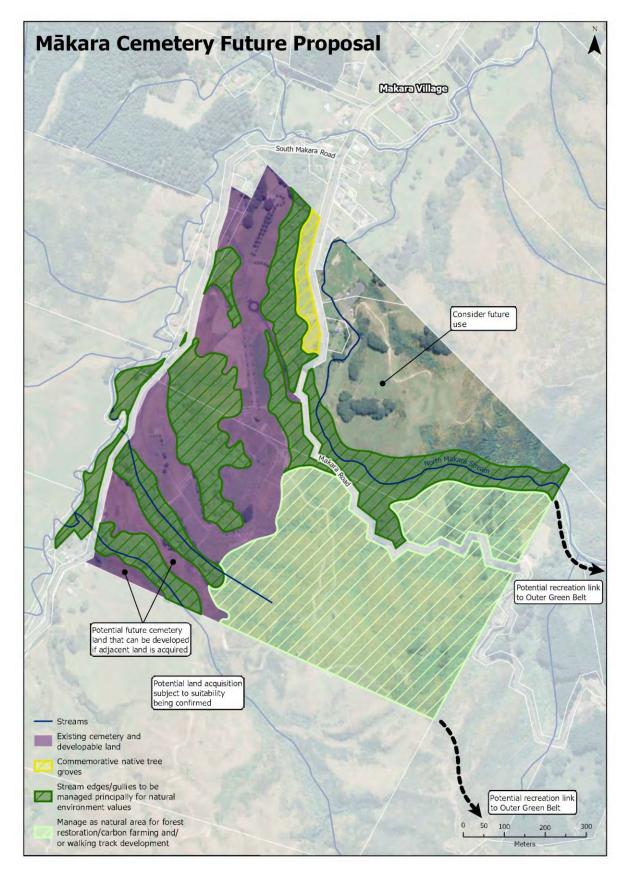
Action

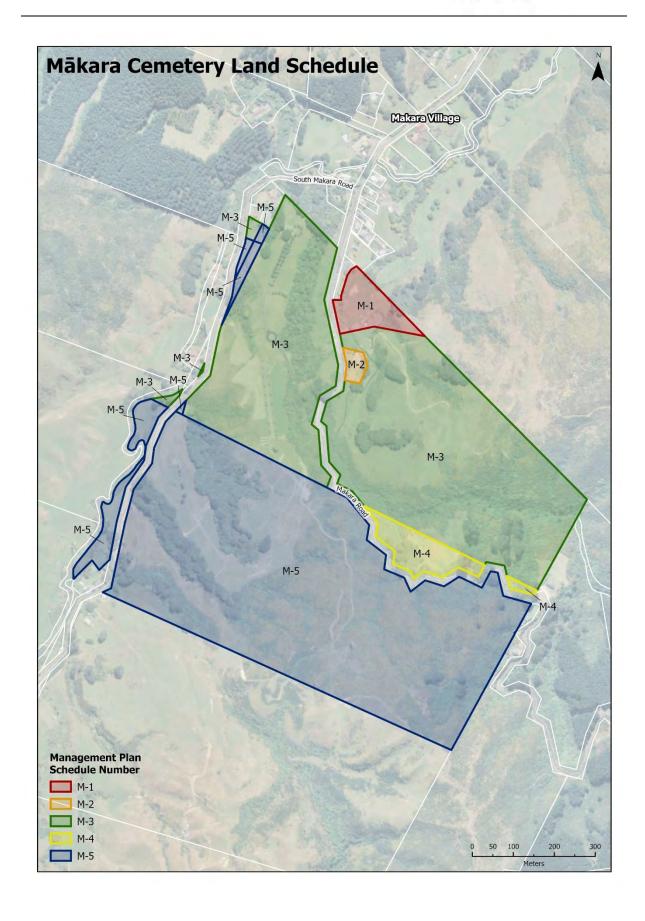
a) Consult mana whenua and the wider Māori community about holding an annual karakia event at the Ngā Iwi o Te Motu Urupā during Matariki.

Explanation

The Ngā Iwi o Te Motu Urupā was opened in 2011. It was developed in consultation with local iwi, mana whenua, kamātua and the Department of Corrections. The urupā was named by local iwi, Taranaki Whānui ki te Upoko o te Ika a Māui. The gateway carvings were designed by Taranaki carver Bryce Manu and carved by prisoners from the Māori Focus Unit at Rimutaka Prison. The concept of holding an annual karakia at the urupā was suggested during engagement for this plan and will be further investigated.







Absolutely Positively Wellington City Council
Me Heke Ki Pöneke

Mgmt Plan schedule number	WCC site number	Legal description	CT Ref.	Land area	Reserve description	Gazette Reference	District Plan zoning	Notes / Actions needed
M-1	0084	Pt Lot 1 DP 16265	776/40	1.7990 ha	Not a reserve		Open Space B	Held as Wellington City Council freehold land. The District Plan identifies a hazard (fault line) over this area of the cemetery. The Mākara Branch of the Wellington Pony Club leases this land. Pony Club to maintain all fences, posts, gates, ditches, drains and other structures, only allowed to keep horses, remove noxious weeds
M-2	0084	Lot 2 DP 16265	579/201	0.3957 ha	Not a reserve		Open Space B	Held as Council freehold land. Approx. 2,000m ² within this land parcel is leased for grazing, subject to two months' notice.
M-3	0084	Pt Sec 20, Mākara District	595/252	35.7050 ha	Not a reserve		Open Space B	Held as Wellington City Council freehold land. Parts of this site are leased to the Mākara Branch of the Wellington Pony Club.
M-4	0084	Pt Sec 18, Mākara District	341/261	2.1246 ha	Not a reserve		Open Space B	Held as Council Freehold land. Part of this site is leased to the Mākara Branch of the Wellington Pony Club.
M-5.	0084	Pt Sec 18 and 21, Mākara District and Lots 2 and 5 and Pt Lot 1 DP 267	50D/128	42.8883 ha	Not a reserve		Open Space B	Wellington City Council freehold, held for cemetery purposes. Taken under the Public Works Act 1928, NZ Gazette 1952/1517. A Transpower transmission line crosses this site, including two power pylons. A Meteorological Service of New Zealand weather station is also located near the southeast corner of this site. Part of this land parcel, in the southwest corner, is leased for grazing, subject to 2 month's notice.

Absolutely Positively Wellington City Council Me Heke Ki Poneke

5 Rules for public use

5.1 Rules overview

This part of the plan outlines rules applicable to public use activities within the cemeteries. Public use activities have been increasing with the growing popularity of the cemeteries for recreation and have the potential to impact other cemetery visitors and the environment. These activities are managed by identifying the types that are allowable and those that are prohibited. These rules should be read in conjunction with the Wellington Consolidated Bylaw 2008, particularly Section 15 'Conduct in Cemeteries'.

This section does not cover:

- Activities that relate to operating cemeteries for burial and cremation. Such activities are
 regulated under legislation, such as the Burial and Cremation Act and Health Act. The
 regulations are not repeated here but, for the sake of clarity, the types of customer services
 where a permit and/or booking is required to meet regulatory requirements and/or run the
 cemetery to high standards are listed.
- Activities that relate to land use (such as utilities) or use of the land for private benefit (other than purchase of plots for internments) including commercial gain. The Wellington City Council, as landowner, will make decisions on applications of this type with reference to the vision, key values and policies of this plan, including taking into account the cemetery operation and the community expectations of respect for these places, the Consolidated Bylaw and the Council's powers under the Local Government Act.

5.2 Objective

To manage public use activities of the cemeteries in a manner that recognises the cemeteries vision and protects the key values (see Part 2).

5.3 Policies

5.3.1 Cemetery customer services requiring permits or bookings

- The following activities require a permit or booking issued or confirmed by the Council. These
 include:
 - a) Cremations
 - b) Interments, including burials of human remains, and cremated ashes
 - c) Scattering ashes and burial of placenta
 - d) Disinterments
 - e) Installation and removal of memorial headstones and plaques
 - f) Conducting funerals, memorial services or suitable gatherings such as a wedding in the cemetery chapels
 - g) Commemorative planting and installation of commemorative seats
 - h) Cleaning, maintenance and repair of gravesite structures, including headstones and plaques
 - Other activities related to cemetery operations where permits or bookings may be required for good management. For example, bookings are required for unveiling of memorials, even

Absolutely Positively Wellington City Council
Me Heke Ki Pōneke

though cemetery staff are not usually involved, so that the unveilings do not clash with another service in the vicinity such as a burial.

Explanation

All the above customer services are managed through permits or bookings for the following reasons:

- to meet legislative requirements (e.g. to ensure that a death has been registered before a burial or cremation, and to keep records up to date)
- to ensure the smooth management of customer services (e.g. to ensure no double-ups of chapel use)
- to ensure proper management of the cemetery (e.g. to ensure memorials will be installed in the correct space).

Information about the requirements and application process is available in the cemeteries section of the Council's website or through the cemeteries office. In future, the online procedures will be streamlined when the new Cemeteries Management System is complete (see 3.2.2.5, Quality Systems)

5.3.2 Allowed Activities

- 1. The following activities by individuals or groups are generally permitted for non-commercial use in the cemeteries but may be subject to restrictions in order to provide for the health, safety and well-being of visitors and protect open space values.
 - Visiting burial and ash plots
 - · Placing temporary tributes and decorations on
 - the headstone and associated concrete beam of a gravesite in any lawn cemetery area (see Appendix I, Glossary)
 - non-lawn gravesites at Karori and Tawa cemeteries

provided they do not:

- o encroach on or obstruct access to any other plot or communal area;
- o electricity, whether from cemetery power supply system, battery or solar sources;
- disturb the tranquillity of the cemetery environs.
- Informal gatherings
- Quiet, sedentary, typically individual activities such as sitting, reading, meditation, painting or amateur (i.e. non-commercial) photography or filming¹³ that do not potentially offend or obstruct other cemetery users
- Walking
- · Historic and genealogical research
- Dog walking (on leash, refer also to the Council's Dog Policy)
- Running
- Mobility scooters

¹³ Non-commercial filming that is anything other than a home video-type activity is a managed activity. The need to obtain land owner (i.e. Council) approval for commercial photography and filming will be assessed on a case-by-case basis, primarily considering the impact of the activity.



- Motorised vehicle access on the formed roadways and car parks at a maximum speed of 10 km/h
- Cycling, e-biking and mountain biking at a maximum speed of 10 km/h on the formed roadways where motorised vehicle traffic is allowed
- Cycling and mountain biking on any tracks that are clearly signposted for cycling or mountain biking use
- Nature study and wildlife spotting (for recreation, education and research)
- Orienteering and geocaching on foot
- Picnicking, provided no cooking is involved and food is not consumed within denominational areas where signage prohibits food consumption.
- Horse riding on the formed roadway at Mākara Cemetery, provided horses are at a walking pace and riders remove all horse manure
- Volunteering, subject to prior approval (see below).

Explanation

Allowed activities are largely informal and unstructured. They include activities that are traditionally associated with visiting cemeteries for remembrance (but not formal gatherings such as funerals, which are managed activities) and with casual recreational use of parks and reserves that are considered compatible with the primary cemetery activities. The reasons for the limitations on placing tributes and decorations are explained under policy 3.2.2.3 Remembrance). Allowed activities generally have a low impact on cemetery values and other users, are compatible with the contemplative atmosphere of the cemeteries, and need few restrictions. The public do not need to book these activities or seek approval for them (if in doubt, contact the cemeteries office.)

Commercial (business¹⁴) activity is not an 'allowed' activity. Commercial use refers to use by an individual, group or organisation that is carried out for profit or as a means of livelihood or gain. This includes, but is not limited to, funeral, monument, recreation, tourism and filming businesses.

Under the *Open Space Access Plan 2016* (OSAP) tracks in the Council's open space network are shared use wherever appropriate and tracks are open for biking unless otherwise stated in the plan. The tracks in the cemeteries are not specifically mentioned. The cemeteries differ in their primary use from the rest of the open space network and shared biking/pedestrian use by default is not considered appropriate. Therefore, cycling, mountain biking and horse riding will only be allowed on routes or areas identified through this plan and these rules will take precedence over the OSAP. Cycling and mountain biking within gravesite and ash interment areas is considered disrespectful, with the potential for conflict with visitors on foot, especially on narrower paths, and for heritage features to be damaged. Horse riding has been traditionally allowed at Mākara Cemetery and feedback indicates that visitors appreciate it as a part of the countryside setting, provided the riders are respectful.

- ➤ The cemeteries are closed to cycling and mountain biking apart from:
 - The formed roadways and parking areas at Mākara and Karori Cemeteries
 - Potential shared-use tracks on the slopes above Mākara Cemetery (see section 4.3.1 and 4.3.5)
 - A potential shared use track from the end of Standen Street to the bottom of the shared connector track in the Outer Green Belt, known as Cemetery to Skyline.
- ➤ The cemeteries are closed to horse riding apart from the formed roadway at Mākara Cemetery.

¹⁴ "Business activity" means an undertaking carried on for pecuniary gain or reward.

Absolutely Positively Wellington City Council
Me Heke Ki Pöneke

Dog walking is also governed by a separate and specific Council policy (Bylaw and Dog Policy).

Note: Volunteering activities also need to be managed and approved but this is done through agreements between the Council and volunteer(s), often recorded in Memoranda of Understanding (see 3.5.2.3 Community Partnership).

Restrictions on allowed activities


- 1. In order to protect the cemeteries, the health, safety and wellbeing of other users and to facilitate management operations, restrictions may be placed on *allowed* activities. The following is a guide of potential issues that may result in restrictions:
 - a) Group size for informal activities
 - b) Compatibility with primary cemetery activities (funerals, interments, installation of memorials etc)
 - c) Time of the day and duration of activity (assessed on impact)
 - d) Location (ensuring there is no user conflict between cemetery users)
 - e) Day of the week or time of year (restriction in regard to activities during public holidays and considering weekday and weekend activity)
 - f) The weather (restriction of activities and use of certain areas or facilities)
 - g) Environmental conditions (any impact on the land and surrounding environment)
 - h) Compatibility with maintenance or management of the cemeteries at certain times.
- 2. Tributes and decorations that encroach on other interment plots or on communal space will be removed to maintain standards of mutual respect and tidiness in the cemetery environment (see Section 3.2.2.3 also).

The Council's cemeteries staff and rangers will manage these types of restrictions under the bylaws. These restrictions are usually temporary and in response to situations that are already happening.

5.3.3 Prohibited Activities

Activities that are specifically prohibited

- 1. Activities are prohibited that are not directly related to:
 - Cemetery, cremation and memorial activities
 - The protection, research and interpretation of the cemeteries' heritage and landscapes, or
 - · Public enjoyment of the cemeteries.
- 2. The following activities are specifically prohibited, unless carried out for the purposes of approved management activities or as otherwise noted below:
 - Scattering ashes or burying placenta (unless approved (see 5.3.1)
 - Open fires other than for cultural reasons and in accordance with the Wellington Consolidated Bylaw
 - Fireworks and/or amplified sound (not associated with an approved event)
 - · Off-road use of motorised vehicles, including trail bikes and scooters
 - Aircraft and helicopter landing except as required for emergency purposes
 - Drones other than with prior permission for an event or for data gathering/management purposes by Council staff



- Parachuting, parapenting, hang gliding, kite carts/boards, model airplanes, drone racing
- Using cycles, mountain bikes, scooters or skateboards on gravesites and other structures
- Construction of unauthorised tracks, including any related earthworks and/or clearance of vegetation
- Construction of private residential dwellings, structures or landscaping
- Private or community gardens or orchards
- Use of a chainsaw
- Firewood collection
- All mining activities
- Markets and fairs
- Camping
- Firearms and weapons use
- Hunting
- Golf
- Keeping of pets and livestock unless approved under a lease or license agreement
- Fishing or killing and/or removal of fresh water species except where Council has allowed it under written permit for scientific purposes.

These rules for use and development are not intended to preclude the Council's day-to-day management. For example, use of a chainsaw is prohibited but Council staff or their contractors will be permitted to use them as required for tree management.

Explanation

Prohibited activities are considered inappropriate because of the permanent adverse effects on the environment, incompatibility with the values, characteristics and/or management focus at the cemeteries or with other approved activities.

The Council will prohibit activities that would have a permanent adverse effect on cemeteries values or would significantly detract from the benefit and safety that other cemetery users derive from the cemeteries.

Prohibited activities include all those activities prohibited by Wellington City Council bylaws or prohibited by the Burial and Cremation Act or Reserves Act, if applicable 15. Enforcement of all activities will be through the Wellington City Council Consolidated Bylaw 2008 and the Burial and Cremation Act.

¹⁵ Some parts of Karori Cemetery are classified as local purpose reserve under the Reserves Act.

Item 3.2 Attachment 2

STRATEGY AND POLICY COMMITTEE 22 OCTOBER 2020

Absolutely Positively **Wellington** City Council Me Heke Ki Pöneke

1

Absolutely Positively Wellington City Council
Me Heke Ki Pöneke

6 Implementation

6.1 Funding and priorities

This section summarises the specific actions proposed in this plan. Some of these actions are already funded under existing budgets or may involve reprioritising existing budgets. Other proposed actions are new initiatives that are not funded. Decisions will be required on these new initiatives as to whether funding will be allocated and, if so, the amount and timing. The unfunded actions to be delivered in the short term will need to be considered through the 2021-2031 Long-Term Plan (LTP) process with review of funding requirements considered through future Long-term Plans.

It should be noted that the priority in implementing this plan is to acquire new land for cemetery purposes. Several assessment and planning projects will then be required before investing in work on the ground. Proper planning at the outset will mean that development and maintenance work will be based on well-thought-out priorities and in a logical sequence of work to maximise outcomes associated with any money spent and ensure delivery of appropriately serviced space as it is required.

The proposed timing of the actions is aligned with the Long-Term Plan three-year review schedule and is noted as follows:

E = Existing funding

N = New initiative

6.1.1 General Policy Actions

Section	Action	LTP 2021-24	LTP 2025-27	LTP 2028-31	New Costs
3.1 Land administration an	d provision				
3.1.2.2 Cemetery capacity and planning	a) Investigate cemetery expansion options and acquire land suitable for cemetery use, to ensure adequate future capacity in Wellington city, invoking the Public Works Act for compulsory acquisition if necessary.	N			Subject to valuation & negotiation (capex growth)
	b) Provide for ongoing investment in developing land held for cemetery purposes through the Council's	-	N	N	unknown – will know for

Absolutely Positively Wellington City Council Me Heke Ki Põneke

	Long-Term Plan				25-27 LTP
					(capex growth)
3.1.2.3 New cemetery master planning and landscape development	Produce a master plan to guide the development of newly acquired cemetery land and integration with existing land and development at Mākara.	N			Included in 3.1.2.2 (a) (capex growth)
3.2 Customer service					
3.2.2.2 Burial and cremation rights and options	 a) Offer, as a trial over the next ten years, the option of buying non-perpetual rights of interment to burial and ash plots, subject to investigating and developing the terms and conditions 	E	E	E	-
3.2.2.5 Quality records management and	a) Complete the current Cemetery Management System (CMS) replacement project.	E			-
information systems	b) Develop a new user-friendly cemeteries website, integrated with the CMS project and compliant with the New Zealand Accessibility Charter.	E			-
	c) Continue to add photographs of all plots to the online cemetery records.	E	E	E	-
	d) Develop a 'virtual tour' of each cemetery.			N	unknown (opex - level of service)
3.3 Heritage					
3.3.2.2 Natural environment	Investigate the potential for annual commemorative tree planting into new native tree groves or into existing areas of regenerating native vegetation in the cemeteries to enhance the biodiversity with long-lived 'heritage' species.		E		-

Absolutely Positively Wellington City Council

Me Heke Ki Põneke

3.3.2.3 Heritage recognition and protection	 Research with mana whenua the pre-colonial history and any cultural values associated with land held for cemetery purposes and recognise according to mana whenua wishes. 	Е			-
3.3.2.4 Graves and monuments	Develop new maintenance and repair guidelines for graves and monuments to be used in heritage management and conservation work in all the Council's cemeteries.	Е			-
	b) Publish simple 'how-to' guidance in online and pamphlet formats to inform family members and volunteers about how to do simple, non-invasive cleaning and maintenance of graves, noting that permits are required.	Е			-
	 Approach the Ministry for Culture and Heritage to investigate the potential for a partnership approach in managing the memorials of prominent people in the cemeteries. 	E	E	E	-
3.4 Visitor experience					
3.4.2.3 Wayfinding, signage and interpretation	Develop a high-level visitor experience plan for all the Council's cemeteries, with guiding principles for developing individual cemetery interpretation plans		N	N	Unknown costs to implement plan
	Note. Landscape masterplan work will inform the scope and cost of this work and implementation timing and costs.				(opex – level of service)
3.5 Community and partners	hip				
3.5.2.1 Partnership with	a) Develop a partnership that will enable both Taranaki Whānui and the Council to fulfil their mutual				Unknown costs to

Absolutely Positively Wellington City Council
Me Heke Ki Pöneke

mana whenua	undertakings in the Memorandum of Understanding, including for Taranaki Whānui to realise their plans for the Opau Urupā.	. E	N	N	deliver on partnership agreement
3.6 Resilience					
3.6.2.4 Sustainability and ecosystem services	a) Undertake a sustainability audit of the cemetery operations to inform future management.	E	E/N	E/N	Unknown costs to implement changes to achieve goals (opex/capex
	b) Investigate the potential for carbon zero cemetery operations	N	E/N	E/N	Potential fo costs to implement changes to achieve goals (opex/cape: – level of service)

6.1.2 Tawa Cemetery Actions

Section	Action	LTP 2021-2024	LTP 2025-2027	LTP 2028-2031	New Cost
4.1.1 Landscape character and amenity planting	a) Investigate the stability of the back (western) boundary bank and undertake remedial action if necessary.		E		-

Absolutely Positively Wellington City Council

Me Heke Ki Pōneke

4.1.2 Heritage recognition and protection	a)	Propose the Tawa Cemetery for scheduling as a heritage item in the District Plan.	E			-
	b)	Prepare a Tawa Cemetery heritage conservation plan, including an archaeological assessment and management plan and a long-term maintenance plan with associated guidance on best practice maintenance, of the graves and the vegetation.		N		Unknown (opex – level of service)
4.1.3 Graves and monuments	a)	In consultation with the Tawa Historical Society, prepare a prioritised list of graves needing maintenance and repair, using the assessment approach outlined.		Е		-
	b)	Seek funding to enable gravesite restoration work to be progressively carried out over a number of years.			N	Unknown (opex – level of service)
	c)	Carry out the prioritised maintenance and repairs as resources permit, including using volunteer help when available for suitable tasks.			N	Unknown (opex – level of service)
4.1.4 Visitor experience	a)	Promote the cemetery as a destination of interest by incorporating it into information about local walking opportunities and through the proposed new Council cemeteries website.	E			-

6.1.3 Karori Cemetery Actions

Section	Action	LTP 2021-2024	LTP 2025-2027	LTP 2028-2031	New Costs
4.2.1 Land	a) Rationalise the land held for Karori Cemetery by:	Е			-

Absolutely Positively **Wellington** City Council

Ме Не	ke Ki	Pone	ke
-------	-------	------	----

administration	 i. Classifying as scenic reserve the area at the north end that is managed as Outer Green Belt, subdividing the land parcel(s) as necessary ii. Stopping the road where graves are located on Rosehaugh Avenue road reserve and vesting it in the Council for cemetery purposes. iii. Disposing of surplus land in the vicinity of Rosehaugh Avenue and Seaforth Terrace. 				
	b) Investigate potential uses of the vacant land adjacent to the Standen Street entrance.	E			-
	c) When all remaining ash plots have been purchased, close Karori Cemetery under the Burial and Cremation Act.			Е	-
4.2.2 Landscape character and amenity planting	Assess the impact that trees are having on the heritage in Karori Cemetery and identify the areas where tree work is required to reduce the risk of tree damage to graves, structures and infrastructure (such as retaining walls).	E			-
	b) Prepare a landscape management master plan of Karori Cemetery to integrate the long-term management and maintenance of the land, vegetation and built features, including heritage conservation work, clearly identifying areas of unique character and whatever long-term management is required to protect the character and/or manage change over time.	E			-
	c) Prioritise funding for an ongoing programme of proactive tree management at Karori Cemetery.	N (yr 23/24 only)	N	N	\$240,000 (opex – 80k/3yr period)
	d) Develop a list of plant species that will be appropriate to the landscape character of the different areas and site conditions	E			-

Absolutely Positively **Wellington** City Council

Me Heke Ki Põneke

	in the cemetery to guide future planting as part of the overall landscape master plan.				
4.2.3 Natural environment	Work with the community and experts to investigate how to manage the riparian bank above the Kaiwharawhara Stream for stream health without damaging the graves on the lower slope.		E		-
	b) Consider the potential ecological impacts of some heritage plant species and how to manage those impacts when developing the amenity planting list.	E			-
4.2.4 Heritage recognition and protection	Seek to have the heritage at Karori Cemetery recognised and protected in the following ways: Prepage listing the compton as a Catagon I Historia				
	i. Propose listing the cemetery as a Category I Historic Place in the Heritage New Zealand / Rārangi Kōrero List				
	 ii. Propose scheduling the Main Chapel, Servicemen's Arch and two columbaria as heritage items in the Wellington City Council District Plan 	E	Е		-
	iii. Propose scheduling the cemetery as a heritage area in the Wellington City District Plan	E			
	 iv. Classify as an historic reserve under the Reserves Act, after the cemetery is closed. 			E	
	b) Consult mana whenua and the community about renaming Karori Cemetery to reflect the original Māori name for the area.		E		-
	c) Carry out an archaeological assessment and prepare an archaeological management plan of Karori Cemetery to identify the areas (including graves) where an archaeological authority from Heritage New Zealand Pouhere Taonga would be required before work could be completed.	E			-

Absolutely Positively Wellington City Council Me Heke Ki Põneke

	d) Review the Karori Cemetery Conservation Plan 2003, update as necessary, including consideration of tree management as part of the cemetery's heritage landscape. Include a long-term maintenance plan with guidance on best practice maintenance, integrated with the proposed landscape management master plan for the cemetery.	E			Included in 4.2.2(b) above
4.2.5 Graves and monuments	a) In consultation with the Friends of Karori Cemetery, prepare and maintain a prioritised list of graves needing maintenance and repair, using the assessment approach outlined.	E			-
	b) Seek increased annual funding to enable enough gravesite restoration work to be carried out to see a substantial improvement in the general condition of the graves at Karori Cemetery over the next ten years.		N	N	TBC in response to landscape masterplan (opex - estimate \$40,000 pa)
4.2.6 Buildings, infrastructure and facilities	 a) Seek the renaming of the Mortuary Chapel in the Heritage New Zealand / Rārangi Kōrero List and the district plan as 'The Shelter' to better reflect its original purpose. 	E			
	b) Carry out required maintenance and proposed restoration of the Mortuary Chapel (Shelter), subject to preparing a conservation plan to guide the work and obtaining an archaeological authority.		E		
	c) Investigate the feasibility of providing an additional public toilet accessible from the Small Chapel, subject to heritage assessment to ensure heritage values will be protected.		N		TBC informed by masterplan (capex)
	d) Continue to refurbish the Main Chapel to improve its appeal, accessibility and range of facilities for funeral and other			Е	

Absolutely Positively **Wellington** City Council

Me Heke Ki Põneke

	appropriate uses, including increased capacity if feasible.				
4.2.7 Visitor experience	a) Research the historical naming of roadways, paths, areas and sites within the cemetery to inform the development of a way-finding plan.	E			
	b) With reference to the proposed Cemeteries Visitor Experience plan develop:				
	i. As the first priority, a Karori Cemetery Way-Finding Signage Plan that:				
	 reflects an assessment of circulation patterns, common destinations and loop routes 				
	an audit of existing signage		E		
	reflects naming used historically at the cemetery				
	 includes sign design specifications for functionality and appropriate heritage style. 				
	ii. As the second priority, a Karori Cemetery Interpretation Plan.				
	c) Gradually implement the wayfinding and interpretation strategies, as resources permit		E	ongoing	TBC (capex)
	d) Develop a new track between the cemetery and lan Galloway Park.			Е	
	e) Develop an entrance to the Outer Green Belt at the end of Standen Street with a map board to direct Outer Green Belt users.		E		
	f) Develop a new shared track from the Standen Street entrance to the shared Cemetery to Skyline Track, to divert bike riders away from the cemetery.		E		

Absolutely Positively Wellington City Council
Me Heke Ki Pöneke

6.1.4 Mākara Cemetery Actions

Section	Action	LTP 2021-2024	LTP 2025-2027	LTP 2028-2031	New Costs
4.3.2 Landscape character and amenity planting	 a) Assess the need for potential improvements by reviewing the functionality, visitor amenity and maintenance regime of the existing cemetery area, including: i. Adequacy of the tree framework and suitability of species ii. Maintenance issues iii. Accessibility, including provision of seating and footpaths iv. Potential to enhance the children's section v. Potential to provide more ash circles / ash walls vi. Adequacy of facilities such as water taps and bins vii. Adequacy of way-finding signage, including roadside entrance signs viii. Potential to develop wildflowers as a feature. If the adjacent land is acquired carry out the review as part of 	N			Part of new land acquisition planning (opex – level of service)
	master planning the cemetery extension				
	b) Plan a landscape management work plan, based on the results of the review, for gradual implementation.	E	Ongoing	Ongoing	
	c) Develop a list of plant species to guide future planting of the tree framework, amenity specimen trees, shrub and herbaceous borders, that will be appropriate to the	E			

Absolutely Positively **Wellington** City Council

Me Heke Ki Poneke

	landscape character and suited to the site conditions.		
	d) Offer commemorative planting in groves along the Makara Road edge, based on a landscape plan.	E	
4.3.4 Heritage recognition and protection	a) Research the history of Mākara Cemetery to help identify its heritage values and clarify the terms of historic plot purchases.	Е	
	b) Prepare a Mākara Cemetery heritage conservation plan to protect the identified heritage values, including a long-term maintenance plan linked to the landscape management plan, with guidance as appropriate.	N	Part of new land acquisition planning (opex – level of service)
4.3.5 Visitor experience	Investigate, in consultation with the funeral sector, the adequacy of the existing transport service to and from Mākara Cemetery, awareness of the service, and options for an increased service if required.	Е	
4.3.6 Community and partnerships	Consult mana whenua and the wider Māori community about holding an annual karakia event at the Ngā Iwi o Te Motu Urupā to celebrate Matariki	Е	

Absolutely Positively Wellington City Council
Me Heke Ki Poneke

6.1.5 Summary of New Initiatives

LTP 2021-2024

- New cemetery land acquisition at Mākara and master planning / consenting
- High level visitor experience plan for all three cemeteries
- Tawa Cemetery: heritage conservation / archaeological assessments/plans
- Karori Cemetery: heritage conservation /archaeological assessments and plans; wayfinding plan, interpretation plan, landscape management master plan
- Mākara Cemetery: Landscape management master plan, heritage conservation plan

LTP 2025-2027

- New cemetery development at Mākara
- Implementation of any new management and/or levels of services at Karori
- Karori: gravesite repairs, new toilet if feasible, ongoing tree work.

LTP 2028-2031

- Virtual tour of the three cemeteries
- Tawa Cemetery: gravesite repairs
- Karori Cemetery: gravesite repairs
- Mākara Cemetery: implementing landscape development plan

Absolutely Positively Wellington City Council

Me Heke Ki Pôneke

7 Appendices

Appendix I. Glossary

Ash berm A strip along the edge of a cemetery driveway or footpath where

ashes are interred and marked with a flat plaque.

Ash circle An area where ash interment plots are laid out in a circular formation

with plaques marking each interment.

Beam cemetery Where the burial sites are marked with headstones placed on long

concrete beams. The space between the beams, where the graves

lie, is maintained in mown lawn.

Columbarium A structure with niches in the walls to hold urns of cremated ashes.

Interment Burial of human remains, including cremated ashes, in a grave or

specially designed structure such as a tomb or columbarium

Lawn cemetery: A burial area maintained in lawn where each burial site is marked by

a memorial plaque or tablet laid flat and slightly below the turf to

allow unobstructed mowing.

Memorial Something to preserve of recognise the memory of a person or an

event. Examples include headstones, plaques, monuments,

commemorative seats or trees.

Monument A structure created to commemorate a person or group of persons

or an important event.

Natural burial (at Mākara

Cemetery)

A type of burial intended to have a low environmental impact. The body is not embalmed, is placed in an approved natural casket or shroud and buried one metre deep beneath a compost soil mix so that decomposition happens more quickly. Non-biodegradable accessories are not allowed. An eco-sourced native tree is planted on the grave, which is marked with a non-treated wooden marker that will eventually rot down. Body nutrients are recycled and the tree planted becomes part of native bush restored on the site The

location is recorded by map and GPS co-ordinates..

Niche wall A wall containing niches to hold urns of cremated ashes (see

columbarium above).

Ossuary A place where the bones of the dead are placed.

Plague lawn An area in a cemetery where interment plots are maintained in lawn

with commemorative plaques placed flat on the plots so that mowing

is unimpeded.

Absolutely Positively Wellington City Council
Me Heke Ki Pöneke

Appendix II. Strategic and Statutory Context

KEY GUIDING COUNCIL POLICIES AND STRATEGIES

Wellington Towards 2040: Smart Capital

The Council's vision for Wellington focusses on the city's future development over the next 20 years, building on Wellington's current strengths while acknowledging the challenges the city faces now and over the medium to long-term and the changing role of cities. The vision is supported by four community outcomes based on the city's competitive advantage. These are eco-city, connected city, people-centred city and dynamic central city. The cemeteries help realise the vision providing essential services and infrastructure that will be needed as the city grows, and providing places with heritage that strengthens the sense of place in Wellington and brings people in the community together.

Long-term Plan 2018-2028

The Long-Term Plan (LTP) sets out the projects and initiatives that the Council intends to invest in over the ten-year period. The LTP is reviewed is reviewed every three years. The cemeteries are relevant most particularly to three of the five priority areas in the plan:

- Resilience and the environment: by providing essential infrastructure and services, including during emergencies and disasters
- Sustainable growth: by planning ahead to ensure adequate cemetery capacity for the growing population
- Arts and culture: by maintaining important city heritage.

Wellington Urban Growth Plan – urban development and transport strategy: 2014-2043

This strategy is used to plan for expected growth in Wellington's population to around 250,000 by 2043. Its purpose is to guide Council's decisions relating to urban growth planning, transport, land use, housing and infrastructure. Key outcomes are to achieve a compact, liveable and resilient city set in nature. Key objectives relevant to the cemeteries include planning for population growth that will mean a growing demand for cemetery services and the need to provide adequate land for cemeteries, and the need for leadership in planning and preparedness to deal with emergencies.

Planning for Growth.

Planning for growth is a spatial plan that is essentially a 'blueprint' for how the city should grow and develop over the next 30 years. It covers a range of topics relating to the city's growth including land use, transport, three waters infrastructure, natural hazards, heritage, and natural environment values. It will influence the current review of the district plan and decisions about investment in things like infrastructure. Within that context, cemetery services are relevant in that provision must be adequate to meet the needs of a growing population and planned to be as sustainable as possible in terms of land use and environmental impact. Cemetery management is also relevant to other aspirations considered in the spatial plan for the city to be resilient and to have accessible public spaces that support diverse community and cultural values.

Te Atakura First to Zero, Wellington's Blueprint for a Zero Carbon Capital, 2019

The blueprint confirms the Council's commitment to achieve net zero greenhouse gas emissions in Wellington by 2050, with significant reduction by 2030. It outlines seven 'big moves', or action areas, for a zero carbon capital and includes the Council's own operations in proposed initiatives to achieve zero carbon. Two of these moves are of particular relevance to the cemeteries.

 Becoming a leader in high performing buildings. With benefits of lower infrastructure costs, cheaper operating costs, healthier environments and lower carbon impacts. There are a number of buildings in the cemeteries, notably the crematorium in terms of energy consumption and emissions, and further buildings will be planned as part of future cemetery expansion.

Absolutely Positively **Wellington** City Council

Me Heke Ki Pōneke

• The need to protect and enhance the domain of Tāne (the forests) that support recreational activity and biodiversity and provide ecosystem services. The cemeteries include streams and areas of regenerating or potential native forest including carbon storage forest areas.

Wellington Heritage Strategy 2010

- The strategy is based upon ideas that Wellington's historic features, sites and places are a
 finite resource and are important in shaping what makes Wellington unique. It outlines
 objectives and actions based on the following goals:
- Recognition Wellington's heritage is recognised as contributing to our understanding of our cultural diversity and awareness of sense of place
- Protection, conservation and use Wellington's unique character is enhanced by the protection, conservation and use of its heritage
- Sustainable economic use Wellington's heritage is acknowledged as contributing to a vibrant economy.

Wellington Resilience Strategy 2017

- The strategy is a blueprint to help Wellingtonians to prepare for, respond to and recover from major disruptions such as earthquakes and the effects of climate change. The stated vision is 'As Wellington moves and changes, everyone here will survive and thrive'. Three goals support this vision that people are connected, empowered and feel part of a community, that decision-making is integrated and well informed and that homes, the natural and the built environment are healthy and robust.
- The cemeteries have a role to play in being well prepared for burying the dead during disasters and emergencies and maintaining places where people feel connected with their history, nature and community.

Our Capital Spaces - an open space and recreation framework for Wellington: 2013-2023

Part of the Our Living City programme, initiatives come under four outcomes - (i) getting everyone active and healthy; (ii) protecting our birds, nature, streams and landscapes; (iii) contributing to Wellington's outstanding quality of life; and (iv) doing it together. The cemeteries contribute to all these four initiatives by providing places where people like to exercise, where nature is present, where important heritage is a visitor attraction and where community partnership is developing in caring for that heritage.

Our Natural Capital - Wellington's indigenous biodiversity strategy and action plan 2015

This plan is about Wellington's indigenous biodiversity – the species that occur or occurred naturally in Wellington. The main aim is to protect and restore indigenous biodiversity so it is thriving once more. Additional outcomes focus on connecting people to nature and fostering their sense of kaitiakitanga and enthusiasm for nature. Our Natural Capital is very much about urban ecology – how to weave nature through the city environment. The cemeteries are a good example of this context, where there is a close relationship between the built / developed areas and the areas managed as natural environments.

Commemorative Policy 2006

The Commemorative Policy provides the Council with a framework to guide the location and management of commemorative memorials, such as trees and site furniture in parks and reserves. It also includes a framework for dealing with requests by the public for scattering and interring ashes and other human remains on public land in a culturally sensitive manner. While the policy is mainly focused on the Council's parks and reserves, it refers to tree planting options and commemorative seat designs at Karori and Mākara cemeteries.

Open Space Access Plan 2016

The Council's strategic vision to strengthen and improve the access network in Wellington's open spaces is by providing opportunities for recreation and tourism, ensuring tracks provide for a range of

Absolutely Positively **Wellington** City Council

Me Heke Ki Pōneke

user interests, skills, abilities and fitness levels within each geographic area of the city, achieving a primary network between major destination points in Wellington and adjoining districts, linked with an equitable distribution of secondary and local track networks and recreational facilities, and providing a network that enables more residents to safely enjoy the open spaces while enhancing the natural environment. Within this context, Karori and Mākara cemeteries are increasingly popular for walking, with either well developed or potential connections with the wider track network.

Absolutely Positively Wellington City Council Me Heke Ki Pôneke

REGULATORY AND GOVERNANCE FRAMEWORK

Burials and Cremations Act (1964)

The Burial and Cremation Act (1964) Section 4(1) states:

"It shall be the duty of every local authority, where sufficient provision is not otherwise made for the burial of the bodies of persons dying while within its district, to establish and maintain a suitable cemetery."

The Act applies to both public cemeteries and private burial grounds but not to Māori burial grounds. It covers the establishment, maintenance and regulation of cemeteries, financial functions, cremation, cemetery closure, offences and general provisions.

In 2015 the Law Commission released a report, Death, burial and cremation – a new law for contemporary New Zealand (Report 135), which recommended replacing the Act with a new statute to modernise the law around death, burials and cremations. Consultation on modernising the legislation is currently underway with submissions due to close in October 2020. The timing of the new legislation is as yet unknown.

Local Government Act 2002

Under the Local Government Act, territorial authorities are required, from time to time, to assess the provision of sanitary services, including cemeteries and crematoria. The purpose is to assess the services from a public health perspective including the health risks to communities resulting from an absence or deficiency in the services, the quality of the services currently available and the current and estimated demands for the services.

Wellington Consolidated Bylaw 2008

The bylaw seeks to protect the public from nuisance, minimise the potential for offensive behaviour, maintain public health and safety and manage land under the control of the Council to enhance the public's well-being and enjoyment of public places. Part 5: Public Spaces contains rules about responsibilities for items and structures on cemetery plots and permissions required to do work in a cemetery.

Wellington City District Plan

The district plan is the Council's principal regulatory document setting out objectives and policies, methods and rules for managing the city environment, land uses and associated activities. The Wellington City District Plan is prepared in accordance with the Resource Management Act 1991. The rules allow the Council to exercise control over the type of building and activity that occurs, and this control is exercised by way of the resource consent process. Cemetery activities require resource consent for minor earthworks associated with the storage and disposal of soil from burial plots.

Tawa, Karori and Mākara cemeteries are zoned Open Space B. There are no designations in place for cemetery land use. The Chapel, Mortuary Chapel and Lychgate, (all located at Karori Cemetery) are listed as heritage buildings in the District Plan.

Heritage New Zealand Pouhere Taonga Act 2014

As the Karori and Mākara cemeteries contain burials that predate 1900 they are archaeological sites as defined by the Pouhere Taonga Act and are therefore subject to the provisions of that Act. The Act defines an archaeological site as:

Any place in New Zealand that -

- a. was associated with human activity in or after 1900 or is the site of the wreck of any vessel where that wreck occurred in or after 1900; and
- provides, or may be able to provide, through investigation by archaeological methods, significant evidence relating to the historical and cultural heritage of New Zealand.

Absolutely Positively **Wellington** City Council

Me Heke Ki Pōneke

The Pouhere Taonga Act also contains a consent process for any person wishing to do work that may affect an archaeological site. Advice should be sought from Heritage New Zealand Pouhere Taonga about the legal requirements for any work that involves ground disturbance (except that associated with the normal use of the cemetery and regular maintenance).

The Karori Crematorium and Chapel are registered on the Heritage New Zealand / Rārangi Kōrero List. Being on the list doesn't enact any specific powers of protection but is an important means of identifying significant heritage places and recording information about them.

Reserves Act 1977

As explained earlier (see 1.2.1) this management plan is not prepared under the Reserves Act. However, Tawa Cemetery is a historic reserve and it is proposed that Karori Cemetery will be classified as a historic reserve once it is closed. Other areas of cemetery land that are not required for cemetery use but are to be managed for open space values may also be classified as reserve in the future. The Reserves Act requires that a management plan be prepared under the Act for reserves (other than local purpose reserves) within five years of classification. It is likely that the timing will coincide with the next review of this management plan and the appropriate statutory basis for cemetery future management plans adjusted as required at that time.

OTHER PLANS AND PROGRAMMES

Our Living City, 2013

A project designed to improve Wellington's quality of life by strengthening urban-nature connections and building economic opportunities from a healthy environment. The programme's three goals are aimed at ensuring Wellington's 'natural capital' is protected and enjoyed in the ways that land is used, managed and developed, transforming towards a green economy, thereby reducing environmental impacts and opening up new opportunities and leading communities and partners to participate in the green economy. Cemeteries management can contribute to these goals through carbon storage and integrating the natural environment with the developed cemetery areas.

Dog Policy (2016)

The Dog Control Act 1996 requires the Council to develop a policy on dog control. The Council's Dog Policy is to make sure dog owners meet their obligations under the Act, make sure dogs are well cared for and Wellingtonians are able to enjoy owning dogs, prevent dogs causing any danger to the public, wildlife and natural habitats, actively promote responsible dog ownership and provide for the reasonable exercise and recreational needs of dogs and their owners. The Dog Policy is relevant as the cemeteries are popular for dog walking. Requirements for keeping dogs under control are particularly relevant, given the need for a respectful atmosphere when funerals and burials are taking place.

Absolutely Positively Wellington City Council

Me Heke Ki Pôneke

Appendix III. **Historical context**

The first burial sites in the Wellington City Council area would have been Māori urupā, associated with pā, kainga and possibly battle sites. Some are listed as significant sites to Māori. Some former urupā, such as that associated with Kumutoto Pā were destroyed when the land was developed for Pakeha settlement. Such losses are deeply felt by mana whenua. There are likely to be other urupa or individual Māori burial sites within the Wellington City boundaries but these are outside the scope of this plan. The Opau Urupā, towards the coast on Makara Road, was opened in 2017 as part of The Treaty Settlement with Taranaki Whānui ki Te Upoko o Te Ika. The urupā is vested in the Trustees of Port Nicholson Block Settlement Trust (PNBST) as a Māori Reservation.

A number of cemeteries were established after the arrival of European settlers and there may also be isolated burials dating from the early days of colonial settlement. As well as the Council's cemeteries there are others in the city area owned and managed by churches e.g. the historic Mount Street Cemetery managed by the Roman Catholic Diocese of Wellington.

Chronology of Tawa, Karori and Mākara Cemeteries

The following chronology sets out the main events in the history of the three cemeteries. More detailed information is available in:

Murray, B. and Herbert, R. (2009). The Tawa Flat Cemetery 1861-1978. Tawa Historical Series No 2, Tawa Historical Society Wellington.

Greig, K, Kelly, M, Cochran, C, and Aitken, A (2003). Karori Conservation Plan, Four Decades of Conservation, prepared for the Wellington City Council.

Code: T – Tawa Cemetery, K – Karori Cemetery, M – Mākara Cemetery

Date	Event	Code
1842	Bolton Street and Mount Street Cemeteries established.	
1861	Edward Gibbon Wakefield gifts a quarter acre of his land at Tawa Flat to the Church of England.	Т
1866	The small wooden church of St Peter's is built at Tawa Cemetery	Т
1867	Eunice Fitzherbert, an infant, is the first burial at Tawa Cemetery.	Т
1882	Cemeteries Act passed.	
1890	Karori wins a ballot for the site of a much-needed new cemetery for Wellington. McKenzie brothers agree in principle to accept the Council's offer for their land. The Council raises loan of £7500 for new cemetery.	K
1891	McKenzie brothers and council sign sale agreement. Work completed on new road from Polhill Gully to Karori. An elegant sexton's cottage, with unusual, pointed arch windows, is built. A public shelter is built, later named Mortuary Chapel	К
August 1891	Frederick William Fish, an infant, is first burial at Karori Cemetery.	K
February 1892	First regular burials at Karori. Church burials consecrated. Sexton E.A. Nash appointed.	K
1892	Shelter converted into chapel.	K
1902	St Peter's church building is moved to a site in Porirua and renamed St Anne's	Т
1903	Second public burial section opened. The first significant structure built at the cemetery was the sexton's cottage, an elegant villa with unusual, pointed arch windows, built in 1891.	К

Absolutely Positively **Wellington** City Council
Me Heke Ki Pöneke

	It was replaced by the present cemetery office in the 1950s.	
1909	Crematorium built to a design by John Sydney Swan. The cremator was coke-fired.	K
1913	Second Church of England (Anglican) burial section opened.	K
1918	World War I ends. First organised burials of soldiers in cemetery. Influenza epidemic claims hundreds of Wellingtonians and cemetery has busiest period of its history, with 63 people buried on one day in November alone.	
1921	Lychgate built in Services Cemetery.	K
1931	Memorial Arch built in Services Cemetery.	K
1932	Sealing of main road begins. Other roads and paths progressively sealed over following decades.	K
1934	A large group of unemployed workers is put to work in the cemetery. Walking track from Wilton to Karori built through cemetery land. Third public burial section opened.	
1937	Council land near the Standen Street gates set aside for cemetery purposes. Later used for Wellington's first lawn cemetery. First columbarium constructed behind crematorium. Construction of new crematorium mooted. First Greek Orthodox burial section opened.	K
1944	Mayor of Wellington, Will Appleton, announces the establishment of a lawn cemetery.	K
1945	Second Catholic burial section opened.	K
1947	Gray Young, Morton and Young draw up plans for new crematorium chapel, to be built above Services Cemetery.	K
1948-49	Second columbarium constructed alongside old crematorium chapel.	K
1950s	The present cemetery office replaces the 1891 sexton's cottage.	
1951	Lawn cemetery at Standen Street opened.	K
1953	76 of the victims of the Tangiwai Disaster are buried in cemetery.	K
1955	Third columbarium built between road and Services Cemetery. Second Greek Orthodox burial section opened.	K
1957	Tangiwai Memorial opened in cemetery.	K
1959	New chapel finished but not opened until 1960.	K
1960	Rose garden established near main entrance.	K
1962	Fourth columbarium built alongside main drive near Mortuary Chapel.	K
March 1965	Mākara Cemetery opens for burials.	М
1965	Crematorium cremators upgraded to gas-fired (and also I 1971.	K
1966	Garden of Remembrance opened alongside new crematorium.	K
1972	Decision made to plant trees on cemetery slopes facing Wilton and Northland, after complaints from local residents' association.	K
1973	A peak of crematorium use is reached, with up to 14 disposals a day.	K
1974	Main denominational and Roman Catholic areas closed to new plot purchasers.	K
1977	Tawa Cemetery is vested in the Tawa Borough Council.	Т

Absolutely Positively **Wellington** City Council

Me Heke Ki Pôneke

1978	Tawa Flat Cemetery is formally closed. No further burials.	T.
1984	Internationally significant stained glass windows in old crematorium chapel restored.	K
1991	Cemetery centenary. Rose Garden redesigned and rebuilt. New gates installed at main entrance and Seaforth and Standen Street entrances. Open day held and Frederick William Fish's grave, the first in the cemetery, located and restored.	К
1990s	Fifth and last columbarium built alongside Rosehaugh Avenue crematorium chapel.	K
1994	Permission given for ash disposal and bronze plaque mounting in Rose Garden.	K
2001	Certification to ISO 9001 Quality Management System for the cemeteries and crematorium.	K&M
2003	SS Penguin walk opened	K
December 2003	Cemetery Management Plan, Karori and Mākara Cemeteries	K & M
2008	Natural burials offered at Mākara Cemetery	М
2009	Tawa Historical Society publishes a booklet about Tawa Cemetery and works with the Council to have an onsite information board installed.	Т
2011	Ngā lwi o Te Motu Urupā area opened at Mākara	М
2020	Friends of Karori Cemetery established and a Memorandum of Understanding agreed with Council.	

Brief history of Tawa Cemetery

Tawa Cemetery was established in 1861 when Edward Gibbon Wakefield gifted a quarter acre block of land to the Anglican Bishop of Wellington "for religious, educational and charitable purposes". Church.

A small wooden church, St Peter's, was built on the site in 1866. The church became a focus in the small rural community of Tawa Flat. It was used for weddings and funerals and the first burials in the churchyard took place in 1867. The population at Tawa Flat declined in the early 1900s while the village at Porirua developed at pace. The Anglican Diocese decided to move the St Peter's Church building. It was moved to Porirua in 1902 and renamed St Anne's. The churchyard remained and burials continued up to 1952. The cemetery was vested in the Tawa Borough Council in 1977 and closed in 1978. The cemetery now occupies 0.1 hectares, contains about 50 interments. It was made a, historic reserve in 2013 under the Reserves Act 1977.

The Tawa Historical Society has devoted mush time into researching the history of the cemetery, trying to trace burial records and find out about the people buried there. The society published its findings in a booklet, *The Tawa Flat Cemetery 1861-1978*. Their research continues and the society's an advocate for the cemetery's recognition and protection.

Absolutely Positively **Wellington** City Council

Me Heke Ki Pôneke

Brief history of Karori Cemetery

Karori Cemetery was established in 1891. A new cemetery was needed as the first of the city's cemeteries at Bolton Street and Mount Street (Catholic) were overcrowded. The Cemeteries Act 1882 required that an old cemetery could not close without a new site opening. Karori was the most suitable of the sites considered and interments began after a new link road to the then out-lying suburb was completed.

The first burial (Fred Fish) occurred in 1891, though the new cemetery was not regularly used until 1892. The grave was unmarked for 100 years. Burials, cremations and ash interments have continued to the present day, bringing the cemetery close to full capacity.

See the chronology earlier in this appendix for important events over the cemetery's 130 years' history. A more detailed history is contained in the *Karori Conservation Plan, Four Decades of Conservation*, which is available on the Council's website.

130 years of burial and cremations at Karori Cemetery has left an intricate collection of graves, memorials, mausolea, columbaria, buildings, paths and roads, trees, shrubs, gardens, fences, walls and gates spread over much of the 35.5-hectare site. This legacy is a fascinating historical record of notable and ordinary people's lives, historical events and a changing society. In 2003, the cemetery was assessed for inclusion in the Non-Residential Heritage Buildings Inventory of the Wellington City District Plan, which required evidence of significant historic, social, aesthetic and scientific value. The cemetery met all 13 criteria although it is not listed in the inventory. The assessment can be found in the 2003 conservation plan mentioned above.

A number of buildings and structures at the cemetery have been recognised for their heritage value in both the Heritage New Zealand / Rārangi Kōrero List and the heritage schedule of the Wellington City Council's District Plan The Mortuary Chapel is listed as a Category 2 historic place. It was originally built in 1891 as an open shelter for mourners and was later closed in. It has been known variously as 'the Shelter', the Mortuary Chapel and, for a period, as the Jewish Chapel when the Jewish community used and maintained it. The Crematorium and Chapel building is a Category 1 Historic Place. It was designed by noted Wellington architect John Sydney Swan. It was the first of the major-city crematorium facilities in New Zealand and one of the earliest in the Southern hemisphere. Six of the chapel windows are particularly valued. They were replaced between 1914 and 1939 with stained glass designed and made in the An Tur Gloine (Tower of Glass) factory in Dublin. The Lychgate is a Category 2 Historic Place 18. It was built in 1921 as a memorial to World War I soldiers and was intended to be a shelter as well as an entrance to the armed services' section of the cemetery.

Within Karori Cemetery there are many historically significant memorials and gravesites including people involved in Shackleton's expedition, the *SS Penguin* sinking, victims of the 1918 influenza epidemic and victims of the Tangiwai disaster. Four previous prime-ministers and many of Wellington's past mayors are buried within the cemetery. The cemetery is also a valuable record of Wellington's citizens, the people who collectively contributed to the city's history through their everyday lives.

In a brief survey carried out in mid-2020 for this plan, 70% of those who had visited Karori Cemetery reported a positive experience even though there was also concern about the deteriorating state of the graves and difficulty with wayfinding. Respondents noted the sense of a unique experience:

"It feels like you enter into another world"

¹⁶ Heritage New Zealand / Rārangi Kōrero List No. 1362

¹⁷ Heritage New Zealand / Rārangi Kōrero List No. 1399

¹⁸ Heritage New Zealand / Rārangi Kōrero List List No. 1400

Absolutely Positively **Wellington** City Council

Me Heke Ki Pôneke

"You can feel the history." 19







Copyright: NZ Historic Places Trust. Taken By: Vivienne Morrell. Date: 12/11/2011.

Buildings and structures at Karori Cemetery currently recognised on the Heritage New Zealand / Rārangi Kōrero List

Brief history of Mākara cemetery

In 1940 the Board of Health, under the Health Act 1920, required the provision of a cemetery for Wellington due to the diminishing number of plots available at Karori Cemetery for pre-purchase. The Cemeteries Act 1908 prohibited the establishment of a cemetery within any Borough or Town District. The Council of the time selected Mākara as the new site. The selection was finalised in 1946 and the land was purchased under the Public Works Act in two blocks, in 1951 and 1955. The first burial occurred in 1965. At the time 1,000 unpurchased plots still remained at Karori Cemetery.

After the Cemetery opened there was concern that Mākara's perceived inaccessibility was a factor in the demand for cremation at Karori Cemetery. When commenting on the state of the Makara Road, the *Evening Post* (4 February 1965) stated, "A likely result is an increase in the number of cremations". Already, 75 percent of all people who could possibly be cremated (some faiths do not believe in cremation), were being cremated at this time.

Mākara Cemetery was developed as a lawn cemetery from the start. Headstones or plaques would mark the head of the graves and the remaining part of each grave would be maintained in communal lawn. It was a very different aesthetic from the traditional full-length concrete or enclosed graves typical of Wellington's older cemeteries. The Council had already established a lawn cemetery area in a corner of Karori Cemetery in 1951, apparently modelled on the Arlington Cemetery in the United States ²⁰. The style of cemetery had originated in 1855, in the design of the Springvale Cemetery in Cincinnati.²¹ What became known as the landscape-lawn cemetery movement was driven by a conscious desire for a less cluttered cemetery landscape, which would also address the inevitable maintenance problems associated with inconsistent construction and maintenance standards of family-owned plots. Another feature of this style, which was adopted at Mākara, was to highly control and standardise the design of monuments. The relative uniformity of headstones and plaques at the cemetery is a notable feature.

¹⁹ Comments from Wellington City Council Let's Talk Survey conducted in July/August 2020 for the Cemeteries Management Plan review

²⁰ Karori Cemetery Conservation Plan 2003,

²¹ http://www.springgrove.org/history.aspx The original model of this type of design, at the Bellefontaine Cemetery. Ironically the lawn cemetery concept originated in 1855 at Spring Grove so was not new when adopted at Makara

Absolutely Positively Wellington City Council
Me Heke Ki Pöneke

By 2003, when the last management plan was written, the cemetery was well established and estimated at one third full, with 79,300 interments. The overall layout, roading and vegetation pattern seen today was largely in place. Yet the cemetery was perceived somewhat negatively. The management plan stated that," the land is considered to be bleak and windswept and not a pleasant setting for interments" and that "the Makara road still presents an obstacle to use of this cemetery."

The 2003 plan noted that beautification would need to be an ongoing activity. It proposed development that would maintain the cemetery's "formal and manicured nature" with the exception of the bush areas which would provide a natural bush contrast to the lawn areas. A landscape concept plan proposed planting 'fingers of native revegetation" to create a series of more sheltered "rooms", sculptures at focal points and walking tracks. The creation of a "Heart" would be created with a range of facilities including a new office and car parking, a formal and plaque garden, public toilets, a pergola and more sculptures. The concepts were only partly implemented as aspects were later found to be impractical.

However, other developments did occur. In 2008, after a long period of negotiation with the Natural Burials organisation, an area was set aside for natural burials – the first in New Zealand.In the last decade, new solar-powered public toilets were built, the Greek Orthodox community built a chapel in and in 2017, the Ngā lwi o Te Motu Urupā was opened for Māori burials.

In a brief survey carried out in mid-2020 for this plan, 58% of those who had visited Mākara Cemetery reported a positive experience even though some felt it was still windswept and needed more trees. A respondent noted the following:

"Peaceful, beautiful surroundings, interesting cultural diversity"

²² Comment from Wellington City Council Let's Talk Survey conducted in July/August 2020 for the Cemeteries Management Plan review

Absolutely Positively Wellington City Council

Me Heke Ki Põneke

Appendix IV. Maintenance and repair philosophy for graves and monuments

The new maintenance and repair guidelines for graves and monuments will be based on the overriding principle of doing the minimum required. This is the best guarantee of retaining the authenticity of each grave. In the words of the Historic Cemeteries Conservation Trust of New Zealand, "Do as much as necessary, and as little as possible".

The new guidelines will draw on the following approach that has been taken at Bolton Street Cemetery to date²³ but that approach will be reviewed and updated as required. For example, more guidance on conserving timber gravesite structures is needed.

Philosophy

In increasing levels of intervention, conservation work may involve:

- doing nothing
- cleaning, weeding, general maintenance etc
- stabilising
- repairing
- restoring >
- reconstructing.

Generally, while most graves will require, at one time or another, cleaning and general maintenance, work of a higher level of intervention should be carefully rationed.

Doing nothing. This is appropriate for graves in a stable but weathered condition and in some cases for graves that have decayed to such an extent that repair is no longer feasible. This fits the ethos of a closed cemetery, where graves will slowly weather and age. The patina of age, weathered surfaces and the evidence of slow change over time are aesthetic qualities that contribute significantly to the importance of the cemetery. This should remain an option given the financial constraints of cleaning and maintaining graves as identified in the next option.

Cleaning, weeding, general maintenance. If graves are to have a long life, some basic and regular maintenance is essential. A well-maintained grave will survive the detrimental effects of weathering and time better than one that is not maintained. Maintenance should be carried out on a planned basis. Methods should be as benign as possible, should minimise any change to heritage fabric, and in particular should aim to preserve the patina of age.

Stabilising. Graves should be stabilised where they are at risk of collapse. Such work involves preventing things from getting worse by propping, building a new foundation or tying elements together.

Repairing. Repair involves putting things back as they were; not to as new condition, but to a secure, tidy state where all elements are in good condition and stable for their age. Where it is decided that repair should be carried out, several principles apply.

- Repair rather than replace. >
- Repair in compatible materials.
- Use traditional techniques as guidelines.
- Ensure new work is identifiable and can be reversed.

23	lbid.

Absolutely Positively Wellington City Council
Me Heke Ki Pöneke

> Identify cause of failure.

Restoring. Restoration of lost features should be carried out only if there is clear evidence of the original form and detail. Restoration would be carried out only in special circumstances such as in the case of the grave of an important person, or a grave that has (or had before being damaged) particular aesthetic significance.

Reconstructing. Reconstruction implies the more or less complete rebuilding of a grave, utilising some extant parts but incorporating a significant amount of new material. As for restoration, it should only be attempted if there is clear evidence of the original form and detail, and only in very special circumstances, where for example, a grave of historic or aesthetic value was badly damaged by a falling tree, landslide or vandalism.

Absolutely Positively **Wellington** City Council

Me Heke Ki Pôneke

Appendix V. Categories of graves at Karori Cemetery

- Standard Graves: A remarkable feature of Karori Cemetery is the consistent form of the standard grave over time: that is, a plain rectangular masonry structure finished with a fine-grained plaster. For instance, graves dating from the 1890s and graves of the 1930s are remarkably similar. In contrast, the headstones vary enormously in shape, detailing and, in some cases, materials. Overall, the style of graves demonstrates the passage of time, taste and funerary fashion. Late Victorian and Edwardian structures were more elaborate. In latter times the trend was towards the more austere and unadorned.
- **Vaults:** There are 24 of these distinctive structures in the cemetery, built as small, often ornate plastered concrete buildings to contain coffins or ashes.
- **Services Graves:** The Services Cemetery is quite distinct in character from the rest of the cemetery. Identical headstones are arranged in concentric circles (World War I) or in serried rows (World War II) on concrete beams in a lawn setting.
- **Columbaria:** There are five columbaria i.e. walls with niches containing ashes. They are located variously in the Services Cemetery, on the main drive and near the crematorium and chapel.
- Lawn Cemetery Graves: This area is located in the north-west corner of the cemetery. Within the lawn, parallel concrete beams are laid, with regularly placed bronze plaques, set flush with the concrete. It was opened in 1951 and has a very different character to the rest of cemetery.
- **Special Graves:** These don't fit the other categories and are individually distinctive. Examples include the memorial grave of Prime Minister Peter Fraser, and the special memorial that marks the mass grave of those who perished in the Tangiwai rail disaster in 1953.
- Unmarked and Pauper's Graves: A large number of graves have never been marked. These
 include those of children buried between plots or of paupers. Some of these can be located and
 those buried identified from cemetery records. Some other graves are so badly decayed that only
 fragments remain.
- **Wooden features:** some wooden grave markers and other wooden features, such as gravesite fences, have been recently found.
- **Memorial garden ash plots:** Ash plots in the Seaforth Memorial Garden and the Rose Garden on the main drive are placed in gardens maintained by cemetery staff and identified with plaques.
- Memorials. Although not graves, there are two memorials that deserve mention. The
 Servicemen's Arch in the Services Cemetery (Arch is owned by MCH) commemorates those
 soldiers from the Wellington province who died in both World Wars. Another memorial in the far
 north of the cemetery commemorates stillborn children.

Absolutely Positively Wellington City Council

Me Heke Ki Pôneke

Council offices
Wellington City Council
113 The Terrace, Wellington
Po Box 2199,
Wellington 6140,
New Zealand

Phone: 04 499 4444

Website: wellington.govt.nz

Email: info@woc.govt.nz

ISBN: 978-0-947520-15-8

Published by Wellington City Council, 113 The Torrace, Wellington, New Zealand.

@Wellington City Council (2020). Except as authorised by the Copyright Act 1994, neither the whole or a part of this work may be reproduced without written permission of Wellington City Council which asserts the right to identified as the author of this work.

Absolutely Positively Wellington City Council

Me Heke Ki Pöneke



Absolutely Positively Wellington City Council Me Heke Ki Pôneke

Cemeteries Management Plan Review

Communications & Engagement Plan 2020-2021

Project overview

We're reviewing our strategic and management planfor Måkara, Karori and Tawa cemeteries to ensure

management, possibly as an historic reserve, also needs investigation.

Engagement objectives

- Ensure we hear the views of key internal and external stakeholders, and a representative policy decisions.
- Discover what issues are important to people, including underlying factors which the Council may not be aware of.
- Keep stakeholders well informed about plans, timeframes and opportunities to participate.









What we'll do

Engagement will be carried out in two stages:

- · Stage one: A four-week period of informal engagement with stakeholders and the wider community. This will act as a 'temperature check' to understand key issues and the level of public interest. Findings will inform the development of a draft plan.
- · Stage two: A five-week period of formal consultation, inviting feedback on the draft

Who we'll talk to

Internal stakeholders:

- WCC staff working in cemeteries, heritage, urban ecology, tree management, botanic gardens, assets management and other teams as relevant - information and advice.
- Council Advisory Groups: Pacific Advisory Group, Youth Council, Accessibility Advisory Group, Environmental Reference
- Council Community Boards: Ohariu/ Mākara Community Board, Tawa Community Board.

Key external stakeholders:

When

we'll do it

Mana whenua iwi entities, residents' and progressive associations, funeral directors, monumental masons, Natural Burials, religious and cultural groups, Friends of Karori Cemetery, armed services, neighbours, Heritage NZ.

Stage one: Informal engagement Development of draft plan

Aug to Oct 2020

Links to the web page will be publicised

Other external stakeholders

Cemetery visitors, historical societies, including Karori Historical Society, Friends of Bolton Street Cemetery, NZ Society of Genealogists - Wellington, Wellington Walkers, Wellington Mountain Bike Club. Mākara Viliage community, Mākara School, general public.

What we'll say

Stage one: Informal engagement

- We're reviewing our strategic and management plan for Mäkara, Karori and Tawa cemeteries.
- Before we get started, we'd like to get a feel for what issues are important to you.
- Your feedback will help us to prepare a draft plan, which will go out for formal consultation later this year.

Stage two: Formal consultation

- · Submissions are invited on the draft strategic and management plan for Mākara, Karori and Tawa cemeteries.
- The draft plan has been developed using feedback from key stakeholders and the wider community.
- Feedback is open until late December 2020. Submissions will then be considered. and the plan will be finalised in May 2021.

How we'll say it

Various communication methods will be used. A project page will be set up on the Wellington City Council's 'Let's Talk' website with overview information, questions and opportunities for

via the Council's social media channels and eNewsletters, as well as posters at Council facilities and at Karori and Mākara Cemeteries. Talks, meetings, focus groups and open days will also be used, as appropriate.

Risks and mitigation

Wider community not aware of the engagement, missing their opportunity to Use multiple communications channels, engagement period long enough to enable

all stakeholders to participate.

Certain stakeholder groups feel their needs are not being adequately met. Engage with key groups early on to hear their needs and preferences, and keep them informed.

What success will look like

- Constructive and meaningful feedback is received from all stakeholders identified in the stakeholder mapping process.
- More than 100 feedback responses received during stage one, and over 200 submissions recieved during stage two.
- Positive anecdotal feedback from face to face engagement.
- High levels of traffic to Let's Talk web page.
- High levels of social media engagement and positive comments.
- Final plan is drafted to reflect community feedback

Feb to Mar 2021 May 2021 Nov to Dec 2020 Final plan approved Stage two: Formal consultation Oral hearings and finalisation

Absolutely Positively Wellington City Council
Me Heke Ki Pōneke

4. Public Excluded

Recommendation

That the Strategy and Policy Committee:

 Pursuant to the provisions of the Local Government Official Information and Meetings Act 1987, exclude the public from the following part of the proceedings of this meeting namely:

General subject of the matter to be considered

Reasons for passing this resolution in relation to each matter

Ground(s) under section 48(1) for the passing of this resolution

4.1 Proposed Land Acquisition

7(2)(b)(ii)

The withholding of the information is necessary to protect information where the making available of the information would be likely unreasonably to prejudice the commercial position of the person who supplied or who is the subject of the information.

of the information.

7(2)(h)

The withholding of the information is necessary to enable the local authority to carry out, without prejudice or disadvantage, commercial activities.

s48(1)(a)

That the public conduct of this item would be likely to result in the disclosure of information for which good reason for withholding would exist under Section 7.